Colchester Archaeological Trust



CAT Report 1998 issued November 2023

Archaeological evaluation on land between Back Lane and Old Church Road, East Hanningfield, Chelmsford, Essex, CM3 8BL:
October 2023



CAT project ref.: 2023/08I ECC code: EHBL23

Archaeological evaluation on land between Back Lane and Old Church Road, East Hanningfield, Chelmsford, Essex, CM3 8BL: October 2023

NGR: TL 76790 00829

Planning ref.: 17/01646/OUT

CAT project ref.: 2023/08I CAT Report 1998

ECC code: EHBL23
OASIS id: colchest3-519019

report prepared by Megan Beale with contributions from Dr Matthew Loughton

fieldwork by Ben Holloway with Megan Beale, Chloé Hill and Charlie Hodges

commissioned by CCC Property Ltd

Prepared by:	Megan Beale	Senior Site Assistant
Reviewed by:	Laura Pooley	Post Excavation Manager
Reviewed and approved by:	Howard Brooks	Interim Director of Archaeology
Issued:	24/11/2023	

Colchester Archaeological Trust

Roman Circus House, Roman Circus Walk, Colchester, Essex CO2 7GZ

tel.: 01206 501785 email: services@catuk.org web: https://catuk.org

Contents

1	Summary	1
2	Introduction	1
3	Geological and archaeological background	1
4	Aims	2
5	Results	2
6	Finds	9
7	Conclusion	10
8	Acknowledgements	11
9	References	11
10	Abbreviations and glossary	12
11	Contents of the archive	12
12	Archive deposition	13
Apı	pendix 1 Context list	14
	pendix 2 Pottery list	15
Ap	pendix 3 CBM list	16
Fig	ures	after p16

OASIS summary sheet

List of photographs, tables, maps and figures

Cover: General view of site, looking south.

Photograph 11 Photograph 11	T1, view west. T2, view south. F1 in plan. T3, view north-east. F8 section, view south-west. T4, view west. F2, view east. T5, view north. T6, view east. T3 section, view north-east. Oblique shot of relationship slot between F3 and F4, view west. F5 in plan. F6 section, view west.	2 3 3 4 4 5 5 6 6 7 7 8 8
Table 1 Table 2 Table 3 Table 4 Table 5 Table 6	Summary of the pottery and CBM. Quantities of pottery and CBM from specific contexts. Medieval and post-medieval pottery fabrics recorded. Summary of the medieval/post-medieval pottery by fabric group. Quantities of medieval/post-medieval pottery from specific contexts. Approximate dates for the individual features and layers.	9 9 9 10 10
Мар 1	Section of Chapman and André's 1777 Map of Essex, showing tapproximate centre of the development site in red. Huntingdon's Farmhouse is the blue dot, Rails Farmhouse is the yellow dot. All Saints Church is the green dot. North is up.	
Figure 1 Figure 2 Figure 3 Figure 4 Figure 5	Site location and trench layout in relation to proposed development (dashed blue lines). Evaluation results. Trench results. Trench results. Feature and representation sections.	

1 Summary

A six-trench evaluation was carried out on land between Back Lane and Old Church Road in East Hanningfield, ahead of the construction of 26 new dwellings. There are several Grade II listed buildings close to the development site, with evidence of activity dating back to the prehistoric period nearby. Several features dating to the medieval/post-medieval periods were recorded, with residual pottery from the Late Iron Age-early Roman period found as well. A couple of the features may have been post-medieval field boundaries.

2 Introduction (Fig 1)

This report presents the results of an archaeological evaluation undertaken by the Colchester Archaeological Trust (CAT) on land between Back Lane and Old Church Road, East Hanningfield, Chelmsford on the 23rd and 24th October 2023. The work was commissioned by CCC Property Ltd and took place during groundworks for the construction of 26 new dwellings with associated garages and landscaping.

In response to consultation with Essex County Council Planning Services (ECCPS), the Essex County Council Historic Environment Advisor Mark Baister advised that in order to establish the archaeological implications of this application, the applicant should be required to commission a scheme of archaeological investigation in accordance with the *National Planning Policy Framework* (MHCLG 2023).

All archaeological work was carried out in accordance with a *Brief for Archaeological Evaluation* and *Excavation*, detailing the required archaeological work, written by Mark Baister (ECCPS 2023), and a written scheme of investigation (WSI) prepared by CAT in response to the brief and agreed with ECCPS (CAT 2023).

In addition to the brief and WSI, all fieldwork and reporting was done in accordance with *Management of Research Projects in the Historic Environment (MoRPHE)* (Historic England 2016), and with *Standards for field archaeology in the East of England* (EAA **14** and **24**). This report mirrors standards and practices contained in the Institute for Archaeologists' *Standard and guidance for field archaeological evaluation* (CIfA 2020a) and *Standard and guidance for the collection, documentation, conservation and research of archaeological materials* (CIfA 2020b).

3 Geological and archaeological background (Fig 2)

The following archaeological background includes extracts of the ECC Brief (ECC 2023) and Essex Historic Environment Records (EHER) held at Essex County Council, County Hall, Chelmsford, Essex (accessed via http://www.heritagegateway.org.uk).

The Geology of Britain viewer (1:50,000 scale¹) shows the bedrock geology of the site is Claygate Member (clay, silt and sand).

The proposed site is located in East Hanningfield, in which "*multi-period archaeological deposits* are recorded from the zone" (Bennett 2006, 112). Although no archaeological work has been undertaken at the site, immediately to the west lies Huntingdon's Farm, which includes a Grade II 16th-century timber-framed farmhouse (EHER 30996, no. 1237308).

Further west are cropmarks highlighted by aerial photography, that could evidence a prehistoric or Roman enclosure (EHER 47752; ECCPS 2023, 4). Additionally, there is the site of a previous airfield, used during 1916 as a night landing ground (EHER 19349).

To the north-west of the site lies the Grade II listed Claydons Manor, which is a 16th-/17th-century timber-framed house (EHER 30360) with adjacent moat (EHER 5657).

¹ British Geological Survey – https://geologyviewer.bgs.ac.uk/?

Approximately 500m to the north-east is the historic town of East Hanningfield, which includes a series of listed buildings such as The Windmill Inn (no. 1338420), and the Old Forge (no. 1170525), as well as the 19th-century East Hanningfield Steam Mill (EHER 40763). These features centre around The Tye road.

4 Aims

Archaeological evaluation was undertaken to excavate and record any archaeological deposits which were exposed by the groundworks.

5 Results (Figs 2-3)

A total of six trenches were machine-excavated under the supervision of a CAT archaeologist. All trenches were 30m long and 1.8m wide.

Three horizons were noted throughout:

- grassy topsoil (L1, c 0.25m thick) covered the entire site;
- under which was a makeup layer (L2, c 0.42m thick), and this covered,
- clayey natural (L3, from c 0.65m bcgl (below current ground level)).

Trench 1

Trench 1 was orientated east-west and excavated to a depth of 0.42-0.44m. The corner of a geotechnical test-pit was seen mid-trench.



Photograph 1 T1, view west.

Natural (L3) was noted from c 0.42m bcgl. No archaeological features were encountered.

Trench 2Trench 2 was orientated north-south and excavated to a depth of 0.33-0.44m.



Photograph 2 T2, view south.

Natural (L3) was encountered from 0.32m bcgl. A shallow, sub-rounded pit (F1) was noted midtrench. It was at least 0.9m wide, 1m long, and 0.1m deep. Late Iron Age and medieval pottery was recovered from this feature.



Photograph 3 F1 in plan.

Trench 3Trench 3 was orientated north-west/south-east and excavated to a depth of 0.34-0.44m.



Photograph 4 T3, view north-east.

Natural occurred from 0.32m bcgl. A partial geotechnical test-pit was noted near the south-western end of the trench. At the same end of the trench, a shallow, sub-oval tree-throw (F8) was excavated. F8 was at least 1.2m long, 1.5m wide, and a maximum of 0.1m deep. A small quantity of medieval pottery was recovered from this feature.




Photograph 5 F8 section, view south-west.

Trench 4Trench 4 was orientated east-west and excavated to a depth of *c* 0.43m.



Photograph 6 T4, view west.

Natural (L3) occurred from 0.41m bcgl. A small post-hole (F2) was encountered at the west end of the trench. It was approximately 0.36 x 0.42m, and 0.16m deep. No finds were recovered.



Photograph 7 F2 section, view east.

Trench 5Trench 5 was orientated north-south and excavated to a depth of 0.40m.



Photograph 8 T5, view north.

Natural was encountered from 0.4m bcgl. No archaeological features were noted in this trench.

Trench 6Trench 6 was orientated north-east/south-west and excavated to a depth of 0.40-0.43m.



Photograph 9 T6, view east.

Natural (L3) was encountered from c 0.31m bcgl. Four features were excavated in this trench. F3 is a north-east/south-west orientated ditch feature, with a terminus at the south-western end. It was at least 9m long, 0.66m wide, and 0.13m deep. Post-medieval pottery was recovered from the excavated terminus.



Photograph 10 F3 section, view north-east.

Cutting F3 is a north-south orientated ditch, F4. This feature was at least 2.7m long, 0.33m wide, and 0.08m deep. Medieval pottery was recovered from F4. It cut F3 on its western edge.



Photograph 11 Oblique shot of relationship slot between F3 and F4, view west.

Around the middle of the trench is an undated sub-oval tree-throw, F5. Only half of it was seen, the other half extending beyond the limit of excavation (LOE). F5 is at least 1.3m long, 0.5m wide, and 0.10m deep.



Photograph 11 F5 in plan.

Seen at the south-west end of the trench, a north-east/south-west orientated ditch, F6 was encountered, with a terminus at the north-eastern end. It was at least 6.6m long, 0.6m wide, and 0.17m deep. No finds were recovered.



Photograph 12 F6 section, view west.

6 Finds

6.1 Pottery and ceramic building material (Appendices 2 and 3)

by Dr Matthew Loughton

The evaluation uncovered a small assemblage of pottery and ceramic building material (henceforth CBM) totalling 60 sherds with a weight of 537g (Table 1). The mean sherd weight is low at 9g. This material was recovered from five features and one layer, although a large proportion of the assemblage came from ditch F6 (Table 2).

Ceramic material	No.	Weight (g)	MSW (g)	EVE
Pottery	55	506	9	0.10
СВМ	5	31	6	-
AII	60	537	9	0.10

Table 1 Summary of the pottery and CBM.

Context	Description	No.	Weight (g)	MSW (g)
F1	Pit	3	17	6
F3	Ditch	10	60	6
F4	Ditch	4	27	7
F6	Ditch	36	365	10
F8	Tree-throw	3	59	20
L2	Subsoil	4	9	2
	Tota	<i>I</i> 60	537	9

Table 2 Quantities of pottery and CBM from specific contexts.

Late Iron Age and Roman pottery

Pit F1 produced one sherd (8g) of Late Iron Age grog-tempered pottery (fabric GTW). There was also a small quantity of Roman pottery which was recorded according to the fabric groups outlined in *CAR* **10** (Symonds & Wade 1999). Ditch F6 produced one sherd (9g) of fine oxidised ware (fabric DZ) and a Cam 243-244/246 bowl (EVE:0.07, 4g), dating to AD 43-140, in fabric DJ (oxidised and related wares). Finally, two sherds (2g) of fine oxidised wares (fabric DZ) came from makeup L2.

Medieval and post-medieval pottery

The medieval and post-medieval pottery was recorded according to the fabric groups from *CAR* **7** (Cotter 2000) while the number of vessels was determined by rim EVE (estimated vessel equivalent) (Table 3). There was a small-sized assemblage of pottery at 50 sherds with a weight of 483g and an EVE of 0.03 (Table 4). The MSW is 10g. This material was recovered from five features and one layer although a sizeable proportion came from ditch F6 (Table 5).

The majority of the pottery dates to the medieval period and includes sherds of medieval sandy greywares (fabric F20) and Colchester-type ware (fabric F21) (Table 4), although the only diagnostic element was a cooking pot (EVE:0.03) with a blocked neckless rim (H2) in fabric F20 and dating to *c* 1250/1275-1375/1400, which came from ditch F6. There was a small quantity of post-medieval pottery (fabrics 40, 45E) from the ditches F3 and F6, and makeup L2.

Fabric code	Fabric description	Fabric date range guide
F13	Early Medieval sandy wares	11th-early 13th century
F20	Medieval sandy greywares	c 1150-1375/1400
F21	Colchester-type ware	c 1200-1550
F40	Post-medieval red earthenwares	c 1500-19th/20th century
F45E	Frechen stonewares	16th-17th century

 Table 3
 Medieval and post-medieval pottery fabrics recorded.

Fabric group	Fabric description	No.	Weight (g)	MSW (g)	EVE
F13	Early Medieval sandy wares	1	4	4	0.00
F20	Medieval sandy greywares	24	282	12	0.03
F21	Colchester-type ware	17	107	6	0.00
F40	Post-medieval red earthenwares	7	77	11	0.00
F45E	Frechen stonewares	1	13	13	0.00
	Total	50	483	10	0.03

Table 4 Summary of the medieval/post-medieval pottery by fabric group.

Context	Description	No.	Weight (g)	MSW (g)	EVE
F1	Pit	2	9	5	0.00
F3	Ditch	10	60	6	0.00
F4	Ditch	3	15	5	0.00
F6	Ditch	30	333	11	0.03
F8	Tree-throw	3	59	20	0.00
L2	Subsoil	2	7	4	0.00
	Total	50	483	10	0.03

Table 5 Quantities of medieval/post-medieval pottery from specific contexts.

Ceramic building material (CBM)

There was a very small quantity of CBM at five fragments with a weight of 31g. Most of the CBM came from ditch F6 which produced two small brick fragments (7g), one sherd of medieval/post-medieval peg-tile (8g) and one sherd of baked clay (4g). Finally, one fragment of daub (12g) came from ditch F4.

Conclusion

Table 3 summarises the dating evidence for the features which contained dateable pottery and CBM. The features and layer date to the medieval and post-medieval periods.

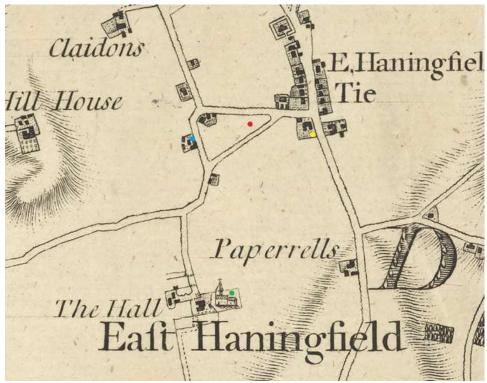
Context	Description	Late Iron Age-Roman pottery	Post-Roman pottery	СВМ	Date approx.
F1	Pit	GTW	F20	-	Medieval
F3	Ditch	-	F21, F40, F45E	-	Post-Medieval
F4	Ditch	-	F21	-	Medieval
F6	Ditch	DZ, DJ (CAM 243-244/246)	F20 (cooking pot H3), F21, F40	BR, PT	Post-Medieval
F8	Tree-throw	-	F13, F20	-	Medieval
L2	Makeup	DZ	F20, F40	-	Post-Medieval

Table 6 Approximate dates for the individual features and layers.

7 Conclusion (Figs 4-5)

Trial-trenching at the land between Back Lane and Old Church Road, East Hanningfield revealed several features, all dating to the medieval and post-medieval periods.

Ditches F3 and F6 are the same form, orientation, date and approximate size. They are both parallel to the current road (Old Church Road) so may be a former boundary, with an entrance in the gap. Although the pottery recovered from F4 implies it is earlier than F3, F4 clearly cuts into F3, so may be contemporary, or later than, F3. F4 may be another field boundary.



Map 1 Section of Chapman and André's 1777 *Map of Essex*, showing the approximate centre of the development site in red. Huntingdon's Farmhouse is the blue dot, Rails Farmhouse is the yellow dot. All Saints Church is the green dot. North is up.

Nearby Huntindgon's Farmhouse (no. 1237308) and Rails Farmhouse (no. 1122179) both date to the late 16th century, so it is very likely activity from the same period would occur between the two. Pottery found from several features agrees with this.

Residual pottery recovered from a few contexts implies activity in the area from as early as the Late Iron Age to Roman period, which corresponds with significant activity found at nearby Rettendon and A130 works (Bennett 2006, 27). Pottery dated to the medieval period is not surprising as East Hanningfield appears in the AD1086 Domesday Book, with the now demolished All Saints Church (no. 1408737) originating from the 7th, then 13th centuries.

8 Acknowledgements

CAT thanks CCC Property Ltd for commissioning and funding the work. The project was managed by C Lister and A Wightman and carried out by B Holloway, M Beale, C Hill and C Hodges. Figures were prepared by B Holloway, E Holloway and M Beale. The project was monitored for ECCPS by Mark Baister.

9 References

Note: all CAT reports, except for DBAs, are available online in PDF format at http://cat.essex.ac.uk

Bennett, A	2006	Chelmsford Borough Historic Environment Characterisation
		Project. Essex County Council
CAT	2023	Written Scheme of Investigation (WSI) for field archaeological evaluation
		by trial-trenching at Land Between Back Lane and Old Church Road, East
		Hanningfield, Chelmsford, Essex, CM3 8BL by V Sands
ClfA	2020a	Standard and Guidance for an archaeological evaluation. First published
		2014, revised 2020
ClfA	2020b	Standard and guidance for the collection, documentation, conservation
		and research of archaeological materials. First published 2014, revised
		2020.

Cotter, J P	2000	Colchester Archaeological Report 7: Post-Roman pottery from excavations in Colchester, 1971-85. Colchester Archaeological Trust Ltd
ECCPS	2022	Brief for Archaeological Evaluation and Excavation at land between Back
ECCF3	2022	Lane and Old Church Road, East Hanningfield by M Baister
Gurney, D	2003	Standards for field archaeology in the East of England. East Anglian
Guiney, D	2003	Archaeology Occasional Papers 14 (EAA 14)
Historia Francos	2046	
Historic England	2016	Management of Research Projects in the Historic Environment (MoRPHE)
Medlycott, M	2011	Research and archaeology revisited: A revised framework for the East of
,		England. East Anglian Archaeology Occasional Papers 24 (EAA 24)
MHCLG	2023	National Planning Policy Framework. Ministry of Housing, Communities
		and Local Government.
Symonds, R and	1999	Colchester Archaeological Report 10: Roman pottery from excavations in
Wade, S (eds.)		Colchester, 1971-86. Colchester Archaeological Trust Ltd.

10 Abbreviations and glossary

CAT Colchester Archaeological Trust
CBM ceramic building material, ie brick/tile
ClfA Chartered Institute for Archaeologists

context specific location of finds on an archaeological site ECCHEA Essex County Council Historic Environment Advisor

ECCPS Essex County Council Planning Services
EHER Essex Historic Environment Record

feature (F) an identifiable thing like a pit, a wall, a drain: can contain 'contexts'

Iron Age (Late) Late Iron Age (LIA), period from c 100 – 50 BC to Roman invasion of AD 43

layer (L) distinct or distinguishable deposit (layer) of material

medieval period from AD 1066 to c 1500 modern period from c AD 1800 to the present

natural geological deposit undisturbed by human activity

NGR National Grid Reference

OASIS Online AccesS to the Index of Archaeological InvestigationS,

http://oasis.ac.uk/pages/wiki/Main

post-medieval from c AD 1500 to c 1800

prehistoric pre-Roman

residual something out of its original context, eg a Roman coin in a modern pit

Roman the period from AD 43 to c AD 410

section (abbreviation sx or Sx) vertical slice through feature/s or layer/s

WSI written scheme of investigation

11 Contents of archive

Finds: not retained Digital record CAT Report 1998 ECC brief, CAT WSI Digital photographs Graphics files

Site data (including scans of original plans/sections)

Survey data

12 Archive deposition

The archive is currently held by the Colchester Archaeological Trust at Roman Circus House, Roman Circus Walk, Colchester, Essex CO2 7GZ, but will be permanently deposited with the Archaeology Data Service.

© Colchester Archaeological Trust 2023

Distribution list CCC Property Ltd Mark Baister, Essex County Council Place Services Essex Historic Environment Record

Appendix 1 Context list

Context	Finds no.	Context type	Description	Date
L1	-	Topsoil	friable moist medium/dark grey/brown clayey silt with brick flecks and inclusions of: stone 3%	modern
L2	1	Makeup	friable moist light/medium orange/brown silty clay and inclusions of: stone 3%	post-medieval
L3	-	Natural	firm moist light orange clay and inclusions of: stone 5%	post-glacial
F1	2	Pit	friable moist/wet medium grey/brown sandy silt and inclusions of: stone 4%	medieval
F2	-	Post-hole	firm moist light grey/brown silty clay with charcoal flecks	undated
F3	3	Ditch	friable light orange/brown silty clay	post-medieval
F4	4	Ditch	friable moist medium grey/brown silty clay with charcoal flecks and inclusions of: stone 2%	medieval
F5	-	Tree-throw	firm light orange/brown silty clay	undated
F6	5	Ditch	firm wet light orange/brown silty clay with brick flecks	post-medieval
F7	-	VOID	-	-
F8	6	Tree-throw	friable light grey/brown silty clay and inclusions of: stone 1%	medieval

Appendix 2 Pottery list

Cxt	Feature type	Find no.	NR	GR.	мsw	Discard	Rim	Handle	Base	Wmd	Sooting (ext.)	Sooting location	Charing (int.)	Charing location	Burning	Overifred	Wasters	Kiln second	Org. Residue	Abrasion	Modif.	Mark	Hole	Hole diam.	Disc	Disc diam.	Polishing	Fabric Grp	Туроlоду	Function	EVE	Diam.	Comments	Start Date	End Date
F1	PIT	2	1	8	8																							GTW						-100	43
F1	PIT	2	1	7	7																							F20						1150	1375/1400
F1	PIT	2	1	2	2																							F20						1150	1375/1400
F3	DITCH	3	1	19	19																							F40					GLAZE		1800/1900
F3	DITCH	3	6	16	3																							F21						1200	1550
F3	DITCH	3	2	12	6																							F21					W SLIP & GLAZE	1200	1550
F3	DITCH	3	1	13	13																							F45E					?	1500	1700
F4	DITCH	4	2	13	7																							F21					W SLIP & GLAZE	1200	1550
F4	DITCH	4	1	2	2																							F21						1200	1550
F6	DITCH	5	1	9	9																							DZ						43	225
F6	DITCH	5	1	4	4		1	0	0																			DJ	CAM 243-244/246	BOWL	0.07	180		43	140
F6	DITCH	5	2	21	11						Х																	F21						1200	1550
F6	DITCH	5	1	11	11		1	0	0																			F20	COOKING POT H	COOKING POT	0.03	?	BLOCKED NECKLESS RIM	1250/1275	1375/1400
F6	DITCH	5	4	43	11		0	1	0							х												F21					OF GREY OR CORE	1200	1550
F6	DITCH	5	17	146	9		0	0	1							х		?										F20					GREY (OF F21?), SLIGHTLY WARPED BASE	1150	1375/1400
F6	DITCH	5	1	60	60		0	0	1																			F20					?	1150	1375/1400
F6	DITCH	5		52	10																							F40							1800/1900
F8	TREE THROW	6	1	25	25																							F20						1150	1375/1400
F8	TREE THROW		1	4	4																							F13						1000	
F8	TREE THROW		1	30	30								Х															F20							1375/1400
L2	SUBSOIL	1	2	2	1																							DZ					?	43	225
L2	SUBSOIL	1	1	1	1	х																						F20						1150	1375/1400
L2	SUBSOIL	1	1	6	6	Х																						F40							1800/1900

Appendix 3 CBM list

Cxt	Feature type	Find no.	NR	GR.	MSW	Discard	Typology	FL CORN.	MNI	FL H.	FL W.	FL TH.	Scored	Roller	Die	Circ. Vt.	Rect. Vt.	Bl. vt.	PHSQ	2 Phs	Blind mm	гн агат. тт	BR.	<u>H</u>	Frog. L	Mortar	Burnt	Overfired	Abraded	Modif.	Comments	Date
F04	DITCH	4	1	12	12		Daub		0																		x			?		?
F06	DITCH	5	2	7	4	Х	BR																									MEDIEVAL-POST MEDIEVAL-MODERN
F06	DITCH	5	1	4	4	Х	Baked clay		0																							?
F06	DITCH	5	1	8	8	х	PT		0																							MEDIEVAL-POST MEDIEVAL

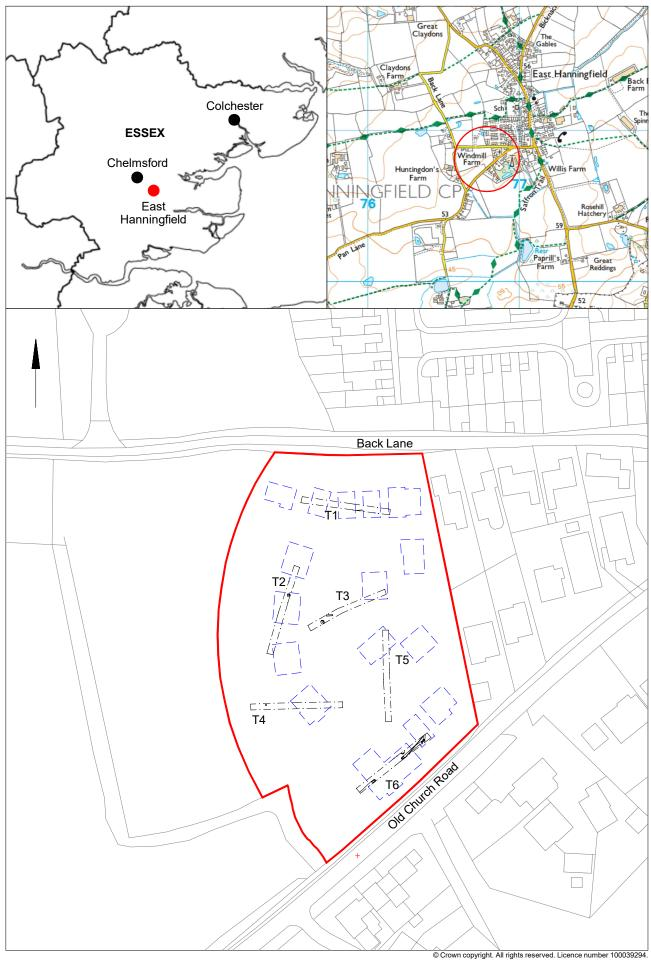


Fig 1 Site location and trench layout in relation to proposed development (dashed blue lines).

0 50 m

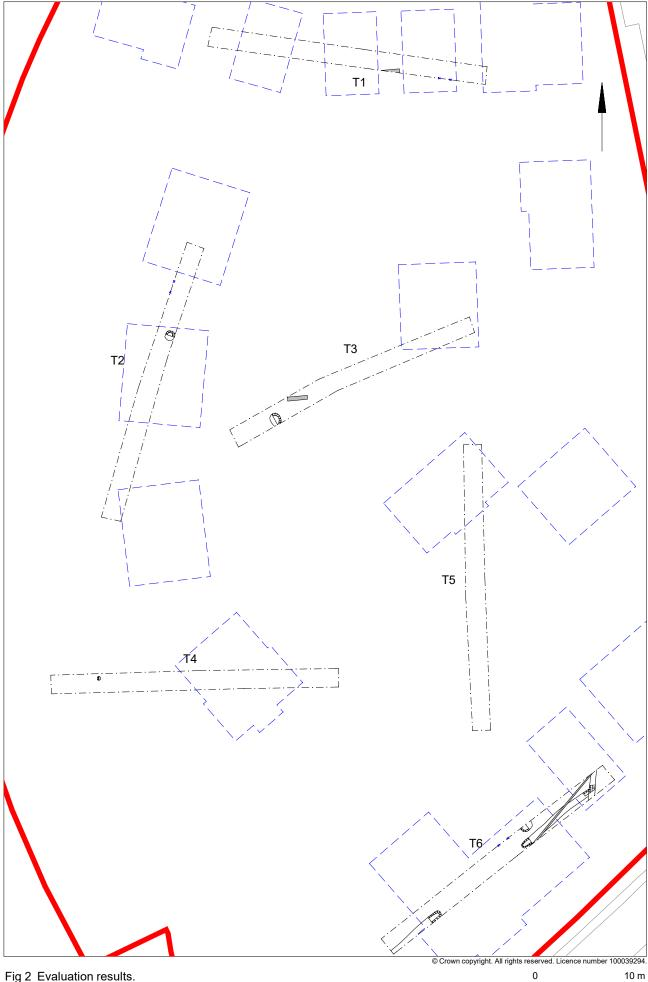


Fig 2 Evaluation results. Geotech pits and land drain in grey.

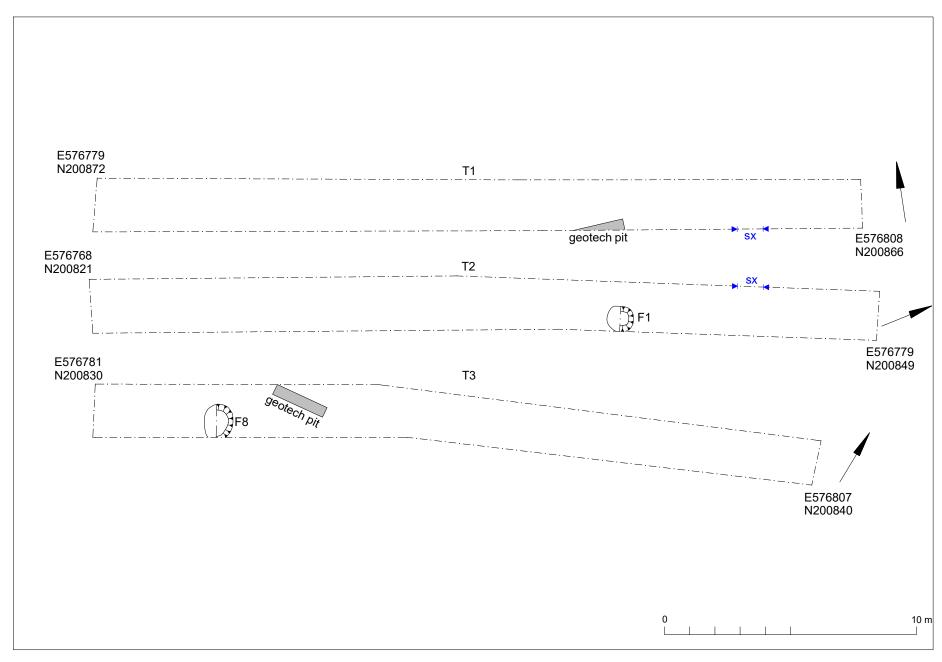


Fig 3 Trench results.

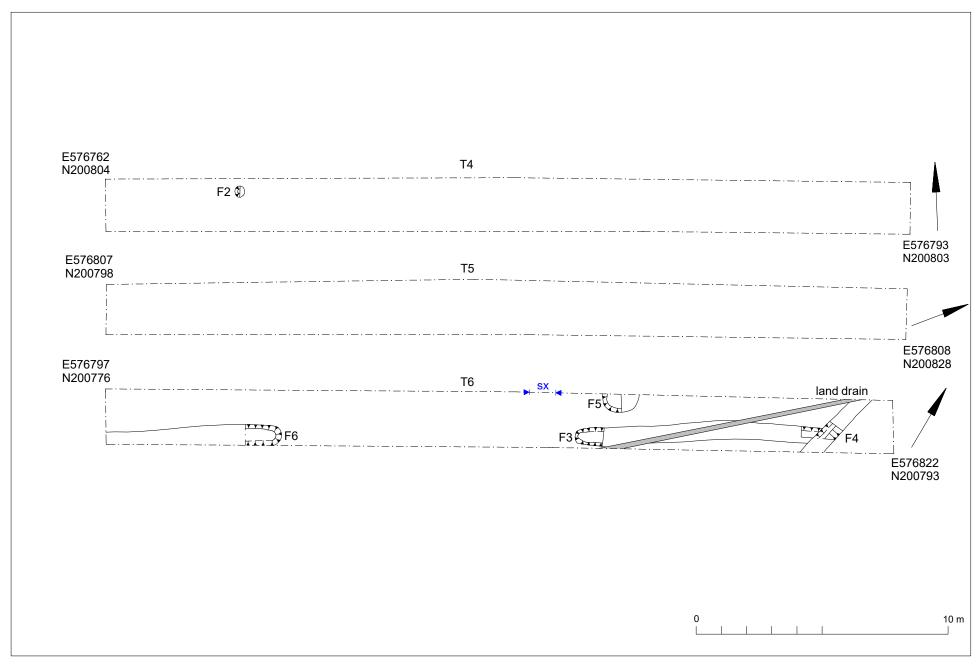


Fig 4 Trench results.

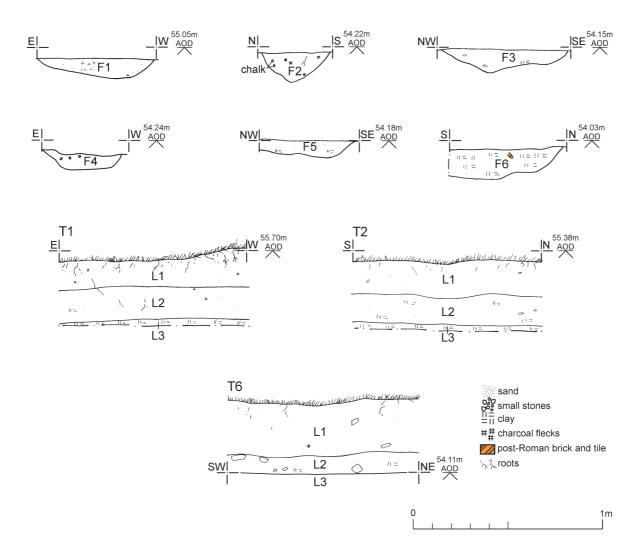


Fig 5 Feature and representative sections.

OASIS Summary for colchest3-519019

Road, East Hanningfield, Chelmsford, Essex, CM3 8BL		
Sitename Land Between Back Lane and Old Church Road, East Hanning Chelmsford, Essex, CM3 8BL Sitecode Project Identifier(s) 2023/08I Activity type Evaluation Planning Id 17/01646/OUT Reason For Investigation Organisation Responsible for work Project Dates 23-Oct-2023 - 24-Oct-2023 Land Between Back Lane and Old Church Road, East Hanning Chelmsford, Essex, CM3 8BL NGR: TL 76790 00829 LL: 51.67839994725697, 0.555655515639909 12 Fig: 576790,200829 Administrative Areas Country/Local Authority: Essex Local Authority District: Chelmsford Parish: East Hanningfield Project Methodology Archaeological monitoring by trial trenching was carried out ahe the construction of 26 new dwellings with associated garages at landscaping. All work was carried out in accordance with the Br WSL Project Results A six-trench evaluation was carried out on land between Back L Old Church Road in East Hanningfield, ahead of the construction new dwellings. There are several Grade II listed buildings close development site, with evidence of activity daing back to the prepriod seure recorded, with residual pottery from the Late Iron periods were recorded, with residual pottery from the Late Iron early Roman period found as well. A couple of the features may been post-medieval field boundaries. Keywords Pit - MEDIEVAL - FISH Thesaurus of Monument Types Ditch - MEDIEVAL - FISH Thesaurus of Monument Types Ditch - POST MEDIEVAL - FISH Thesaurus of Monument Types Ditch - POST MEDIEVAL - FISH Thesaurus of Monument Types Ditch - POST MEDIEVAL - FISH Thesaurus of Monument Types Ditch - POST MEDIEVAL - FISH Thesaurus of Monument Types Post Hole - UNCERTAIN - FISH Thesaurus of Monument Types Ditch - POST MEDIEVAL - FISH Thesaurus of Monument Types Ditch - POST MEDIEVAL - FISH Thesaurus of Monument Types Ditch - POST MEDIEVAL - FISH Thesaurus of Monument Types Ditch - POST MEDIEVAL - FISH Thesaurus of Monument Types Ditch - POST MEDIEVAL - FISH Thesaurus of Monument Types Ditch - POST MEDIEVAL - FISH Thesaurus of Monument Types Ditch - POST MEDIEVAL	OASIS ID (UID)	colchest3-519019
Chelmsford, Essex, CM3 8BL Sitecode Project Identifier(s) Activity type Evaluation Planning Id Reason For Investigation Organisation Organisation Organisation Chelmsford, Essex, CM3 8BL Cocation Colchester Archaeological Trust Colchester Archaeological Trust Colchester Archaeological Trust Location Land Between Back Lane and Old Church Road, East Hanning Chelmsford, Essex, CM3 8BL NGR: TL 76790 00829 LL: 51.67839994725697, 0.555655515639909 12 Fig: 576790,200829 Country: England County/Local Authority: Essex Local Authority District: Chelmsford Parish: East Hanningfield Project Methodology Archaeological monitoring by trial trenching was carried out ahe the construction of 26 new dwellings with associated garages at landscaping. All work was carried out in accordance with the Br WSI. Project Results A six-trench evaluation was carried out on land between Back L Old Church Road in East Hanningfield, ahead of the construction new dwellings. There are several Grade II listed buildings close development site, with evidence of activity dating back to the prepriod nearby. Several features dating to the medieval/post-meperiods were recorded, with residual pottery from the Late Iron early Roman period found as well. A couple of the features may been post-medieval field boundaries. Keywords Pit - MEDIEVAL - FISH Thesaurus of Monument Types Post Hole - UNCERTAIN - FISH Thesaurus of Monument Types Ditch - POST MEDIEVAL - FISH Thesaurus of Monument Types Ditch - POST MEDIEVAL - FISH Thesaurus of Monument Types Ditch - POST MEDIEVAL - FISH Thesaurus of Monument Types Ditch - POST MEDIEVAL - FISH Thesaurus of Monument Types Ditch - POST MEDIEVAL - FISH Thesaurus of Monument Types Ditch - POST MEDIEVAL - FISH Thesaurus of Monument Types Ditch - POST MEDIEVAL - FISH Thesaurus of Monument Types Ditch - POST MEDIEVAL - FISH Thesaurus of Monument Types Ditch - POST MEDIEVAL - FISH Thesaurus of Monument Types Ditch - POST MEDIEVAL - FISH Thesaurus of Monument Types Ditch - POST MEDIEVAL - FISH Thesaurus of Mon	Project Name	Archaeological monitoring on land between Back Lane and Old Church Road, East Hanningfield, Chelmsford, Essex, CM3 8BL
Project Identifier(s) Activity type Evaluation Planning Id 17/01646/OUT Reason For Investigation Organisation Responsible for work Project Dates Colchester Archaeological Trust Colchester Archaeo	Sitename	Land Between Back Lane and Old Church Road, East Hanningfield, Chelmsford, Essex, CM3 8BL
Activity type	Sitecode	
Planning Id 17/01646/OUT Reason For Investigation Organisation Responsible for work Project Dates Land Between Back Lane and Old Church Road, East Hanning Chelmsford, Essex, CM3 8BL NGR: TL 76790 00829 LL: 51.67839994725697, 0.555655515639909 12 Fig: 576790,200829 Administrative Areas Country: England County/Local Authority: Essex Local Authority District: Chelmsford Parish: East Hanningfield Project Methodology Archaeological monitoring by trial trenching was carried out ahe the construction of 26 new dwellings with associated garages al landscaping. All work was carried out in accordance with the Br WSI. Project Results A six-trench evaluation was carried out on land between Back L Old Church Road in East Hanningfield, ahead of the construction new dwellings. There are several Grade II listed buildings close development site, with evidence of activity dating back to the priorid nearby. Several features dating to the medieval/post-meterids were recorded, with residual pottery from the Late Iron rearly Roman period found as well. A couple of the features may been post-medieval field boundaries. Keywords Pit - MEDIEVAL - FISH Thesaurus of Monument Types Post Hole - UNCERTAIN - FISH Thesaurus of Monument Types Ditch - MEDIEVAL - FISH Thesaurus of Monument Types Ditch - POST MEDIEVAL - FISH Thesaurus of Monument Types Ditch - POST MEDIEVAL - FISH Thesaurus of Monument Types Ditch - POST MEDIEVAL - FISH Thesaurus of Monument Types Ditch - POST MEDIEVAL - FISH Thesaurus of Monument Types Ditch - POST MEDIEVAL - FISH Thesaurus of Monument Types Ditch - POST MEDIEVAL - FISH Thesaurus of Monument Types Ditch - POST MEDIEVAL - FISH Thesaurus of Monument Types Ditch - POST MEDIEVAL - FISH Thesaurus of Monument Types Ditch - POST MEDIEVAL - FISH Thesaurus of Monument Types Ditch - POST MEDIEVAL - FISH Thesaurus of Monument Types Ditch - POST MEDIEVAL - FISH Thesaurus of Monument Types Ditch - POST MEDIEVAL - FISH Thesaurus of Monument Types Ditch - POST MEDIEVAL - FISH Thesaurus of Monument Types Ditch - PO	Project Identifier(s)	2023/08
Reason For Investigation Organisation Responsible for work Project Dates Location Land Between Back Lane and Old Church Road, East Hanning Chelmsford, Essex, CM3 8BL NGR: TL 76790 00829 LL: 51.67839994725697, 0.555655515639909 12 Fig: 576790,200829 Administrative Areas Country: England County/Local Authority: Essex Local Authority District: Chelmsford Parish: East Hanningfield Archaeological monitoring by trial trenching was carried out ahe the construction of 26 new dwellings with associated garages at landscaping. All work was carried out on land between Back L Old Church Road in East Hanningfield, ahead of the construction new dwellings. There are several Grade II listed buildings close development site, with evidence of activity dating back to the prepriod nearby. Several features dating to the medieval/post-menere periods were recorded, with residual pottery from the Late Iron early Roman period found as well. A couple of the features may been post-medieval field boundaries. Keywords Pit - MEDIEVAL - FISH Thesaurus of Monument Types Post Hole - UNCERTAIN - FISH Thesaurus of Monument Types Ditch - POST MEDIEVAL - FISH Thesaurus of Monument Types Ditch - POST MEDIEVAL - FISH Thesaurus of Monument Types Ditch - POST MEDIEVAL - FISH Thesaurus of Monument Types Ditch - POST MEDIEVAL - FISH Thesaurus of Monument Types Ditch - POST MEDIEVAL - FISH Thesaurus of Monument Types Ditch - POST MEDIEVAL - FISH Thesaurus of Monument Types Ditch - POST MEDIEVAL - FISH Thesaurus of Monument Types Ditch - POST MEDIEVAL - FISH Thesaurus of Monument Types Ditch - POST MEDIEVAL - FISH Thesaurus of Monument Types Ditch - POST MEDIEVAL - FISH Thesaurus of Monument Types Ditch - POST MEDIEVAL - FISH Thesaurus of Monument Types Ditch - POST MEDIEVAL - FISH Thesaurus of Monument Types Ditch - POST MEDIEVAL - FISH Thesaurus of Monument Types Ditch - POST MEDIEVAL - FISH Thesaurus of Monument Types Ditch - POST MEDIEVAL - FISH Thesaurus of Monument Types Ditch - POST MEDIEVAL - FISH Thesaurus of Monument Types Ditch - POST MEDIEVAL	Activity type	Evaluation
Investigation		17/01646/OUT
Responsible for work Project Dates Location Land Between Back Lane and Old Church Road, East Hanning Chelmsford, Essex, CM3 8BL NGR: TL 76790 00829 LL: 51.67839994725697, 0.555655515639909 12 Fig: 576790,200829 Administrative Areas Country: England County/Local Authority: Essex Local Authority District: Chelmsford Parish: East Hanningfield Archaeological monitoring by trial trenching was carried out afte the construction of 26 new dwellings with associated garages at landscaping. All work was carried out in accordance with the BriwSt. Project Results A six-trench evaluation was carried out on land between Back L Old Church Road in East Hanningfield, ahead of the construction new dwellings. There are several Grade II listed buildings close development site, with evidence of activity dating back to the prepriod nearby. Several features dating to the medieval/post-mereperiods were recorded, with residual pottery from the Late Iron periods were recorded, with residual pottery from the Late Iron periods were recorded found as well. A couple of the features may been post-medieval field boundaries. Keywords Pit - MEDIEVAL - FISH Thesaurus of Monument Types Post Hole - UNCERTAIN - FISH Thesaurus of Monument Types Ditch - POST MEDIEVAL - FISH Thesaurus of Monument Types Ditch - POST MEDIEVAL - FISH Thesaurus of Monument Types Ditch - POST MEDIEVAL - FISH Thesaurus of Monument Types Ditch - POST MEDIEVAL - FISH Thesaurus of Monument Types Ditch - POST MEDIEVAL - FISH Thesaurus of Monument Types Ditch - POST MEDIEVAL - FISH Thesaurus of Monument Types Ditch - POST MEDIEVAL - FISH Thesaurus of Monument Types Ditch - POST MEDIEVAL - FISH Thesaurus of Monument Types Ditch - POST MEDIEVAL - FISH Thesaurus of Monument Types Ditch - POST MEDIEVAL - FISH Thesaurus of Monument Types Ditch - POST MEDIEVAL - FISH Thesaurus of Monument Types Ditch - POST MEDIEVAL - FISH Thesaurus of Monument Types Ditch - POST MEDIEVAL - FISH Thesaurus of Monument Types Ditch - POST MEDIEVAL - FISH Thesaurus of Monument Types Ditch - POST M		Planning: Between application and determination
Land Between Back Lane and Old Church Road, East Hanning Chelmsford, Essex, CM3 8BL NGR: TL 76790 00829 LL: 51.67839994725697, 0.555655515639909 12 Fig: 576790,200829 Administrative Areas Country: England County/Local Authority: Essex Local Authority District: Chelmsford Parish: East Hanningfield Project Methodology Archaeological monitoring by trial trenching was carried out ahe the construction of 26 new dwellings with associated garages at landscaping. All work was carried out in accordance with the Br WSI. Project Results A six-trench evaluation was carried out on land between Back L Old Church Road in East Hanningfield, ahead of the construction new dwellings. There are several Grade II listed buildings close development site, with evidence of activity dating back to the prepriod nearby. Several features dating to the medieval/post-mer period swere recorded, with residual pottery from the Late Iron along the several grade in the medieval/post-men period found as well. A couple of the features may been post-medieval field boundaries. Keywords Pit - MEDIEVAL - FISH Thesaurus of Monument Types Post Hole - UNCERTAIN - FISH Thesaurus of Monument Types Ditch - POST MEDIEVAL - FISH Thesaurus of Monument Types Ditch - POST MEDIEVAL - FISH Thesaurus of Monument Types Ditch - POST MEDIEVAL - FISH Thesaurus of Monument Types Ditch - POST MEDIEVAL - FISH Thesaurus of Monument Types Ditch - POST MEDIEVAL - FISH Thesaurus of Monument Types Ditch - POST MEDIEVAL - FISH Thesaurus of Monument Types Ditch - POST MEDIEVAL - FISH Thesaurus of Monument Types Ditch - POST MEDIEVAL - FISH Thesaurus of Monument Types Ditch - POST MEDIEVAL - FISH Thesaurus of Monument Types Ditch - POST MEDIEVAL - FISH Thesaurus of Monument Types Ditch - POST MEDIEVAL - FISH Thesaurus of Monument Types Ditch - POST MEDIEVAL - FISH Thesaurus of Monument Types Ditch - POST MEDIEVAL - FISH Thesaurus of Monument Types Ditch - POST MEDIEVAL - FISH Thesaurus of Monument Types Ditch - POST MEDIEVAL - FISH Thesaurus of Monument Types Ditch - POST		Colchester Archaeological Trust
Chelmsford, Essex, CM3 8BL NGR: TL 76790 00829 LL: 51.67839994725697, 0.555655515639909 12 Fig: 576790,200829 Administrative Areas Country: England County/Local Authority: Essex Local Authority District: Chelmsford Parish: East Hanningfield Project Methodology Archaeological monitoring by trial trenching was carried out ahe the construction of 26 new dwellings with associated garages at landscaping. All work was carried out on land between Back L Old Church Road in East Hanningfield, ahead of the construction new dwellings. There are several Grade II listed buildings close development site, with evidence of activity dating back to the prepriod nearby. Several features dating to the medieval/post-me period swere recorded, with residual pottery from the Late Iron early Roman period found as well. A couple of the features may been post-medieval field boundaries. Keywords Pit - MEDIEVAL - FISH Thesaurus of Monument Types Post Hole - UNCERTAIN - FISH Thesaurus of Monument Types Ditch - POST MEDIEVAL - FISH Thesaurus of Monument Types Ditch - POST MEDIEVAL - FISH Thesaurus of Monument Types Ditch - POST MEDIEVAL - FISH Thesaurus of Monument Types Ditch - POST MEDIEVAL - FISH Thesaurus of Monument Types Ditch - POST MEDIEVAL - FISH Thesaurus of Monument Types Ditch - POST MEDIEVAL - FISH Thesaurus of Monument Types Ditch - POST MEDIEVAL - FISH Thesaurus of Monument Types Ditch - POST MEDIEVAL - FISH Thesaurus of Monument Types Ditch - POST MEDIEVAL - FISH Thesaurus of Monument Types Ditch - POST MEDIEVAL - FISH Thesaurus of Monument Types Ditch - POST MEDIEVAL - FISH Thesaurus of Monument Types Ditch - POST MEDIEVAL - FISH Thesaurus of Monument Types Ditch - POST MEDIEVAL - FISH Thesaurus of Monument Types Ditch - POST MEDIEVAL - FISH Thesaurus of Monument Types Ditch - POST MEDIEVAL - FISH Thesaurus of Monument Types Ditch - POST MEDIEVAL - FISH Thesaurus of Monument Types Ditch - MEDIEVAL - FISH Thesaurus of Monument Types Ditch - POST MEDIEVAL - FISH Thesaurus of Monument Types	Project Dates	23-Oct-2023 - 24-Oct-2023
NGR: TL 76790 00829 LL: 51.67839994725697, 0.555655515639909 12 Fig: 576790,200829 Administrative Areas Country: England County/Local Authority: Essex Local Authority District: Chelmsford Parish: East Hanningfield Archaeological monitoring by trial trenching was carried out ahe the construction of 26 new dwellings with associated garages at landscaping. All work was carried out in accordance with the BriwSI. Project Results A six-trench evaluation was carried out on land between Back L Old Church Road in East Hanningfield, ahead of the construction new dwellings. There are several Grade II listed buildings close development site, with evidence of activity dating back to the privation new dwellings. Several features dating to the medieval/post-mere periods were recorded, with residual pottery from the Late Iron rearry Roman period found as well. A couple of the features may been post-medieval field boundaries. Keywords Pit - MEDIEVAL - FISH Thesaurus of Monument Types Post Hole - UNCERTAIN - FISH Thesaurus of Monument Types Ditch - MEDIEVAL - FISH Thesaurus of Monument Types Ditch - POST MEDIEVAL - FISH Thesaurus of Monument Types Ditch - POST MEDIEVAL - FISH Thesaurus of Monument Types Ditch - POST MEDIEVAL - FISH Thesaurus of Monument Types Ditch - POST MEDIEVAL - FISH Thesaurus of Monument Types Ditch - POST MEDIEVAL - FISH Thesaurus of Monument Types Ditch - POST MEDIEVAL - FISH Thesaurus of Monument Types Ditch - POST MEDIEVAL - FISH Thesaurus of Monument Types Ditch - POST MEDIEVAL - FISH Thesaurus of Monument Types Ditch - POST MEDIEVAL - FISH Thesaurus of Monument Types Ditch - POST MEDIEVAL - FISH Thesaurus of Monument Types Ditch - POST MEDIEVAL - FISH Thesaurus of Monument Types Ditch - POST MEDIEVAL - FISH Thesaurus of Monument Types Ditch - POST MEDIEVAL - FISH Thesaurus of Monument Types Ditch - POST MEDIEVAL - FISH Thesaurus of Monument Types Ditch - POST MEDIEVAL - FISH Thesaurus of Monument Types Ditch - POST MEDIEVAL - FISH Thesaurus of Monument Types Ditch - POST MEDIEVAL - FISH Thesauru	Location	Land Between Back Lane and Old Church Road, East Hanningfield,
LL: 51.67839994725697, 0.555655515639909 12 Fig: 576790,200829 Administrative Areas Country: England County/Local Authority: Essex Local Authority District: Chelmsford Parish: East Hanningfield Archaeological monitoring by trial trenching was carried out ahe the construction of 26 new dwellings with associated garages at landscaping. All work was carried out in accordance with the BriwSI. Project Results A six-trench evaluation was carried out on land between Back L Old Church Road in East Hanningfield, ahead of the construction new dwellings. There are several Grade II listed buildings close development site, with evidence of activity dating back to the privation new dwellings. Several features dating to the medieval/post-meriod were recorded, with residual pottery from the Late Iron Aearly Roman period found as well. A couple of the features may been post-medieval field boundaries. Keywords Pit - MEDIEVAL - FISH Thesaurus of Monument Types Post Hole - UNCERTAIN - FISH Thesaurus of Monument Types Ditch - MEDIEVAL - FISH Thesaurus of Monument Types Ditch - POST MEDIEVAL - FISH Thesaurus of Monument Types Ditch - POST MEDIEVAL - FISH Thesaurus of Monument Types Ditch - POST MEDIEVAL - FISH Thesaurus of Monument Types Ditch - POST MEDIEVAL - FISH Thesaurus of Monument Types Ditch - POST MEDIEVAL - FISH Thesaurus of Monument Types Ditch - POST MEDIEVAL - FISH Thesaurus of Monument Types Ditch - POST MEDIEVAL - FISH Thesaurus of Monument Types Ditch - POST MEDIEVAL - FISH Thesaurus of Monument Types Ditch - POST MEDIEVAL - FISH Thesaurus of Monument Types Ditch - POST MEDIEVAL - FISH Thesaurus of Monument Types Ditch - POST MEDIEVAL - FISH Thesaurus of Monument Types Ditch - POST MEDIEVAL - FISH Thesaurus of Monument Types Ditch - POST MEDIEVAL - FISH Thesaurus of Monument Types Ditch - POST MEDIEVAL - FISH Thesaurus of Monument Types Ditch - POST MEDIEVAL - FISH Thesaurus of Monument Types Ditch - POST MEDIEVAL - FISH Thesaurus of Monument Types Ditch - POST MEDIEVAL - FISH Thesaurus of Monument Types Ditch		
Administrative Areas Country: England County/Local Authority: Essex Local Authority District: Chelmsford Parish: East Hanningfield Project Methodology Archaeological monitoring by trial trenching was carried out ahe the construction of 26 new dwellings with associated garages at landscaping. All work was carried out in accordance with the Br WSI. Project Results A six-trench evaluation was carried out on land between Back L Old Church Road in East Hanningfield, ahead of the construction new dwellings. There are several Grade II listed buildings close development site, with evidence of activity dating back to the priperiod nearby. Several features dating to the medieval/post-meteriod nearby. Several features dating to the medieval/post-meteriod were recorded, with residual pottery from the Late Iron dearly Roman period found as well. A couple of the features may been post-medieval field boundaries. Keywords Pit - MEDIEVAL - FISH Thesaurus of Monument Types Post Hole - UNCERTAIN - FISH Thesaurus of Monument Types Ditch - MEDIEVAL - FISH Thesaurus of Monument Types Ditch - POST MEDIEVAL - FISH Thesaurus of Monument Types Ditch - POST MEDIEVAL - FISH Thesaurus of Monument Types Ditch - POST MEDIEVAL - STANDARD Person Responsible for Work HER Identifiers Archives		NGR : TL 76790 00829
Administrative Areas Country : England County/Local Authority : Essex Local Authority District : Chelmsford Parish : East Hanningfield Project Methodology Archaeological monitoring by trial trenching was carried out after the construction of 26 new dwellings with associated garages at landscaping. All work was carried out in accordance with the BriwSI. Project Results A six-trench evaluation was carried out on land between Back LOld Church Road in East Hanningfield, ahead of the construction new dwellings. There are several Grade II listed buildings close development site, with evidence of activity dating back to the properiod nearby. Several features dating to the medieval/post-meteriod nearby. Several features dating to the medieval/post-meteriod found as well. A couple of the features may been post-medieval field boundaries. Keywords Pit - MEDIEVAL - FISH Thesaurus of Monument Types Post Hole - UNCERTAIN - FISH Thesaurus of Monument Types Ditch - POST MEDIEVAL - FISH Thesaurus of Monument Types Ditch - POST MEDIEVAL - FISH Thesaurus of Monument Types Ditch - POST MEDIEVAL - FISH Thesaurus of Monument Types Chick - Post Medieval Corporation CCC Property Ltd Essex HER - unRev - STANDARD Person Responsible for Work Archives		LL: 51.67839994725697, 0.555655515639909
Country : England Country/Local Authority : Essex Local Authority District : Chelmsford Parish : East Hanningfield Project Methodology Archaeological monitoring by trial trenching was carried out ahe the construction of 26 new dwellings with associated garages at landscaping. All work was carried out in accordance with the Bri WSI. Project Results A six-trench evaluation was carried out on land between Back L Old Church Road in East Hanningfield, ahead of the construction new dwellings. There are several Grade II listed buildings close development site, with evidence of activity dating back to the properiod nearby. Several features dating to the medieval/post-medieval friend boundaries. Keywords Fit - MEDIEVAL - FISH Thesaurus of Monument Types Post Hole - UNCERTAIN - FISH Thesaurus of Monument Types Ditch - MEDIEVAL - FISH Thesaurus of Monument Types Ditch - POST MEDIEVAL - FISH Thesaur		12 Fig : 576790,200829
Local Authority District : Chelmsford Parish : East Hanningfield Project Methodology Archaeological monitoring by trial trenching was carried out ahe the construction of 26 new dwellings with associated garages at landscaping. All work was carried out in accordance with the Bri WSI. Project Results A six-trench evaluation was carried out on land between Back L Old Church Road in East Hanningfield, ahead of the construction new dwellings. There are several Grade II listed buildings close development site, with evidence of activity dating back to the properiod nearby. Several features dating to the medieval/post-medieval Roman period found as well. A couple of the features may been post-medieval field boundaries. Keywords Pit - MEDIEVAL - FISH Thesaurus of Monument Types Post Hole - UNCERTAIN - FISH Thesaurus of Monument Types Ditch - MEDIEVAL - FISH Thesaurus of Monument Types Ditch - POST MEDIEVAL - FISH Thesaurus of Monument Types Ditch - POST MEDIEVAL - FISH Thesaurus of Monument Types Funder Private or public corporation CCC Property Ltd HER Essex HER - unRev - STANDARD Person Responsible for Chris Lister, Adam Wightman Archives	Administrative Areas	Country: England
Parish: East Hanningfield Project Methodology Archaeological monitoring by trial trenching was carried out ahe the construction of 26 new dwellings with associated garages at landscaping. All work was carried out in accordance with the Bri WSI. Project Results A six-trench evaluation was carried out on land between Back L Old Church Road in East Hanningfield, ahead of the construction new dwellings. There are several Grade II listed buildings close development site, with evidence of activity dating back to the properiod nearby. Several features dating to the medieval/post-medieval features dating to the medieval/post-medieval features dating to the features may been post-medieval field boundaries. Keywords Pit - MEDIEVAL - FISH Thesaurus of Monument Types Post Hole - UNCERTAIN - FISH Thesaurus of Monument Types Ditch - MEDIEVAL - FISH Thesaurus of Monument Types Ditch - POST MEDIEVAL - FISH Thesaurus of Monument Types Ditch - POST MEDIEVAL - FISH Thesaurus of Monument Types Control of Private or public corporation CCC Property Ltd HER Essex HER - unRev - STANDARD Person Responsible for Chris Lister, Adam Wightman Archives Archives		County/Local Authority : Essex
Project Methodology Archaeological monitoring by trial trenching was carried out ahe the construction of 26 new dwellings with associated garages at landscaping. All work was carried out in accordance with the Bri WSI. Project Results A six-trench evaluation was carried out on land between Back L Old Church Road in East Hanningfield, ahead of the construction new dwellings. There are several Grade II listed buildings close development site, with evidence of activity dating back to the present of the present		Local Authority District : Chelmsford
the construction of 26 new dwellings with associated garages at landscaping. All work was carried out in accordance with the Br WSI. Project Results A six-trench evaluation was carried out on land between Back L Old Church Road in East Hanningfield, ahead of the construction new dwellings. There are several Grade II listed buildings close development site, with evidence of activity dating back to the properiod nearby. Several features dating to the medieval/post-medieval post-medieval field boundaries. Keywords Pit - MEDIEVAL - FISH Thesaurus of Monument Types Post Hole - UNCERTAIN - FISH Thesaurus of Monument Types Ditch - MEDIEVAL - FISH Thesaurus of Monument Types Ditch - POST MEDIEVAL - FISH Thesaurus of Monument Types Funder Private or public corporation CCC Property Ltd HER Essex HER - unRev - STANDARD Person Responsible for Work HER Identifiers Archives		Parish : East Hanningfield
Old Church Road in East Hanningfield, ahead of the construction new dwellings. There are several Grade II listed buildings close development site, with evidence of activity dating back to the present of nearby. Several features dating to the medieval/post-medieval portions were recorded, with residual pottery from the Late Iron Alberton Roman period found as well. A couple of the features may been post-medieval field boundaries. Keywords Pit - MEDIEVAL - FISH Thesaurus of Monument Types Post Hole - UNCERTAIN - FISH Thesaurus of Monument Types Ditch - MEDIEVAL - FISH Thesaurus of Monument Types Ditch - POST MEDIEVAL - FISH Thesaurus of Monument Types Ditch - POST MEDIEVAL - FISH Thesaurus of Monument Types Funder Private or public corporation CCC Property Ltd HER Essex HER - unRev - STANDARD Person Responsible for Chris Lister, Adam Wightman Archives	Project Methodology	Archaeological monitoring by trial trenching was carried out ahead of the construction of 26 new dwellings with associated garages and landscaping. All work was carried out in accordance with the Brief and WSI.
Post Hole - UNCERTAIN - FISH Thesaurus of Monument Types Ditch - MEDIEVAL - FISH Thesaurus of Monument Types Ditch - POST MEDIEVAL - FISH Thesaurus of Monument Types Ditch - POST MEDIEVAL - FISH Thesaurus of Monument Type Funder Private or public corporation CCC Property Ltd Essex HER - unRev - STANDARD Person Responsible for Work HER Identifiers Archives	Project Results	A six-trench evaluation was carried out on land between Back Lane and Old Church Road in East Hanningfield, ahead of the construction of 26 new dwellings. There are several Grade II listed buildings close to the development site, with evidence of activity dating back to the prehistoric period nearby. Several features dating to the medieval/post-medieval periods were recorded, with residual pottery from the Late Iron Ageearly Roman period found as well. A couple of the features may have been post-medieval field boundaries.
Ditch - MEDIEVAL - FISH Thesaurus of Monument Types Ditch - POST MEDIEVAL - FISH Thesaurus of Monument Type Funder Private or public corporation CCC Property Ltd HER Essex HER - unRev - STANDARD Person Responsible for Chris Lister, Adam Wightman work HER Identifiers Archives	Keywords	Pit - MEDIEVAL - FISH Thesaurus of Monument Types
Ditch - MEDIEVAL - FISH Thesaurus of Monument Types Ditch - POST MEDIEVAL - FISH Thesaurus of Monument Type Funder Private or public corporation CCC Property Ltd HER Essex HER - unRev - STANDARD Person Responsible for Chris Lister, Adam Wightman Work HER Identifiers Archives		Post Hole - UNCERTAIN - FISH Thesaurus of Monument Types
Ditch - POST MEDIEVAL - FISH Thesaurus of Monument Type Funder Private or public corporation CCC Property Ltd HER Essex HER - unRev - STANDARD Person Responsible for Chris Lister, Adam Wightman work HER Identifiers Archives		
Funder Private or public corporation CCC Property Ltd HER Essex HER - unRev - STANDARD Person Responsible for Chris Lister, Adam Wightman work HER Identifiers Archives		
HER Essex HER - unRev - STANDARD Person Responsible for Chris Lister, Adam Wightman work HER Identifiers Archives	Funder	
Person Responsible for Chris Lister, Adam Wightman work HER Identifiers Archives	HER	
HER Identifiers		
Archives		
· · · · · · · · · · · · · · · · · · ·		Documentary Archive, Digital Archive - to be deposited with
Archaeology Data Service Archive;		Archaeology Data Service Archive;