# Archaeological evaluation at 61 Walden Road, Sewards End, Essex, CB10 2LF

# **June 2022**



by Bronagh Quinn figures by Sarah Veasey

fieldwork by Sarah Veasey with Bronagh Quinn

# commissioned by the Homeowner

NGR: TL 5700 3815 (centre)
Planning ref.: UTT/19/0466/HFF
CAT project ref.: 2022/06a
HER code: WRSW22
OASIS ref.: colchest3-507256

Saffron Walden Museum accession number, SAFWM:2022.31



## **Colchester Archaeological Trust**

Roman Circus House, Roman Circus Walk, Colchester, Essex, CO2 7GZ

tel.: 01206 501785 email: bq@catuk.org

CAT Report 1817 June 2022

#### **Contents**

1	Cummony	1
1	Summary	!
2	Introduction	1
3	Archaeological background	1
4	Aims	2
5	Results	2
6	Finds	4
7	Conclusion	4
8	Acknowledgements	4
9	References	4
10	Abbreviations and glossary	4
11	Contents of archive	5
12	Archive deposition	5
App	6	
Figu	ures	after p6

CAT wsi

OASIS summary sheet

#### List of maps, photographs and figures

Cover: Site shot, looking north-east

- Map 1 Extract of the 1881 OS map. 61 Walden Road highlighted in red.

  Map 2 Extract of the 1897 OS map, showing 61 Walden Road (red) in relation to the moated sites to the north and south (blue).

  Photograph 1 Trench 1, looking west 3
  Photograph 2 Trench 2, looking west 3
- Fig 1 Site location in relation to proposed development (dashed blue)
- Fig 2 Evaluation results. Modern service in grey.
- Fig 3 Representative sections

#### 1 Summary

An archaeological evaluation (two trial-trenches) was carried out at 61 Walden Road, Sewards End, Essex in advance of the construction of a single-storey rear extension, swimming pool and pool house. Despite being located within the grounds of a late 18th-/early 19th-century timber-framed cottage, there were no archaeological remains in either evaluation trench.

#### 2 Introduction (Fig 1)

This is the report for an archaeological evaluation at 61 Walden Road, Sewards End, Essex which was carried out on 23rd June 2022. The work was commissioned by the homeowner in advance of a single-storey rear extension, swimming pool and pool house.

As the site lies within an area highlighted by the EHER as having high potential for archaeological deposits, an archaeological condition was recommended by the Essex County Council Place Services (ECCPS) Historical Environment Advisor Katie Lee-Smith. This recommendation was for an archaeological evaluation by trial-trenching and was based on the guidance given in the *National Planning Policy Framework* (MHCLG 2019).

All archaeological work was carried out in accordance with an *Archaeological Brief for Trial Trenching and Excavation at 61 Walden Road, Sewards End* written by Katie Lee-Smith (ECCPS 2022) and detailing the required archaeological work, and a written scheme of investigation (WSI) prepared by CAT in response to the brief and agreed with ECCPS (CAT 2022).

In addition to the brief and WSI, all fieldwork and reporting was done in accordance with *Management of Research Projects in the Historic Environment (MoRPHE)* (Historic England 2016), and with *Standards for field archaeology in the East of England* (EAA **14** and **24**). This report mirrors standards and practices contained in the Institute for Archaeologists' *Standard and guidance for archaeological field evaluation* (ClfA 2014a) and *Standard and guidance for the collection, documentation, conservation and research of archaeological materials* (ClfA 2014b).

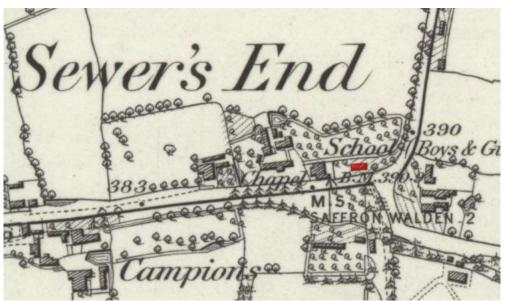
#### **3** Archaeological background (Fig 2)

The following archaeological background includes extracts of the ECC brief and the Essex Historic Environment Records (EHER) held at Essex County Council, County Hall, Chelmsford, Essex (accessed via <a href="http://www.heritagegateway.org.uk">http://www.heritagegateway.org.uk</a>).

The development site is located within the historic settlement of Sewards End. Prior to the early 16th century, Sewards End did not exist as a defined community, instead it was four small communities which would eventually merge to become Sewers End. The name Sewers End is present on OS maps until 1924, when it became Sewards End.

61 Walden Road is a late 18th-/early 19th-century timber-framed cottage with a thatched roof (NHLE No. 1196255). It is located within a former moated site (EHER267) with a second moated site to the south (EHER272). Both moats were rectangular in shape and are present on the 1st edition OS map (Map 1).

The geology of the Uttlesford district is boulder clay (or till), which was laid down during the coldest period of the last ice age when the Anglian ice sheet spread south into Essex. Below this is a layer of Kesgrave sands and gravels which were deposited by the Thames when it flowed across central Essex.



Map 1 Extract of the 1881 OS map. 61 Walden Road highlighted in red.



**Map 2** Extract of the 1897 OS map, showing 61 Walden Road (red) in relation to the moated sites to the north and south (blue).

#### 4 Aims

The aims of the archaeological evaluation were to record the extent of any surviving archaeological deposits and to assess the archaeological potential of the site to allow ECCPS to determine if further investigation is required.

#### **5 Results** (Figs 3-4)

Two trenches were machine excavated under the supervision of a CAT archaeologist.

Trench 1 was 10m long by 1.8m wide and was cut through a layer of modern hard core from the driveway (L1, c 0.32m thick) which sealed natural geology (L2).

Trench two was 7m long by 1.8m wide and was cut through a layer of modern topsoil (L3, c 0.25m thick) over a layer of post-medieval made-ground (L4, c 0.2m thick) which sealed natural (L2).

There were no archaeological remains in either trench.



Photograph 1 Trench 1, looking west



Photograph 2 Trench 2, looking west

#### 6 Finds

Fragments of post-medieval brick/tile from L4 were not retained for post-excavation analysis.

#### 7 Conclusion

No significant archaeological remains were present in either trench. Sealing natural was modern hardcore in Trench 1 with a post-medieval made-ground in Trench 2.

#### 8 Acknowledgements

CAT thanks the homeowner for commissioning and funding the work. The project was managed by C Lister, fieldwork was carried out by S Veasey with B Quinn. Figures are by S Veasey. The project was monitored for Essex County Council Place Services by Katie Lee-Smith.

#### 9 References

Note: all CAT reports, except for DBAs, are available online in PDF format at http://cat.essex.ac.uk

Brown, N & Glazebrook, J	2000	Research and Archaeology: A Framework for the Eastern Counties 2. Research agenda and strategy. East Anglian Archaeology Occasional Paper 8 (EAA 8)
CAT	2022	Health & Safety Policy
CAT	2022	Written Scheme of Investigation (WSI) for an archaeological evaluation by trial-trenching at 61 Walden Road, Sewards End, Essex, CB10 2LF
CIfA	2014a	Standard and Guidance for archaeological evaluation
CIfA	2014b	Standard and guidance for the collection, documentation,
		conservation and research of archaeological materials
ECCPS	2022	Brief for archaeological trial trenching and excavation at 61 Walden Road, Sewards End, by K Lee-Smith
Gurney, D	2003	Standards for field archaeology in the East of England. East Anglian Archaeology Occasional Papers 14 (EAA <b>14</b> ).
Historic England	2016	Management of Research Projects in the Historic Environment (MoRPHE)
Lucy, G &	2020	Uttlesford District Council Report on Geological Sites
Mercer, R		φ
Medlycott, M	2011	Research and archaeology revisited: A revised framework for the
		East of England. East Anglian Archaeology Occasional Papers 24 (EAA <b>24</b> )
MHCLG	2019	National Planning Policy Framework. Ministry of Housing, Communities and Local Government.

#### 10 Abbreviations and glossary

	<b>O</b> ,
CAT	Colchester Archaeological Trust
CBC	Colchester Borough Council

CBCAA Colchester Borough Council Archaeological Advisor

CHER Colchester Historic Environment Record CIfA Chartered Institute for Archaeologists

context specific location of finds on an archaeological site

EHER Essex Historic Environment Record

feature (F) an identifiable thing like a pit, a wall, a drain: can contain 'contexts'

layer (L) distinct or distinguishable deposit (layer) of material

medieval period from AD 1066 to c 1500 modern period from c AD 1800 to the present

natural geological deposit undisturbed by human activity

NGR National Grid Reference

OASIS Online AccesS to the Index of Archaeological InvestigationS,

http://oasis.ac.uk/pages/wiki/Main

post-medieval from c AD 1500 to c 1800

section (abbreviation sx or Sx) vertical slice through feature/s or layer/s

wsi written scheme of investigation

#### 11 Contents of archive

Finds: N/A Digital record

The report (CAT Report 1817)

CBC evaluation brief, CAT written scheme of investigation Site digital photographs, photographic thumbnails and log

Scans of original site records (sections)

Graphic files Site data Survey data

## 12 Archive deposition

The archive is currently held by the Colchester Archaeological Trust at Roman Circus House, Roman Circus Walk, Colchester, Essex but will be permanently deposited with the Archaeological Data Service.

#### © Colchester Archaeological Trust 2022

#### **Distribution list:**

Homeowner Katie Lee-Smith, Essex County Council Place Services Essex Historic Environment Record



#### **Colchester Archaeological Trust**

Roman Circus House, Roman Circus Walk, Colchester, Essex, CO2 7GZ

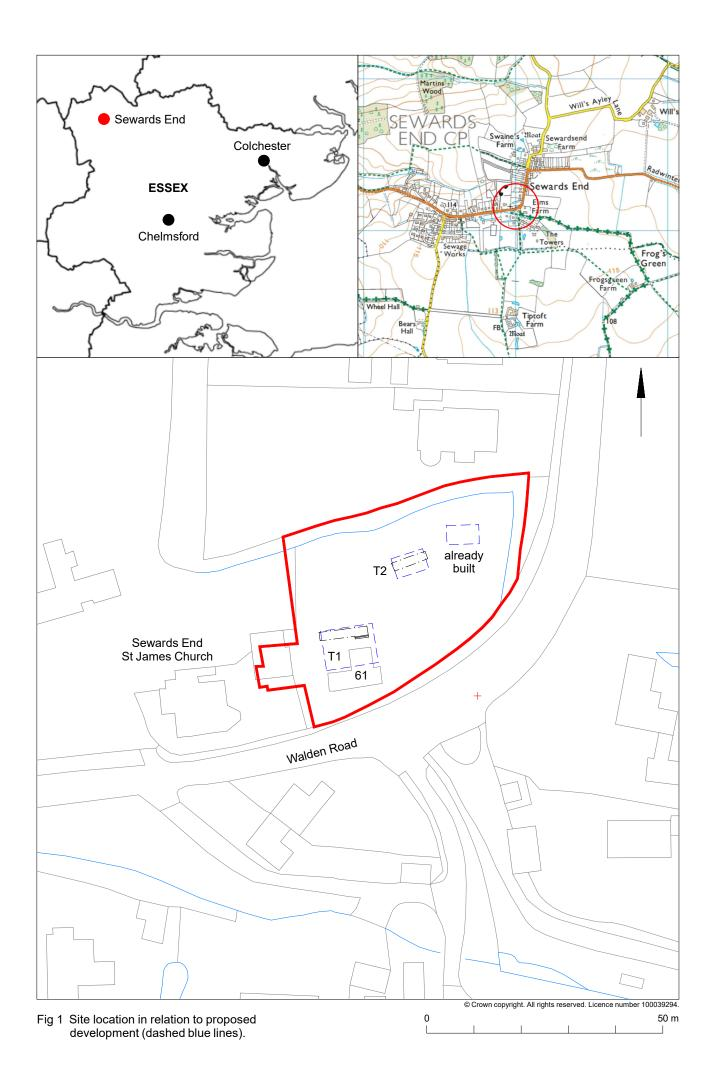
tel.: 01206 501785 email: bq@catuk.org

Checked by: Philip Crummy

Date: 28/06/22

# Appendix 1 Context list

Context	Finds no.	Context type	Description	Date
L1	-	Hardcore	Rubble	Modern
L2	-	Natural	Moist medium yellow-brown clay, with inclusions of chalk	Post-glacial
L3	-	Topsoil	Dry dark grey-brown clay silt	Modern
L4	-	Made-ground	Dry medium yellow-grey-brown silty clay, with inclusions of brick and tile	Post-medieval



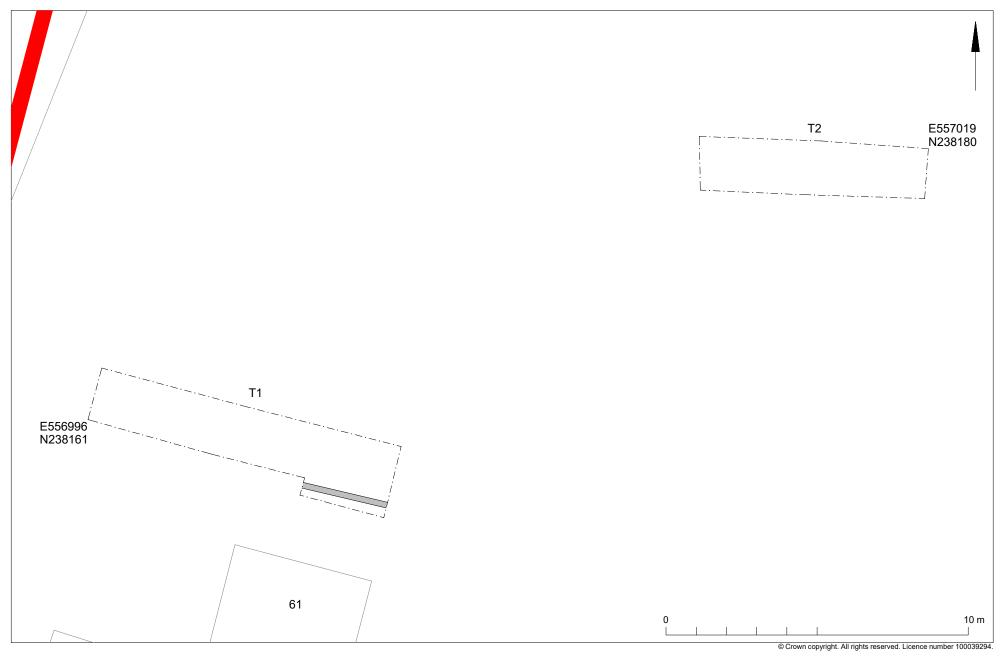


Fig 2 Evaluation results. Modern service in grey

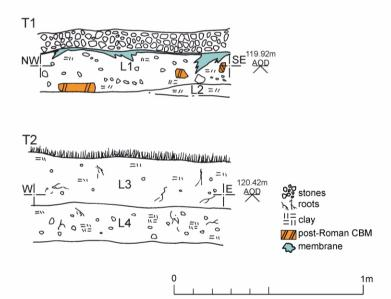


Fig 3 Representative sections.

# **Summary for colchest3-507256**

OASIS ID (UID)	colchest3-507256
Project Name	Evaluation at 61 Walden Road, Sewards End, Essex, CB10 2LF
Sitename	61 Walden Road, Sewards End, Essex, CB10 2LF
Activity type	Evaluation
Project Identifier(s)	2022/06a
Planning Id	UTT/19/0466/HHF
Reason For Investigation	Planning: Post determination
Organisation Responsible for work	Colchester Archaeological Trust
Project Dates	23-Jun-2022 - 23-Jun-2022
Location	61 Walden Road, Sewards End, Essex, CB10 2LF NGR: TL 57000 38150
	LL: 52.0195608748831, 0.286610240225716
A -lu-sin-in-tu-s-ti A	12 Fig : 557000,238150
Administrative Areas	Country : England
	County: Essex
	District: Uttlesford
	Parish : Sewards End
Project Methodology	Archaeological evaluation of two trial-trenches
Project Results	An archaeological evaluation (two trial-trenches) was carried out at 61 Walden Road, Sewards End, Essex in advance of the construction of a single-storey rear extension, swimming pool and pool house. Despite being located within the grounds of a late 18th-/ early 19th-century timber-framed cottage there were no archaeological remains in either evaluation trench.
Keywords	
Funder	
HER	Essex HER - unRev - STANDARD
Person Responsible for work	
HER Identifiers	
Archives	Digital Archive - to be deposited with Archaeology Data Service Archive;
	/ ((OH) (O)