Archaeological evaluation on land northwest of Springwood, High Street, Rectory Lane, Latchingdon, Essex, CM3 6HB

January 2021



by Dr Elliott Hicks
contributions by Dr Matthew Loughton and Laura Pooley
figures by Chris Lister and Sarah Carter

fieldwork by Nigel Rayner with Sarah Carter, Nicholas Pryke and Matthew Perou

commissioned by Pete Wells (Woodhill Estates Ltd)

NGR: TQ 88729 99938 (centre) Planning ref.: 20/01145/FUL CAT project ref.: 18/08b ECC code: LAS18

Colchester Museum accession code: COLEM: 2018.73

OASIS ref.: colchest3-326229



Colchester Archaeological Trust

Roman Circus House, Roman Circus Walk, Colchester, Essex, CO2 7GZ

tel.: 01206 501785 email: eh2@catuk.org

CAT Report 1633 February 2021

Contents

| 1 | Summary | 1 |
|-----|----------------------------|-----------|
| 2 | Introduction | 1 |
| 3 | Archaeological background | 1 |
| 4 | Aim | 2 |
| 5 | Results | 2 |
| 6 | Finds | 4 |
| 7 | Conclusion | 7 |
| 8 | Acknowledgements | 8 |
| 9 | References | 8 |
| 10 | Abbreviations and glossary | 8 |
| 11 | Contents of archive | 9 |
| 12 | Archive deposition | 9 |
| App | pendix 1 Context list | 11 |
| App | pendix 2 Pottery list | 12 |
| App | pendix 3 CBM list | 13 |
| Fia | ures | after p13 |

OASIS summary sheet

List of photographs, tables and figures

Cover: working shot

| Photograph 1 Photograph 2 | T4 trench shot, looking west T5 trench shot, looking north | |
|---|--|---|
| Table 1 Table 2 Table 3 Table 4 Table 5 Table 6 Table 7 Table 8 | Details on the main types of ceramics and pottery Quantities of pottery and CBM by features and layers Post-Roman pottery fabrics recorded Details on the post-Roman pottery Quantities of post-Roman pottery by features Building material by period and type Quantities of CBM by features and layers Approximate dates for the individual features and layers | 1 |
| Fig 1 Fig 2 Fig 3 Fig 4 | Site location and trench layout in relation to proposed development Results Detailed trench plan Feature and representative sections | |

1 Summary

An archaeological evaluation (six trial-trenches) was carried out on land northwest of Springwood, Rectory Lane, Latchingdon, Essex, in advance of the construction of five new dwellings with associated groundworks, landscaping and a new access road. The site lies to the northeast of the Snoreham Hall complex, site of a now-demolished church and a deserted medieval village. Nineteen features – eleven pits, six ditches and two postholes – were recorded. The predominating remains were a series of pits and ditches dating to the medieval period, indicating that this was a site of domestic and agricultural activity during these years, possibly related to the settlement at Snoreham Hall. A medieval or post-medieval pit, a post-medieval pit, and a large modern quarry pit were also uncovered.

2 Introduction (Fig 1)

This is the report for an archaeological evaluation by trial-trenching on land northwest of Springwood, Rectory Lane, Latchingdon, Essex which was carried out on 27th January 2021. The work was commissioned by Pete Hills on behalf of Woodhill Estates Ltd in advance of the construction of five new dwellings with associated groundworks, landscaping and a new access road, and was undertaken by Colchester Archaeological Trust (CAT).

In response to consultation with Essex County Council Place Services (ECCPS), Historic Environment Advisor Maria Medlycott advised that in order to establish the archaeological implications of this application, the applicant should be required to commission a scheme of archaeological investigation in accordance with the *National Planning Policy Framework* (MHCLG 2019).

All archaeological work was carried out in accordance with an *Archaeological Brief for Trial Trenching and Excavation*, detailing the required archaeological work, written by Maria Medlycott (ECCPS 2018), and a written scheme of investigation (WSI) prepared by CAT in response to the brief and agreed with ECCPS (CAT 2018; rev. 2019 and 2020).

In addition to the brief and WSI, all fieldwork and reporting was done in accordance with Historic England's *Management of Research Projects in the Historic Environment (MoRPHE)* (Historic England 2015), and with *Standards for field archaeology in the East of England* (EAA **14** and **24**). This report mirrors standards and practices contained in the Institute for Archaeologists' *Standard and guidance for archaeological field evaluation* (CIfA 2014a) and *Standard and guidance for the collection, documentation, conservation and research of archaeological materials* (CIfA 2014b).

3 Archaeological background

The following archaeological includes extracts of the ECC brief and the Essex Historic Environment Records (EHER) held at Essex County Council, County Hall, Chelmsford, Essex (accessed via http://www.heritagegateway.org.uk).

The proposed development site lies in the southern half of the historic village of Latchingdon. It is located approximately 500m northeast of the Snoreham Hall complex (EHER13596), the site of the now-demolished St Peter's Church and an associated deserted medieval village, and also of the Grade II listed timber-framed Snoreham Hall Farmhouse, built *c* 1570 (NHLE 1110875; EHER38521).

A possible medieval moated site is located *c* 350m to the east, at Red Lyons Farm (EHER7946). It consists of a wide, irregular moat dotted with a small island.

4 Aim

The aim of the archaeological evaluation was to record the extent of any surviving archaeological deposits, and to assess the archaeological potential of the site to allow the ECCHEA to determine if further investigation is required.

5 Results (Figs 2-3)

Six trial-trenches were machine-excavated under the supervision of a CAT archaeologist. Trenches T1 and T2 were 9m long and 1.8m wide, and trenches T3, T4, T5 and T6 were 12m long and 1.8m wide.

The trenches were cut through modern topsoil (L1, c 0.14-0.29m thick) and subsoil (L2, c 0.19-0.25m thick) onto natural (L3, encountered at a depth of 0.36-0.54m below current ground level).

There were no features in trench T1.

Trench 2 (T2): 9m long by 1.8m wide

Ditch F14, which was of mid 12th- to late 14th-century date, was aligned ENE-WSW. The feature extended beyond the limit of excavation (LOE) but its exposed dimensions were 0.64m wide and 0.25m deep.

Trench 3 (T3): 12m long by 1.8m wide

Pit F18, which was of mid 12th- to late 14th-century date, extended beyond the LOE. Its exposed extent was 1.26m wide and 0.33m deep.

Ditch F19, which was also of mid 12th- to late 14th-century date, was oriented NNE-SSW and was 1.09m wide and 0.39m deep.

Trench 4 (T4): 12m long by 1.8m wide

Ditch F16, which was of mid 12th- to late 14th-century date, passed through the centre of the trench on a ENE-WSW alignment and was 0.47m wide and 0.09m deep.

F16 was cut by two NNW-SSE oriented ditches, F13 and F15, which were 0.71m wide and 0.14m deep and 0.73m wide and 0.13m deep, respectively. No dating evidence was recovered from F13 but F15 produced pottery of mid 12th- to late 14th-century date.

A series of pits were also uncovered. Pit F12 cut both F15 and F16, and yielded pottery of 16th-century date. The feature extended beyond the LOE but its exposed extent was 0.56m wide and 0.10m deep.

Pit F11 was situated at the western end of the trench. It dated to the mid 12th to late 14th century. The feature extended beyond the LOE but its exposed dimensions were 0.86m wide and 0.15m deep.

Medieval or post-medieval pit F17 lay at the eastern end of the trench. It too extended beyond the LOE but its exposed extent was 0.35m wide and 0.12m deep.



Photograph 1 T4 trench shot – looking west

Trench 5 (T5): 12m long by 1.8m wide

Pit F7 was uncovered at the northern end of the trench. Detritus visible on the surface of the feature identified it as modern, and so it was not excavated. The feature extended beyond the LOE, but it exposed extent was 5m across. The feature extended into trench T6 to the west, where it was recorded as F4.

Ditch F8 passed through the southern end of the trench on an E-W alignment and was 0.91m wide and 0.14m deep. It yielded no dating evidence but was cut by two postholes, F9 (0.3m wide and 0.21m deep) and F10 (0.28m wide and 0.09m deep), which both produced pottery of 11th- to 13th-century date.

Two pits were also uncovered. Pit F5, which dated to the 11th to the early 13th century, extended beyond the LOE, but its exposed dimensions were 0.74m wide and 0.11m deep.

Undatable pit F6 also extended beyond the LOE but its exposed extent was 0.75m wide and 0.11m deep.



Photograph 2 T5 trench shot - looking north

Trench 6 (T6): 12m long by 1.8m wide

Pit F1 was uncovered at the southern end of the trench. Fragments of CBM on its surface identified the feature as modern and so it was not excavated. The feature extended beyond the LOE but its exposed extent was 5m across.

Pit F3, at the centre of the trench, dated to the 11th to the early 13th century and was 0.66m wide and 0.20m deep.

Undatable pit F2 lay just adjacent to F3. It extended beyond the LOE but its exposed dimensions were 0.75m wide and 0.13m deep.

Modern pit F4 was also uncovered. The feature extended beyond the LOE but its exposed extent was 5m across. An exploratory slot was excavated to a depth of 0.32m. The feature extended into trench T5 to the east, where it was recorded as F7.

6 Finds

6.1 Ceramic finds

by Dr Matthew Loughton

The evaluation uncovered 88 sherds of pottery and ceramic building material (henceforth CBM) with a weight of 1,785g and 0.47 vessels according to the rim EVE (Table 1). The mean sherd weight is 20g. Post-Roman pottery accounts for the majority of this material (Table 1).

| Ceramic material | no. | Weight (g) | MSW (g) | Rim EVE |
|------------------|-----|------------|---------|---------|
| Pottery | 77 | 1,146 | 15 | 0.47 |
| СВМ | 11 | 639 | 58 | |
| Total | 88 | 1,785 | 20 | 0.47 |

Table 1 Details on the main types of ceramics and pottery

Ceramics and pottery was recovered from 15 features although most of this material came from pit F18 and pit F7 (Table 2).

| Cxt | Description | no. | Weight (g) | MSW (g) |
|-----|-------------|-----|------------|---------|
| F2 | Pit | 1 | 21 | 21 |

| | Total | 88 | 1785 | 20 |
|-----|----------|----|------|----|
| F19 | Ditch | 6 | 64 | 11 |
| F18 | Pit | 36 | 882 | 25 |
| F17 | Pit | 6 | 42 | 7 |
| F16 | Ditch | 3 | 23 | 8 |
| F15 | Ditch | 2 | 52 | 26 |
| F14 | Ditch | 3 | 13 | 4 |
| F12 | Pit | 4 | 45 | 11 |
| F11 | Pit | 2 | 39 | 20 |
| F10 | Posthole | 1 | 4 | 4 |
| F9 | Posthole | 3 | 58 | 19 |
| F7 | Pit | 13 | 344 | 26 |
| F5 | Pit | 1 | 15 | 15 |
| F4 | Pit | 6 | 179 | 30 |
| F3 | Pit | 1 | 4 | 4 |

 Table 2 Quantities of pottery and CBM by features and layers

Post-Roman pottery

Post-Roman pottery was recorded according to the fabric groups from *CAR* **7** (2000) while the number of vessels was determined by rim EVE (estimated vessel equivalent) (Table 3). There were 77 sherds of post-Roman pottery with a weight of just over 1 kg and 0.47 vessels (Table 4). This material was recovered from 13 features although most of the post-Roman pottery came from pit F18 and pit F7 (Table 5).

| Fabric code | Fabric description | Fabric date range guide |
|-------------|---------------------------------------|--------------------------|
| F13 | Early medieval sandy wares | 11th-early 13th century |
| F20 | Medieval sandy greywares | c 1150-1375/1400 |
| F40 | Post-medieval red earthenwares | c 1500-19th/20th century |
| F45M | Modern English stoneware | 19th-20th century |
| F48B | English porcelain | 19th-20th century |
| F48D | Staffordshire-type white earthenwares | 19th-20th century |
| F48E | Yellow ware | 19th-20th century |
| F48X | Miscellaneous earthenwares | 19th-20th century |

 Table 3 Post-Roman pottery fabrics recorded

| Fabric Group | Fabric description | no. | weight (g) | MSW (g) | EVE |
|--------------|---------------------------------------|-----|------------|---------|------|
| F13 | Early medieval sandy wares | 27 | 290 | 11 | 0.00 |
| F20 | Medieval sandy greywares | 32 | 369 | 12 | 0.31 |
| F40 | Post-medieval red earthenwares | 6 | 146 | 24 | 0.00 |
| F45M | Modern English stoneware | 3 | 187 | 62 | 0.00 |
| F48B | English porcelain | 1 | 3 | 3 | 0.00 |
| F48D | Staffordshire-type white earthenwares | 3 | 106 | 35 | 0.05 |
| F48E | Yellow ware | 2 | 32 | 16 | 0.11 |
| F48X | Miscellaneous earthenwares | 3 | 13 | 4 | 0.00 |
| | Total | 77 | 1146 | 15 | 0.47 |

 Table 4
 Details on the post-Roman pottery

| Cxt | Description | no. | Weight (g) | MSW (g) | EVE |
|-----|-------------|-----|------------|---------|------|
| F3 | Pit | 1 | 4 | 4 | 0.00 |
| F4 | Pit | 5 | 131 | 26 | 0.00 |
| F5 | Pit | 1 | 15 | 15 | 0.00 |
| F7 | Pit | 12 | 341 | 28 | 0.16 |
| F9 | Posthole | 2 | 12 | 6 | 0.00 |
| F10 | Posthole | 1 | 4 | 4 | 0.00 |
| F11 | Pit | 2 | 39 | 20 | 0.07 |
| F12 | Pit | 4 | 45 | 11 | 0.00 |
| F14 | Ditch | 3 | 13 | 4 | 0.00 |
| F15 | Ditch | 2 | 52 | 26 | 0.00 |

| F16 | Ditch | 3 | 23 | 8 | 0.06 |
|-----|-------|----|------|----|------|
| F18 | Pit | 35 | 403 | 12 | 0.18 |
| F19 | Ditch | 6 | 64 | 11 | 0.00 |
| | Total | 77 | 1146 | 15 | 0.47 |

Table 5 Quantities of post-Roman pottery by features

The majority of the post-Roman pottery consists of sherds of early medieval sandy wares (fabric F13) and medieval sandy greywares (fabric F20) (Table 4) which date from the 11th to the 14th century. These sherds were recovered from the following features: F3, F5, F9, F10, F11, F12, F14, F15, F16, F18, and F19. Cooking pots in fabric 20 (medieval sandy greywares) were recovered from pit F11, ditch F16 and pit F18, while a jug handle with stab decoration (*CAR* **7** 2000, 102-103 figs. 64-65) in medieval sandy greyware (fabric F20) was recovered from ditch F19. Six sherds of post-medieval red earthenwares (fabric F40) with a weight of 145g were recovered from pit F4 and pit F12. Finally, there was a small quantity of 19th-20th century pottery (fabrics F45M, F48B, F48D, F48E, F48X) which all came from pit F7. Diagnostic sherds included a large bowl (EVE: 0.11) in Yellow ware (F48E) and a modern English stoneware bottle (fabric F45M) stamped MALL[on the shoulder.

Ceramic building material (CBM)

The CBM consisted of 11 sherds with a weight of 639g (Table 6) which was recovered from six features (Table 7). Medieval/post-medieval peg-tile accounts for most of the CBM (Table 6) and was recovered from pit F4, posthole F9 and pit F17. A large fragment of Roman brick (479g) was recovered from pit F18.

| CBM code | CBM type | no. | Weight (g) | MSW (g) | |
|------------|-------------|-----|------------|---------|--|
| Roman | | | | | |
| RB | Roman brick | 1 | 479 | 479 | |
| Post-Roman | | | | | |
| BR | Brick | 1 | 24 | 24 | |
| PT | Peg-tile | 8 | 136 | 17 | |
| Undated | • | | | | |
| | Baked clay | 1 | 21 | 21 | |
| | Total | 11 | 639 | 58 | |

Table 6 Building material by period and type

| Cxt | Description | no. | Weight (g) | MSW (g) |
|-----|-------------|-----|------------|---------|
| F2 | Pit | 1 | 21 | 21 |
| F4 | Pit | 1 | 48 | 48 |
| F7 | Pit | 1 | 3 | 3 |
| F9 | Post hole | 1 | 46 | 46 |
| F17 | Pit | 6 | 42 | 7 |
| F18 | Pit | 1 | 479 | 479 |
| | Total | 11 | 639 | 58 |

Table 7 Quantities of CBM by features and layers

Stone Building Material

One piece of roofing slate with a weight of 72g was recovered from pit F7.

Conclusion

Table 8 summarizes the dating evidence for the features and layers which produced dateable ceramic finds. The majority of features date from the 11th to the end of the 13th century while pits F4 and F12 date to the post-medieval period. Finally, pit F7 is modern.

| Cxt | Feature type | Post-Roman | СВМ | Overall date approx. |
|-----|--------------------|-------------------|-------|----------------------|
| F3 | Pit | F13 | - | 11th-early 13th |
| | | | | century |
| F4 | Pit | F40 | PT | 19th-20th century |
| F5 | Pit | F13 | - | 11th-early 13th |
| | | | | century |
| F7 | Pit | F45M | BR | 19th-20th century |
| | | F48B | SLATE | |
| | | F48D (Large jar) | | |
| | | F48E (Large bowl) | | |
| | | F48X | | |
| F9 | Posthole | F13 | PT | 11th-13th century |
| F10 | Posthole | F13 | - | 11th-early 13th |
| | | | | century |
| F11 | Pit | F20 (Cooking pot) | - | c 1150-1375/1400 |
| F12 | Pit | F13 | - | c 1500-1600 |
| | | F20 | | |
| | | F40 | | |
| F14 | Ditch | F13 | - | c 1150-1375/1400 |
| | | F20 | | |
| F15 | Ditch | F13 | - | c 1150-1375/1400 |
| | | F20 | | |
| F16 | Ditch | F20 (Cooking pot) | - | c 1150-1375/1400 |
| F17 | Pit/ditch terminus | - | PT | Medieval / post- |
| | | | | medieval |
| F18 | Pit | F13 | RB | c 1150-1375/1400 |
| | | F20 (Cooking pot) | | |
| F19 | Ditch | F13 | - | c 1150-1375/1400 |
| | | F20 (Jug) | | |

Table 8 Approximate dates for the individual features and layers

6.2 Miscellaneous finds

by Laura Pooley

A small unidentifiable fragment of iron was recovered from ditch F15 (finds no. 14). At 29.9mm by 21.4mm and 4.8mm thick, and weighing 3.5g, it has no distinguishing features.

A small piece of charcoal (1.8g) also came from ditch F16 (finds no. 15).

7 Conclusion

Nineteen features were uncovered during evaluation at this site: eleven pits, six ditches and two postholes. These remains were uncovered across the site but were most concentrated in the central and western sections. They evidenced activity at the site broadly divided into three phases: the medieval period, the post-medieval period and the modern period.

The majority of features excavated had their origins in the medieval period, and indicated domestic and agricultural activity at the site during these years. Within the western part of the site, a number of features dating to the 11th-13th century were excavated, including two postholes, suggesting that at least one posted structure stood here during this period. Within the central and eastern sections of the site, several features dating from the mid 12th to the late 14th century were uncovered, some of which yielded sherds of cooking pots and jugs. It is unclear, however, whether these are representative of a phase of activity distinct from that evidenced by the aforementioned remains to the west, or whether these remains all derive from a single phase. It is possible that this activity is associated with that at the Snoreham Hall complex, the site of a deserted medieval village which lies 500m to the southwest. A number of the medieval ditches stand at right-angles to the Burnham Road to the north, while another runs roughly parallel to it. It may be, therefore, that the road also dates to this period, although further investigation may be required to confirm this.

Sparse remains dating to the post-medieval period were also recorded, comprising of a pit dating to the 16th century. A further pit yielded several fragments of peg-tile, placing its origins in the medieval or post-medieval period. It is possible, therefore, that this feature may form part of the earlier phase of activity described above.

Pits F4 (T6) and F7 (T5), within the western part of the site, clearly form one large pit, possibly a quarry pit. This feature produced evidence dating it to the modern period.

8 Acknowledgements

CAT thanks Pete Wells and Woodhill Estates Ltd for commissioning and funding the work. The project was managed by C Lister, fieldwork was carried out by N Rayner with S Carter, N Pryke and M Perou. Figures are by C Lister and S Carter. The project was monitored for ECCPS by Maria Medlycott.

9 References

Note: all CAT reports, except for DBAs, are available online in PDF format at http://cat.essex.ac.uk

| Brown, D Brown, N & Glazenbrook, J | 2011 (2nd ed.) 2000 | Archaeological Archives: A guide to best practice in creation, compilation,transfer and curation Research and Archaeology: a frame work for the Eastern Counties 2 Research agenda and strategy, East Anglian Archaeological, occasional papers 8 (EAA 8) |
|--|---------------------------|---|
| CAR 7 | 2000 | Colchester Archaeological Report 7: Post-Roman pottery from excavations in Colchester, 1971-85, by J Cotter |
| CAT CAT | 2020 2021 | Health & Safety Policy Written Scheme of Investigation (WSI) for trial-trenching and excavation on land to the northwest of Springwood, Rectory Lane, Latchingdon, Essex, CM3 6HB |
| CIfA | 2014a | Standard and Guidance for archaeological evaluation, updated Oct 2020 |
| CIfA | 2014b | Standard and guidance for the collection, documentation, conservation and research of archaeological materials, updated Oct 2020 |
| ClfA | 2014c | Code of Conduct, revised Oct 2019 |
| ECCPS | 2018 | Brief for archaeological trial-trenching and excavation at land rear of Springwood, Rectory Lane, Latchingdon, by M Medlycott |
| Gurney, D | 2003 | Standards for field archaeology in the East of England. East Anglian Archaeology Occasional Papers 14 (EAA 14) |
| Historic England (HE) | 2015 | Management of Research Projects in the Historic Environment (MoRPHE) |
| Medlycott, M | 2011 | Research and archaeology revisited: A revised framework for the East of England. East Anglian Archaeology Occasional Papers 24 (EAA 24) |
| MHCLG | 2019 | National Planning Policy Framework. Ministry of Housing, Communities and Local Government. |

10 Abbreviations and glossary

CAT Colchester Archaeological Trust
CBM ceramic building material, ie brick/tile
ClfA Chartered Institute for Archaeologists

context specific location of finds on an archaeological site

ECC Essex County Council

ECCHEA Essex County Council Historic Environment Advisor

ECCPS Essex County Council Place Services EHER Essex Historic Environment Record

feature (F) an identifiable thing like a pit, a wall, a drain: can contain 'contexts'

layer (L) distinct or distinguishable deposit (layer) of material

medieval period from AD 1066 to c 1500 modern period from c AD 1800 to the present

natural geological deposit undisturbed by human activity

NGR National Grid Reference

OASIS Online AccesS to the Index of Archaeological InvestigationS,

http://oasis.ac.uk/pages/wiki/Main

peg-tile rectangular thin tile with peg-hole(s) used mainly for roofing, first appeared c

AD1200 and continued in use to present day, but commonly post-medieval to

modern

post-medieval from c AD 1500 to c 1800

residual something out of its original context, eg a Roman coin in a modern pit

Roman the period from AD 43 to c AD 410

section (abbreviation sx or Sx) vertical slice through feature/s or layer/s

wsi written scheme of investigation

11 Contents of archive

Finds: part of one box (pottery)

Paper record

One A4 document wallet containing:

The report (CAT Report 1633)

ECC evaluation brief, CAT written scheme of investigation

Original site record (trench sheet, sections)

Site digital photos and log

Inked sections

Digital record

The report (CAT Report 1633)

ECC evaluation brief, CAT written scheme of investigation

Site digital photographs, thumbnails and log

Graphic files Survey data

12 Archive deposition

The paper and digital archive is currently held by the Colchester Archaeological Trust at Roman Circus House, Roman Circus Walk, Colchester, Essex CO2 7GZ, but will be permanently deposited with Colchester Museum under accession code COLEM: 2018.73

© Colchester Archaeological Trust 2021

Distribution list:

Pete Wells, Woodhill Estates Ltd ECC Place Services Historic Environment Advisor Essex Historic Environment Record, Essex County Council



Colchester Archaeological Trust

Roman Circus House, Roman Circus Walk, Colchester, Essex, CO2 7GZ

tel.: 01206 501785 email: eh2@catuk.org

Checked by: Philip Crummy Date: 16.02.2021

Appendix 1 Context list¹

| Context Number | Trench number | Finds Number | Feature / layer type | Description | Date |
|-------------------|---------------|-----------------|----------------------|---|----------------------------------|
| L1 | All | - | Topsoil | Soft, moist dark grey/brown clayey-loam | Modern |
| L2 | All | - | Subsoil | Firm, wet medium grey/brown silty-clay | Undatable |
| L3 | All | - | Natural | Firm, moist/wet medium yellow/grey/brown clay | Post-glacial |
| | | 1 | I | 1 | I |
| F1 | Т6 | - | Pit | Soft, wet dark grey/brown silty-clay | Modern |
| F2 | T6 | 1 | Pit | Firm, moist dark grey/brown silty-clay with CBM flecks | Undatable |
| F3 | T6 | 2 | Pit | Firm, wet grey/brown silty-clay | 11th to early 13th century |
| F4 | Т6 | 3 | Pit | Firm, wet medium grey/brown silty-clay with charcoal and CBM flecks and frequent stones | 19th/20th century |
| F5 | T5 | 5 | Pit | Firm, moist dark brown clay | 11th to early 13th century |
| F6 | T5 | - | Pit | Firm, moist medium grey/brown clay | Undatable |
| F7 | T5 | 6 | Pit | Soft, moist medium yellow/grey/brown sandy-clayey-loam with charcoal, oyster shell and CBM flecks | 19th/20th century |
| F8 | T5 | - | Ditch | Dark grey/brown silty-clay | Undatable |
| F9 | T5 | 7 | Posthole | Dark brown silty-clay | 11th to 13th century |
| F10 | T5 | 8 | Posthole | Soft, moist medium grey/brown silty-clay | 11th to early 13th century |
| F11 | T4 | 4 | Pit | Firm, wet light grey silty-clay with charcoal flecks | Mid 12th to late 14th century |
| F12 | T4 | 10 | Pit | Friable, moist medium grey/brown clay | 16th century |
| F13 | T4 | 9 | Ditch | Firm, wet light grey/brown silty-clay with charcoal flecks | Undatable |
| F14 | T2 | 11 | Ditch | Soft, moist medium yellow/grey/brown silty-clay with charcoal flecks and 1% stones | Mid 12th to late 14th century |
| F15 | T4 | 13, 14 | Ditch | Firm, moist medium brown silty clay with charcoal flecks, brick flecks | Mid 12th to late 14th century |
| F16 | T4 | 15 | Ditch | Firm, moist medium grey/brown silty- clay with charcoal flecks | Mid 12th to late 14th century |
| F17 | T4 | 12 | Pit | Soft, moist dark grey/brown silty-clay | Medieval / post-medieval |
| F18 | Т3 | 16 | Pit | Soft, moist medium yellow/grey/brown silty-clay with charcoal flecks and 1% stones | Mid 12th to late 14th century |
| F19 | Т3 | 17 | Ditch | Soft, moist medium yellow/grey/brown silty-clay with charcoal flecks and 1% stones | Mid 12th to late 14th century |

¹ Some sherds of pottery were recovered from ditch F13 but were misplaced.

Appendix 2 Pottery list

| App | opendix 2 Pottery list | | | | | | | | | | | | | | | | | | | | | | | | | | | | | | | |
|-------|------------------------|------|----|----|-----|------|---------|--------|--------|------|-------|----------|----------|-----|---------|-----------|---------|---------|------|----------|----------|------|----------|-------|-------------|------------|----------|-------------|------|-------|--|--------------------------|
| | | no. | | | | | Discard | | e e | 9 | d u | Graf Pre | Graf Pos | | 2 2 | . - | rifred | Residue | ted | A braded | <u>=</u> | × | air h | . | D isc d iar | Po lish in | <u>်</u> | | | - | | |
| Cxt | Feature type | Find | TR | NR | GR. | MSW |) is c | R Ë | Handle | Base | Stamp | Graf | G raf | E . | Ditting | Burn | Overifr | S es | Grit | A br | Modif | Mark | R ep air | H O E | osio | | Fabric | Typology | EVE | D ian | C o mment s | Date |
| F003 | PIT | _ | | 1 | 4 | 4 | 1 | | | | - | Ť | | | | , | | | Ť | | | | | | T | 1 | F13 | 1 | | | | 11th-early 13th century |
| F004 | PIT | 3 | | 4 | 95 | 24 | × | | | | | | | | | | | | | | | | | | | | F40 | | | | | c.1500-19th/20th century |
| F004 | PIT | 3 | | 1 | 36 | 36 | × | | | | | | | | | | | | | × | | | | | | | F40 | | | | | c.1500-19th/20th century |
| F005 | PIT | 5 | 5 | 1 | 15 | 15 | | 0 | 0 | 1 | | | | | × | | | | | | | | | | | | F13 | | | | | 11th-early 13th century |
| F007 | PIT | 6 | 5 | 1 | 31 | 31 | | | | | × | | | | | | | | | | | | | | | | F45M | | | | STAMP: MALL[| 19TH-20TH CENTURY |
| F007 | PIT | 6 | 5 | 3 | 106 | 35 | | 1 | 0 | 0 | | | | | | | | | | | | | | | | | F48D | LARGE JAR | 0.05 | 280 | | 19TH-20TH CENTURY |
| F007 | PIT | 6 | 5 | 2 | 156 | 78 | × | | | | | | | | | | | | | | | | | | | | F45M | | | | | 19TH-20TH CENTURY |
| F007 | PIT | 6 | 5 | 3 | 13 | 4 | | | | | | | | | | | | | | | | | | | | | F48X | | | | ? | 19TH-20TH CENTURY |
| F007 | PIT | 6 | 5 | 2 | 32 | 16 | | 1 | 0 | 0 | | | | | | | | | | | | | | | | | F48E | LARGE BOWL | 0.11 | 210 | | 19TH-20TH CENTURY |
| F007 | PIT | 6 | 5 | 1 | 3 | 3 | × | | | | | | | | | > | Υ . | | | | | | | | | | F48B | | | | | 19TH-20TH CENTURY |
| F009 | POST HOLE | 7 | | 1 | 9 | 9 | | | | | | | | | × | | | | | | | | | | | | F13 | | | | | 11th-early 13th century |
| F009 | POST HOLE | 7 | | 1 | 3 | 3 | | | | | | | | | |) | Υ . | | | | | | | | | | F13 | | | | | 11th-early 13th century |
| F0 10 | POST HOLE | 8 | 5 | 1 | 4 | 4 | | | | | | | | | | | | | | | | | | | | | F13 | | | | | 11th-early 13th century |
| F0 11 | PIT | 4 | | 2 | 39 | 20 | | 1 | 0 | 0 | | | | | | | | | | | | | | | | | F20 | COOKING POT | 0.07 | 260 | | c.1150-1375/1400 |
| F0 12 | PIT | 10 | 4 | 1 | 15 | 15 | × | | | | | | | | | | | | | | | | | | | | F40 | | | | | c.1500-19th/20th century |
| F0 12 | PIT | 10 | 4 | 1 | 7 | 7 | × | | | | | | | | | | | | | | | | | | | | F13 | | | | | 11th-early 13th century |
| F0 12 | PIT | 10 | 4 | 1 | 19 | 19 | | 0 | 0 | - 1 | | | | | | | | | | | | | | | | | F13 | | | | | 11th-early 13th century |
| F0 12 | PIT | 10 | 4 | 1 | 4 | 4 | | | | | | | | | | | | | | | | | | | | | F20 | | | | | c.1150-1375/1400 |
| F0 14 | DITCH | 11 | | 1 | 2 | 2 | | | | | | | | | | | | | | | | | | | | | F20 | | | | | c.1150-1375/1400 |
| F0 14 | DITCH | 11 | | 1 | 8 | 8 | | 0 | 0 | 1 | | | | | | > | < | | | | | | | | | | F13 | | | | | 11th-early 13th century |
| F0 14 | DITCH | 11 | | 1 | 3 | 3 | | | | | | | | | × | | | | | | | | | | | | F13 | | | | | 11th-early 13th century |
| F0 15 | LINEAR | 13 | | 1 | 48 | 48 | | | | | | | | | | | | | | | | | | | | | F20 | | | | ? | c.1150-1375/1400 |
| F0 15 | LINEAR | 13 | | 1 | 4 | 4 | | | | | | | | | | | | | | | | | | | | | F13 | | | | | 11th-early 13th century |
| F0 16 | DITCH | 15 | | 1 | 6 | 6 | | | | | | | | | × | | | | | | | | | | | | F20 | | | | | c.1150-1375/1400 |
| F0 16 | DITCH | 15 | | 1 | 11 | 11 | | 1 | 0 | 0 | | | | | | | | | | | | | | | | | F20 | COOKING POT | 0.06 | 210 | | c.1150-1375/1400 |
| F0 16 | DITCH | 15 | | 1 | 6 | 6 | | | | | | | | | | | | | | | | | | | | | F20 | | | | | c.1150-1375/1400 |
| F0 18 | PIT | 16 | | 17 | 160 | 9 | | | | | | | | | | | | | | | | | | | | | F20 | | | | | c.1150-1375/1400 |
| F0 18 | PIT | 16 | | 4 | 28 | 7 | | | | | | | | | | | | | | | | | | | | | F13 | | | | | 11th-early 13th century |
| F0 18 | PIT | 16 | | 1 | 43 | 43 | | 0 | 0 | - 1 | | | | | × | | | | | | | | | | | | F13 | | | | | 11th-early 13th century |
| F0 18 | PIT | 16 | | 2 | 9 | 5 | | | | | | | | | × | | | | | | | | | | | | F20 | | | | | c.1150-1375/1400 |
| F0 18 | PIT | 16 | | 2 | 45 | 22.5 | | 1 | 0 | 0 | | | | | × | | | | | | | | | | | | F20 | COOKING POT | 0.15 | 220 | | c.1150-1375/1400 |
| F0 18 | PIT | 16 | | 1 | 8 | 8 | | 0 | 0 | 1 | | | | | × | | | | | | | | | | | | F20 | | | | | c.1150-1375/1400 |
| F0 18 | PIT | 16 | | 2 | 70 | 35 | | 0 | 0 | 1 | | | | | | | | | | | | | | | | | F13 | | | | | 11th-early 13th century |
| F0 18 | PIT | 16 | | 5 | 34 | 6.8 | | | | | | | | | × |) | < | | | | | | | | | | F13 | | | | | 11th-early 13th century |
| F0 18 | PIT | 16 | | 1 | 6 | 6 | | 1 | 0 | 0 | | | | | | | | | | | | | | | | | F20 | COOKING POT | 0.03 | 200 | | c.1150-1375/1400 |
| F0 19 | DITCH | 17 | | 4 | 36 | 9 | | | | | | | | | × |) | < | | | | | | | | | | F13 | | | | | 11th-early 13th century |
| F0 19 | DITCH | 17 | | 1 | 3 | 3 | | | | | | | | | |) | < | | | | | | | | | | F13 | | | | | 11th-early 13th century |
| F0 19 | DITCH | 17 | | 1 | 25 | 25 | | О | 1 | 0 | | | | | | > | < | | | | | | | | | | F20 | JUG | | | HANDLE WITH STAB IMPS, FABRIC LIKE F13 | c.1150-1375/1400 |

Appendix 3 CBM list

| Cxt | | Find no. | Trench | NR | GR. | мsw | Discard | T ypo lo gy | FL CORN. | MNI | FL H. | FL W. | FL TH. | LCA | LCA L. | UCA | UCA L. | Stamp | Sign. | Graf PF | Ф | Scored | Comb. | Roller | Circ. Vt. | Rect. Vt. | PH R | PH SQ | 2 Phs | Blind | ا ا | DK. | Ë | Burnt | Overfired | Abraded | Modif. | Date |
|-------|-----------|----------|--------|----|-----|-----|---------|-------------|----------|-----|-------|-------|--------|-----|--------|-----|--------|-------|-------|---------|---|--------|-------|--------|-----------|-----------|------|-------|-------|-------|--------|-----|---|-------|-----------|---------|--------|------------------------|
| F002 | PIT | 1 | 6 | 1 | 21 | 21 | х | Baked clay | | 0 | | | | | | | | | | | | | | | | | | | | | | | | | | | | ? |
| F004 | PIT | 3 | | 1 | 48 | 48 | х | PT | | 0 | | | | | | | | | | | | | | | | | | | | | | | | | | | | MEDIEVAL-POST MEDIEVAL |
| F007 | PIT | 6 | 5 | 1 | 3 | 3 | х | BR | | 0 | | | | | | | | | | | | | | | | | | | | | | | | | | | | 19TH-20TH CENTURY |
| F009 | POST HOLE | 7 | | 1 | 46 | 46 | х | PT | | 0 | | | | | | | | | | | Т | | | | | | | | | | | | | | | | | MEDIEVAL-POST MEDIEVAL |
| F017 | PIT | 12 | | 6 | 42 | 7 | х | PT | | 0 | | | | | | | | | | | Т | | | | | | | | | | | | | | | | | MEDIEVAL-POST MEDIEVAL |
| F0 18 | PIT | 16 | | 1 | 479 | 479 | Х | RB | | 0 | | | | | | | | | | | | | | | | | | | | | | | | | | | | ROMAN |

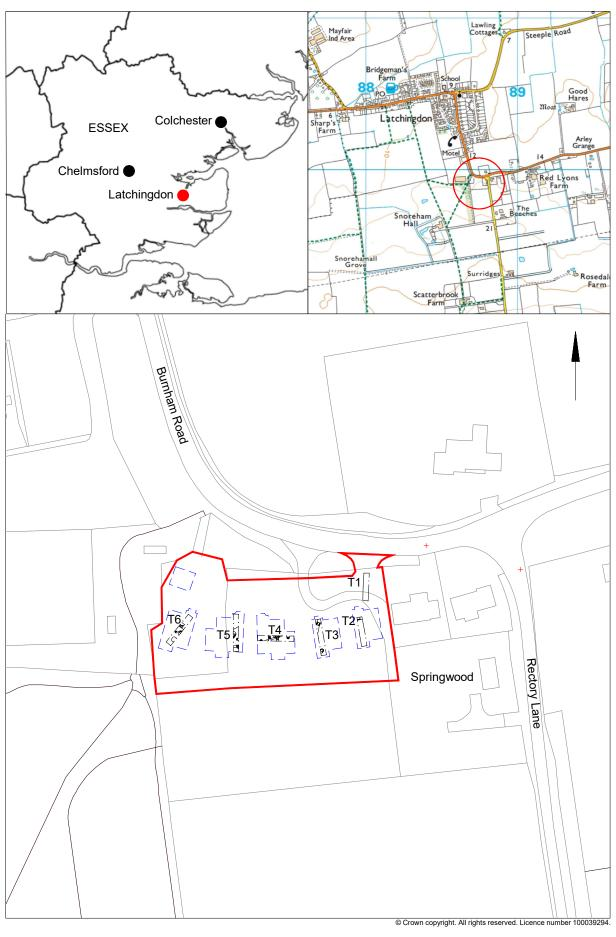


Fig 1 Site location and trench layout in relation to proposed development (dashed blue lines).

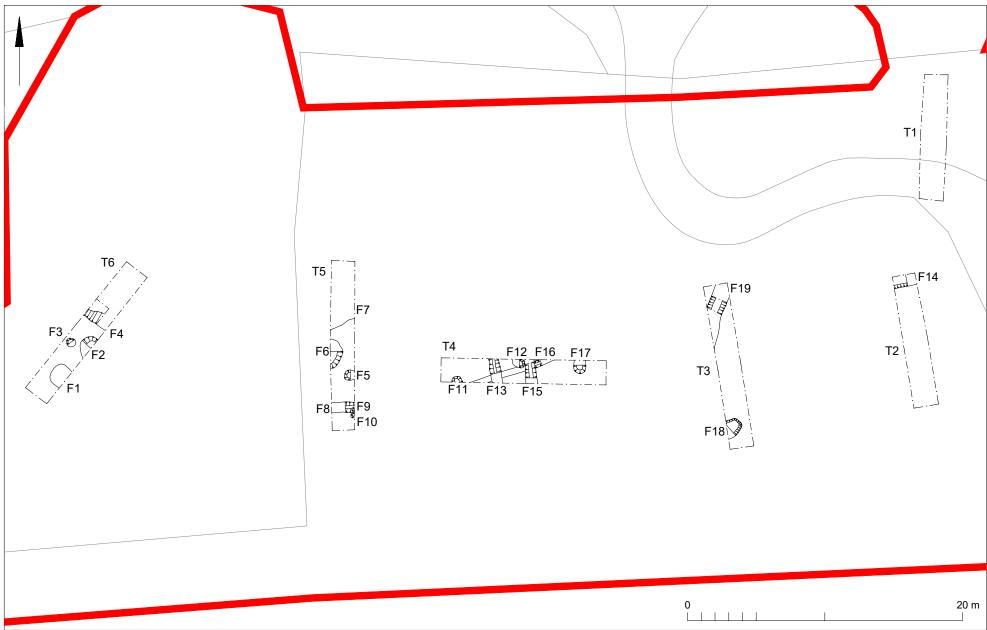


Fig 2 Results.

© Crown copyright. All rights reserved. Licence number 100039294.

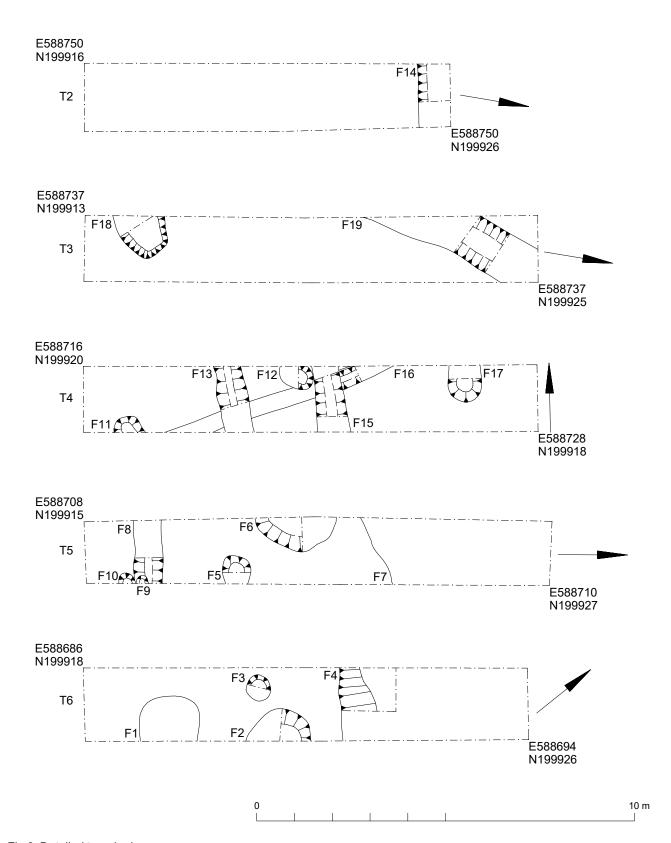


Fig 3 Detailed trench plans.

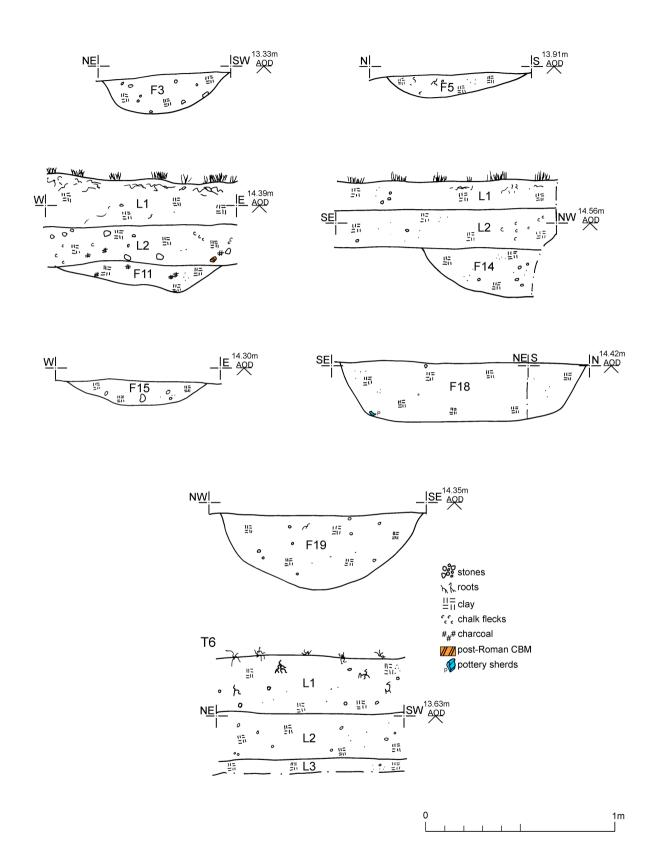


Fig 4 Feature and representative sections.

OASIS DATA COLLECTION FORM: England

List of Projects | Manage Projects | Search Projects | New project | Change your details | HER coverage | Change country | Log out

Printable version

OASIS ID: colchest3-326229

Project details

Project name Archaeological trial-trenching and excavation at land rear to Springwood, Rectory Lane,

Latchingdon, CM3 6HB

Short description of the project

An archaeological evaluation (six trial-trenches) was carried out on land northwest of Springwood, Rectory Lane, Latchingdon, Essex, in advance of the construction of five new dwellings with associated groundworks, landscaping and a new access road. The site lies to the northeast of the Snoreham Hall complex, site of a now-demolished church and a deserted medieval village. Nineteen features - eleven pits, six ditches and two postholes - were recorded. The predominating remains were a series of pits and ditches dating to the medieval period, indicating that this was a site of domestic and agricultural activity during these years, possibly related to the settlement at Snoreham Hall. A medieval or post-medieval pit, a post-medieval pit, and a large modern quarry pit were

also uncovered.

Project dates Start: 27-01-2021 End: 27-01-2021

Previous/future

work

codes

No / Not known

Any associated project reference

18/8b - Contracting Unit No.

Any associated project reference codes

COLEM: 2018.73 - Museum accession ID

Any associated project reference codes

LAS18 - Sitecode

Any associated project reference codes

colchest3-326229 - OASIS form ID

Type of project Field evaluation

Site status None

Current Land use Vacant Land 2 - Vacant land not previously developed

Monument type PIT Modern

Monument type PIT Uncertain

Monument type PIT Medieval

Monument type DITCH Uncertain

Monument type POSTHOLE Medieval

Monument type PIT Post Medieval

Monument type DITCH Medieval

Significant Finds POTTERY Medieval

Significant Finds POTTERY Post Medieval

Significant Finds **POTTERY Modern**

Significant Finds **CBM Roman** Significant Finds **CBM Medieval**

Significant Finds **CBM Post Medieval** Significant Finds **SLATE Uncertain**

Significant Finds **BAKED CLAY Uncertain** Significant Finds IRON OBJECT Uncertain Significant Finds CHARCOAL Uncertain Methods &

techniques

"Sample Trenches"

Development type Urban residential (e.g. flats, houses, etc.)

Prompt Planning condition

Project location

Country England

ESSEX MALDON LATCHINGDON Land to the North-West of Springwood Site location

Postcode CM3 6HB Study area 0.2 Hectares

Site coordinates TQ 88731 99938 51.665943328772 0.72939459784 51 39 57 N 000 43 45 E Point

Height OD / Depth Min: 13.4m Max: 14.42m

Project creators

Name of Organisation Colchester Archaeological Trust

Project brief originator

HEM Team Officer, ECC

Project design originator

Sarah Carter

Project

Chris Lister

director/manager

Project supervisor Nigel Rayner

Type of sponsor/funding

body

Developer

Project archives

Physical Archive recipient

Colchester Museum

Physical Archive

COLEM: 2018.73

Physical Contents "Ceramics"

Digital Archive recipient

Colchester Museum

Digital Archive ID COLEM: 2018.73

Digital Media available

"Images raster / digital photography", "Survey", "Text"

Paper Archive

recipient

Colchester Museum

COLEM: 2018.73 Paper Archive ID

Paper Media available

"Context sheet","Miscellaneous Material","Photograph","Report","Section"

Project bibliography 1

Grey literature (unpublished document/manuscript)

Publication type

Title Archaeological evaluation on land northwest of Springwood, High Street, Rectory Lane,

Latchingdon, Essex, CM3 6HB: January 2021

Author(s)/Editor(s) Hicks, E.

Other

CAT Report 1633

bibliographic details

Date 2021

Issuer or publisher

Colchester Archaeological Trust

Place of issue or

publication

Colchester

Description A4 loose-leaf brass-stapled

URL http://cat.essex.ac.uk

Entered by Dr Elliott Hicks (eh2@catuk.org)

Entered on 17 February 2021

OASIS:

Please e-mail Historic England for OASIS help and advice © ADS 1996-2012 Created by Jo Gilham and Jen Mitcham, email Last modified Wednesday 9 May 2012 Cite only: http://www.oasis.ac.uk/form/print.cfm?id=415552 for this page

Cookies Privacy Policy