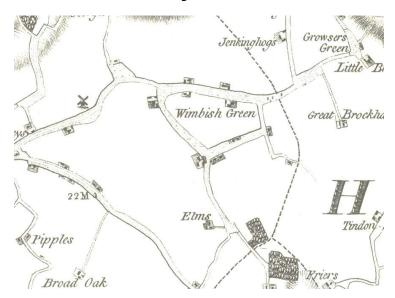
# Archaeological evaluation on land opposite The Drove, Lower Green Lane, Wimbish, Essex, CB10 2XH

# **July 2020**



## by Dr Elliott Hicks

figures by Chris Lister, Ben Holloway and Emma Holloway

fieldwork by Ben Holloway with Ziya Eksen and Matthew Perou

# commissioned by Peter Purkiss on behalf of Guillermo Marquez

NGR: TL 60224 34880 (centre)
Planning ref.: UTT/20/0868/DFO
CAT project ref.: 20/06g

ECC code: DLGW20

Saffron Walden Museum accession code: SAFWM: 2020.54 OASIS ref.: colchest3-397073



**Colchester Archaeological Trust** 

Roman Circus House, Roman Circus Walk, Colchester, Essex, CO2 7GZ

tel.: 01206 501785 email: <u>eh2@catuk.org</u>

CAT Report 1574 August 2020

## Contents

_		
1	Summary	1
2	Introduction	1
3	Archaeological background	1
4	Aim	2
5	Results	2
6	Finds	3
	Conclusion	4
8	Acknowledgements	4
9	References	4
10	Abbreviations and glossary	4
11	Contents of archive	5
12	Archive deposition	5
Figures		
(1/	SIS cummary cheet	

OASIS summary sheet

## List of photographs, maps and figures

Cover: extract from Chapman and André's map of Essex, 1777

Photograph 1 Photograph 2		T1 trench shot, looking southeast T2 trench shot, looking south	3
Мар 1		of the 1880 6-inch OS map of England and Wales g site location	2
Fig 1 Fig 2 Fig 3	2 Evaluation results		

## 1 Summary

An archaeological evaluation (three trial-trenches) was carried out on land opposite The Drove, Lower Green Lane, Wimbish, Essex, in advance of the construction of a cottage-style dwelling with detached cartlodge. The site lies within a possible medieval moated settlement. Despite being located in an archaeologically-sensitive area, however, only a post-medieval or modern ditch or pit and a modern pit were uncovered.

#### 2 Introduction (Fig 1)

This is the report for an archaeological evaluation by trial-trenching on land opposite The Drove, Lower Green Lane, Wimbish, Essex which was carried out on 14th July 2020. The work was commissioned by Peter Purkiss on behalf of Guillermo Marquez in advance of the construction of a cottage-style dwelling with detached cartlodge, and was undertaken by Colchester Archaeological Trust (CAT).

In response to consultation with Essex County Council Place Services (ECCPS), Historic Environment Advisor Katie Lee-Smith advised that in order to establish the archaeological implications of this application, the applicant should be required to commission a scheme of archaeological investigation in accordance with the *National Planning Policy Framework* (MHCLG 2019).

All archaeological work was carried out in accordance with a *Brief for Trial Trenching and Excavation*, detailing the required archaeological work, written by Katie Lee-Smith (ECCPS 2020), and a written scheme of investigation (WSI) prepared by CAT in response to the brief and agreed with ECCPS (CAT 2020).

In addition to the brief and WSI, all fieldwork and reporting was done in accordance with English Heritage's *Management of Research Projects in the Historic Environment (MoRPHE)* (English Heritage 2006), and with *Standards for field archaeology in the East of England* (EAA **14** and **24**). This report mirrors standards and practices contained in the Institute for Archaeologists' *Standard and guidance for archaeological field evaluation* (CIfA 2014a) and *Standard and guidance for the collection, documentation, conservation and research of archaeological materials* (CIfA 2014b).

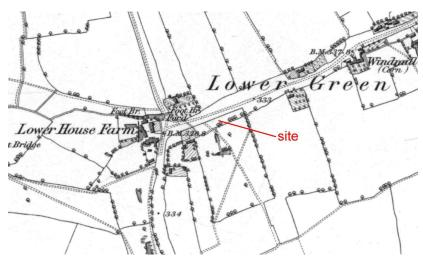
#### 3 Archaeological background

The following archaeological background draws on the Essex Historic Environment Record (EHER) held at Essex County Council, County Hall, Chelmsford, Essex.

The site abuts a protected lane which appears to be an old access route to the farm which lies to the west. Historical cartographic evidence indicates that the boundaries of the site correspond to an older boundary defined by four ponds, which is depicted on the first edition Ordnance Survey map of the area. It is possible these ponds, with their rectangular arrangement around the site, are the remains of a moated site (see Map 1 below). It is therefore possible that archaeological remains lie within the development area, and these may provide some indication of the original site of the nearby farmstead and of land use during the medieval period.

The site lies adjacent to a small settlement of dwellings and other buildings arranged around a central green. The adjoining property to the southwest, Stock Cottage, dates to the 17th or 18th century (EHER 36979). Lower House Farm, to the west, dates to the 16th or 17th century (EHER 36977).

During the Second World War, an emergency landing strip associated with RAF Great Sampford, was located directly opposite the site. It was used during the war by the USAAF as a dormitory site and contained six barrack blocks for airmen and separate quarters for officers and senior NCOs (EHER 16569).



**Map 1** Extract of the 1880 6-inch OS map of England and Wales showing site location

#### 4 Aim

The aim of the archaeological evaluation was to record the extent of any surviving archaeological deposits, and to assess the archaeological potential of the site to allow the ECCHEA to determine if further investigation is required.

#### 5 Results (Figs 2-3)

Three trial-trenches were machine-excavated under the supervision of a CAT archaeologist. Trench T1 was 8m long and 1.8m wide, T2 was 12m long and 1.8m wide, and T3, a cross-shaped trench, was 22m long and 1.8m wide.

The trenching was excavated through modern topsoil (L1, c 0.07-0.19m thick, soft, dry dark brown silty-loam) and subsoil (L2, c 0.04-0.33m thick, firm, dry medium grey/brown silty-sandy-clay with occasional chalk flecks and small stones) onto natural (L3, firm, dry medium brown clay with occasional chalk flecks, encountered at a depth of 0.21-0.47m below current ground level).

There were no archaeological remains in trench T3.

#### Trench 1 (T1): 8m long by 1.8m wide

Modern pit F2 lay at the western end of the trench. The feature extended beyond the limit of excavation and so its full dimensions could not be ascertained, but its exposed extent was 1.28m wide and 0.2m deep.



Photograph 1 T1 trench shot - looking southeast

#### Trench 2 (T2): 12m long by 1.8m wide

Post-medieval or modern ditch or pit F1 passed through the trench on a NW-SE alignment. It was approximately 4m wide. The feature was not excavated as it clearly represented the remains of an old trackway depicted on late 19th-century OS mapping.



Photograph 2 T2 trench shot – looking south

## 6 Finds

by Dr Matthew Loughton

The evaluation produced eight fragments of unfrogged brick dating to the 18th-20th centuries with a weight of 4.632kg. This material came from the following contexts: F1, F2 and L1. Pit F2 (2) produced a complete (3.63kg) unfrogged brick with dimensions of 205 mm x 110 mm x 80 mm. This is stamped STEIN and is from the Stein Manuel Firebricks & Refracting Works at Whitecross, Stirlingshire (Scotland), which operated

from 1928 to 2001. This brick is dense, with a bright yellow coloured fabric with pink to red coloured surfaces and dark inclusions (ore?). This is possibly a refractory brick, one edge is dark and covered with a dark glassy like deposit, from a fireplace, kiln or furnace.

#### 7 Conclusion

Despite being located within an archaeologically-sensitive area, only a post-medieval or modern ditch or pit and a modern pit were uncovered.

## 8 Acknowledgements

CAT thanks Peter Purkiss and Guillermo Marquez for commissioning and funding the work. The project was managed by C Lister, fieldwork was carried out by B Holloway with M Perou and Z Eksen. Figures are by C Lister, B Holloway and E Holloway. The project was monitored for ECCPS by Katie Lee-Smith.

#### 9 References

Note: all CAT reports, except for DBAs, are available online in PDF format at <a href="http://cat.essex.ac.uk">http://cat.essex.ac.uk</a>

Brown, N & Glazebrook, J	2000	Research and Archaeology: A Framework for the Eastern Counties 2. Research agenda and strategy. East Anglian Archaeology Occasional Paper 8 (EAA 8)
CAT	2019	Health & Safety Policy
CAT	2020	Written Scheme of Investigation (WSI) for an archaeological evaluation by trial trenching and an excavation on land opposite The Drove, Lower Green Lane, Wimbish, Essex, CB10 2XH
CIfA	2014a	Standard and Guidance for archaeological evaluation
CIfA	2014b	Standard and guidance for the collection, documentation,
		conservation and research of archaeological materials
ECCPS	2020	Brief for Trial Trenching & Excavation at Land Opposite The Drove, Lower Green Lane, Wimbish, by Katie Lee-Smith
Gurney, D	2003	Standards for field archaeology in the East of England. East Anglian Archaeology Occasional Papers 14 (EAA 14)
Historic England	2016	Management of Research Projects in the Historic Environment (MoRPHE)
Historic England	2018	The Role of the Human Osteologist in an Archaeological Fieldwork Project, by S Mays, M Brickley and J Sidell
Medlycott, M	2011	Research and archaeology revisited: A revised framework for the East of England. East Anglian Archaeology Occasional Papers 24 (EAA 24)
MHCLG	2019	National Planning Policy Framework. Ministry of Housing, Communities and Local Government.

### 10 Abbreviations and glossary

CAT	Colchester Archaeological Trust
CIfA	Chartered Institute for Archaeologists
context	specific location of finds on an archaeological site
ECC	Essex County Council
ECCHEA	Essex County Council Historic Environment Advisor
ECCPS	Essex County Council Place Services
EHER	Essex Historic Environment Record
feature (F)	an identifiable thing like a pit, a wall, a drain: can contain 'contexts'
layer (L)	distinct or distinguishable deposit (layer) of material
medieval	period from AD 1066 to <i>c</i> 1500
modern	period from c AD 1800 to the present
natural	geological deposit undisturbed by human activity
NGR	National Grid Reference

OASIS Online AccesS to the Index of Archaeological InvestigationS,

http://oasis.ac.uk/pages/wiki/Main

post-medieval from c AD 1500 to c 1800

residual something out of its original context, eg a Roman coin in a modern pit section (abbreviation sx or Sx) vertical slice through feature/s or layer/s

wsi written scheme of investigation

#### 11 Contents of archive

Finds: none retained

Paper record

One A4 document wallet containing: The report (CAT Report 1574)

ECC evaluation brief, CAT written scheme of investigation

Original site record (trench sheets, sections)

Site digital photos and log

Inked sections

Digital record

The report (CAT Report 1574)

ECC evaluation brief, CAT written scheme of investigation

Site digital photographs, thumbnails and log

Graphic files Survey data

## 12 Archive deposition

The paper and digital archive is currently held by the Colchester Archaeological Trust at Roman Circus House, Roman Circus Walk, Colchester, Essex CO2 7GZ, but will be permanently deposited with Saffron Walden Museum under accession code SAFWM: 2020.54

© Colchester Archaeological Trust 2020

#### **Distribution list:**

Peter Purkiss Guillermo Marquez ECC Place Services Historic Environment Advisor Essex Historic Environment Record, Essex County Council



#### **Colchester Archaeological Trust**

Roman Circus House, Roman Circus Walk, Colchester, Essex, CO2 7GZ

tel.: 01206 501785 email: eh2@catuk.org

Checked by: Philip Crummy Date: 13.08.2020

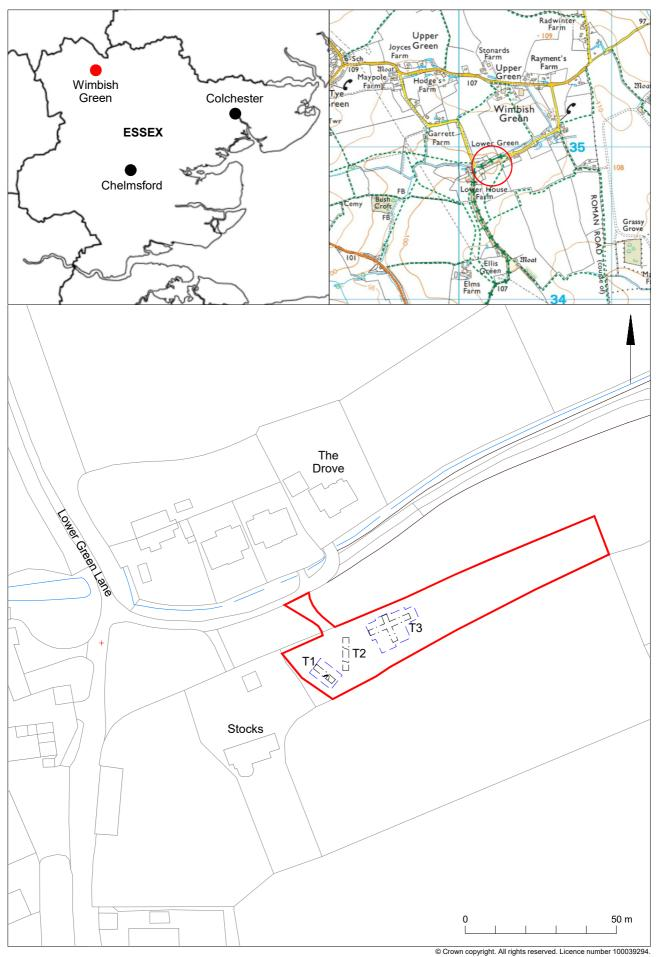


Fig 1 Site location and trench layout in relation to proposed development (indicated by the dashed blue lines).

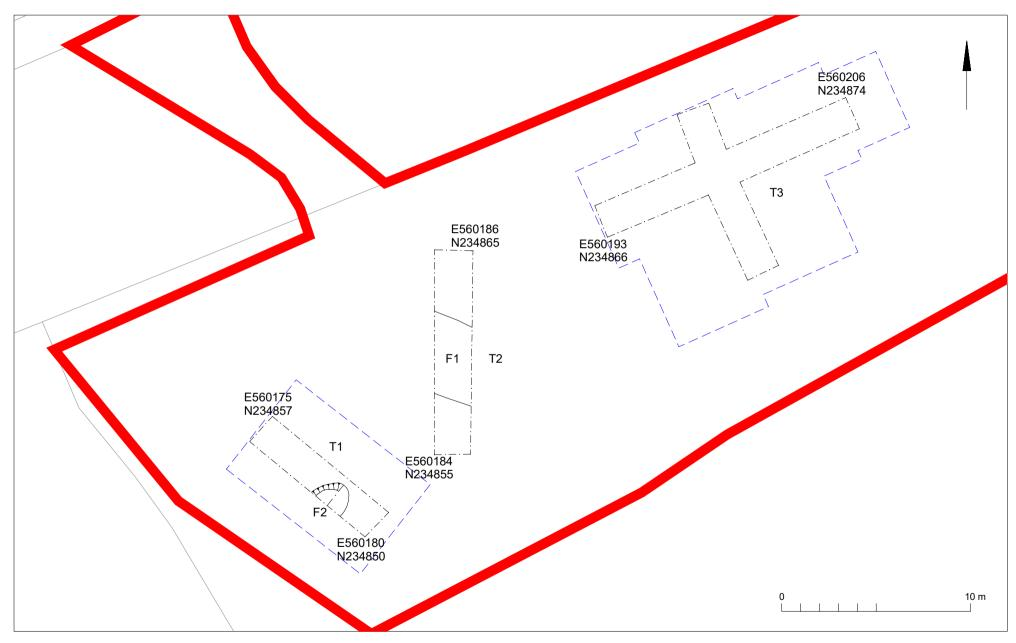


Fig 2 Evaluation results.



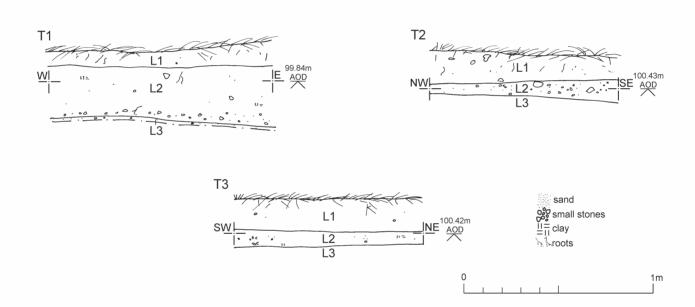


Fig 3 Feature and representative sections.

# **OASIS DATA COLLECTION FORM: England**

List of Projects | Manage Projects | Search Projects | New project | Change your details | HER coverage | Change country | Log out

#### Printable version

#### OASIS ID: colchest3-397073

**Project details** 

Project name Archaeological evaluation by trial trenching and an excavation on land opposite The Drove, Lower Green Lane,

Short description of the project

An archaeological evaluation (three trial-trenches) was carried out on land opposite The Drove, Lower Green Lane, Wimbish, Essex, in advance of the construction of a cottage-style dwelling with detached cartlodge. The site lies within a possible medieval moated settlement. Despite being located in an archaeologically-sensitive area, however, only a

post-medieval or modern ditch or pit and a modern pit were uncovered.

Project dates Start: 14-07-2020 End: 14-07-2020

Previous/future

work

No / Not known

Any associated project reference UTT/20/0868/DFO - Planning Application No.

codes

Any associated project reference

codes

2020/06g - Contracting Unit No.

Any associated project reference DLGW20 - HER event no.

codes

Type of project Field evaluation

Site status

Current Land use Vacant Land 2 - Vacant land not previously developed

Monument type PIT Post Medieval Monument type PIT Modern

Monument type **DITCH Post Medieval** Monument type **DITCH Modern** Significant Finds **CBM Post Medieval** Significant Finds **CBM Modern** 

Methods & techniques "'Targeted Trenches"

Development type Small-scale (e.g. single house, etc.)

Prompt National Planning Policy Framework - NPPF Position in the After full determination (eg. As a condition)

planning process

#### **Project location**

Country

ESSEX UTTLESFORD WIMBISH land opposite The Drove, Lower Green Lane, Wimbish, Essex Site location

Postcode CB10 2XH Study area 0.2 Hectares

Site coordinates TL 60224 34880 51.988767141777 0.333705726309 51 59 19 N 000 20 01 E Point

Height OD / Depth Min: 99.41m Max: 100.4m

#### **Project creators**

Name of Organisation Colchester Archaeological Trust

Project brief originator

HEM Team Officer, ECC

Project design originator

Emma Holloway

Project Chris Lister

director/manager

Project supervisor Ben Holloway Owner

Type of sponsor/funding

body

Name of sponsor/funding Guillermo Marquez

body

### **Project archives**

Physical Archive Exists?

No

Digital Archive

Saffron Walden Museum

recipient

SAFWM: 2020.54 Digital Archive ID

Digital Media available

"Images raster / digital photography", "Text"

Paper Archive recipient

Saffron Walden Museum

SAFWM: 2020.54 Paper Archive ID

Paper Media available

"Context sheet", "Miscellaneous Material", "Photograph", "Report", "Section"

#### **Project** bibliography 1

Grey literature (unpublished document/manuscript)

Publication type

Archaeological evaluation on land opposite The Drove, Lower Green Lane, Wimbish, Essex, CB10 2XH: July 2020

Author(s)/Editor(s) Hicks, E.

Other

CAT Report 1574

bibliographic details

2020 Date

Issuer or

Colchester Archaeological Trust

publisher

Place of issue or

publication

Colchester

Description A4 loose-leaf brass-stapled URL http://cat.essex.ac.uk

Entered by Dr Elliott Hicks (eh2@catuk.org)

Entered on 13 August 2020

Please e-mail Historic England for OASIS help and advice

© ADS 1996-2012 Created by Jo Gilham and Jen Mitcham, email Last modified Wednesday 9 May 2012

Cite only: http://www.oasis.ac.uk/form/print.cfm?id=401392 for this page

Cookies Privacy Policy