Archaeological evaluation on land at Chesterford House, High Street, Great Chesterford, Essex, CB10 1PL

March 2020



by Dr Elliott Hicks figures by Chris Lister, Ben Holloway and Sarah Carter

fieldwork by Ben Holloway with Robin Mathieson, Matthew Perou and Alexander Smith

commissioned by Kevin Swayne

NGR: TL 51164 43105 (centre) Planning ref.: UTT/18/2969/FUL CAT project ref.: 20/02m ECC code: CHGC20 Saffron Walden accession code SAFWM: 2020.36 OASIS ref.: colchest3-386844



Colchester Archaeological Trust Roman Circus House, Roman Circus Walk, Colchester, Essex, CO2 7GZ

tel.: 01206 501785 email: <u>eh2@catuk.org</u>

CAT Report 1539 April 2020

Contents

	Summary Introduction Archaeological background Aim Results Finds Conclusion Acknowledgements References Abbreviations and glossary Contents of archive Archive deposition	1 1 2 3 3 4 4 5 5
Figures after p6		

OASIS summary sheet

List of photographs, maps and figures

Cover: Extract from Cambridgeshire LIX.SE, rev. 1901, pub. 1903

Photograph 1	Working shot	3
Map 1	Extract from Chapman and André's map of Essex, 1777	4

- Fig 1Site locationFig 2Evaluation resultsFig 3Trench plansFig 4Feature and representative sections

1 Summary

An archaeological evaluation (three trial-trenches) was carried out on land at Chesterford House, High Street, Great Chesterford, Essex, in advance of the construction of two dwellings. The site lies outside of the Roman and medieval settlement of Great Chesterford, a town of nationally-significant archaeological importance. Previous excavations to the immediate northwest revealed remains of Roman extramural settlement and an Anglo-Saxon burial. A single Roman ditch and a medieval or post-medieval pit cut by two postholes were recorded during this evaluation. The former feature formed part of the extramural area of the Roman town, while the latter features are probably the product of agricultural activity in the area prior to the construction of Chesterford House by the 19th century.

2 Introduction (Fig 1)

This is the report for an archaeological evaluation by trial-trenching on land at Chesterford House, High Street, Great Chesterford, Essex which was carried out on 23rd March 2020. The work was commissioned by Kevin Swayne in advance of the construction of two dwellings and was undertaken by Colchester Archaeological Trust (CAT).

In response to consultation with Essex County Council Place Services (ECCPS), Historic Environment Advisor Katie Lee-Smith advised that in order to establish the archaeological implications of this application, the applicant should be required to commission a scheme of archaeological investigation in accordance with the *National Planning Policy Framework* (MHCLG 2019).

All archaeological work was carried out in accordance with an *Archaeological Brief for Trial Trenching and Excavation*, detailing the required archaeological work, written by Katie Lee-Smith (ECCPS 2020), and a written scheme of investigation (WSI) prepared by CAT in response to the brief and agreed with ECCPS (CAT 2020).

In addition to the brief and WSI, all fieldwork and reporting was done in accordance with English Heritage's *Management of Research Projects in the Historic Environment* (*MoRPHE*) (English Heritage 2006), and with *Standards for field archaeology in the East of England* (EAA **14** and **24**). This report mirrors standards and practices contained in the Institute for Archaeologists' *Standard and guidance for archaeological field evaluation* (CIfA 2014a) and *Standard and guidance for the collection, documentation, conservation and research of archaeological materials* (CIfA 2014b).

3 Archaeological background

The following archaeological background draws on published accounts of the archaeological remains at Great Chesterford (Medlycott 2011), the ECC brief and the Essex Historic Environment Records (EHER) held at Essex County Council, County Hall, Chelmsford, Essex (accessed via <u>http://www.heritagegateway.org.uk).</u>

The Historic Environment Record shows that the proposed development lies within an area of highly sensitive archaeological deposits.

Finds of Palaeolithic, Mesolithic, Neolithic and Bronze Age date have been found in the vicinity. A possible Bronze Age barrow is located within the later Roman town and both the Roman town and temple appear to have their origins in the Late Iron Age.

A Roman fort was established here following the Boudican revolt of AD 60/61 but had been abandoned by the end of the 1st century. Around the fort grew a settlement which expanded considerably in the 2nd century, declined in the 3rd century, and then expanded again in the 4th century with the construction of the town walls. The town would have been the economic focus for the surrounding area and was located in an

area of strategic importance. The development site is located *c* 880m east of the 1stcentury Roman fort and 4th-century walled town (SM 24871) within an area of extramural settlement and cemeteries, and there is high potential for Roman deposits surviving here.

A large Early Saxon cemetery is located to the northwest of the Roman town, with other burials recorded close to the Great Chesterford churchyard. The location of the associated Anglo-Saxon settlement has yet to be identified.

The site of the medieval town was the same as that of the Roman town, and lies within the Great Chesterford Conservation Area (HER 18489).

Archaeological trial trenching and excavation conducted directly to the north of the site by Oxford Archaeology East in 2014 uncovered a Roman roadside ditch, well and pits containing a large pottery assemblage alongside glass and metal artefacts. An Anglo-Saxon burial was also excavated and radiocarbon dated to AD 661-770, indicating the potential presence of a cemetery in the area. Most of the remains were located along the southern edge of the 2014 site, 100m west of the current development site (Moan 2014; EHER 48751).

4 Aim

The aim of the archaeological evaluation was to record the extent of any surviving archaeological deposits, and to assess the archaeological potential of the site to allow the ECCHEA to determine if further investigation is required.

5 Results (Figs 2-4)¹

Three trial-trenches were machine-excavated under the supervision of a CAT archaeologist. Trench T1, a T-shaped trench, was 16m long and 1.8m wide; trench T2, an L-shaped trench, was 13m long and 1.8m wide; and trench T3 was 14m long and 1.8m wide.

The trenches were cut through modern topsoil (L1, c 0.2-0.25m thick, firm, moist dark grey/brown silt) and an accumulation layer (L2, c 0.11-0.15m thick, firm, moist medium grey silt) onto natural (L3, firm/hard, dry medium grey sandy-silt with frequent chalk pieces, encountered at a depth of 0.35-0.36m below current ground level).

Trench 1 (T1): 16m long by 1.8m wide

Roman ditch F7 was aligned NNW-SSE and was 0.69m wide and 0.3m deep.

Undatable pit F8 was 1.18m wide and 0.2m deep. It was possibly natural in origin.

A shallow pit, F3 was also excavated. The feature extended beyond the limit of excavation but its exposed extent was 1.99m wide and 19cm deep. It may have been a treethrow.

Trench 2 (T2): 13m long by 1.8m wide

Medieval or post-medieval pit F4 extended beyond the limit of excavation, but its exposed extent was 1.59m wide and 0.72m deep. Two postholes, F5 and F6 were cut into the base of F4. They were 0.17m wide and 0.16m deep and 0.23m wide and 0.22m deep, respectively.

Trench 3 (T3): 14m long by 1.8m wide

F2, an undatable shallow pit-like feature, was 1.97m wide and 18cm deep. It may have been the product of rooting.

1 The photographic record could not be completed as fieldwork ceased due to the COVID-19 pandemic.

Treethrow F1 was also excavated.



Photograph 1 Working shot

6 Finds

by Dr Matthew Loughton

Pit F4 (1) produced one fragment of medieval/post-medieval peg-tile with a weight of 50g. Ditch F7 (2) contained a Roman greyware body sherd with a weight of 7g.

7 Conclusion

Despite being located in an area rich in nationally-significant archaeological remains, only a small number of features were uncovered during this evaluation: a Roman ditch, a medieval or post-medieval pit into which two postholes were cut, two pits, a possible pit, and a treethrow.

Previous archaeological investigations in this area have established that Roman extramural settlement extended into this area, some 675m to the east of the walled town. Excavations carried out to the immediate west and northwest of the present site uncovered a roadside ditch, a well and several pits. It is likely that the ditch recorded in the present investigation forms part of a field system or large paddock attached to an extramural house, but the limited area excavated means its relationship to the other Roman remains in the area is unclear. It does lie at a rough right-angle to the roadside ditch, however.

A medieval or post-medieval pit, cut by two postholes, was also uncovered. The nature of this feature is unclear, but it appears that the pit was excavated and then two posts were set into its base. Historic cartographic evidence indicates that prior to the construction of Chesterford House during the 19th century, this section of the presentday High Street was lined by a series of buildings to the rear of which was unoccupied land which was almost certainly utilised for agricultural purposes (see Map 1 below) and these remains are probably related to this activity. It is also possible, however, that they evidence activity at this site during the medieval period.



Map 1 Extract from Chapman and André's map of Essex, 1777. The approximate location of the site is indicated by the blue arrow.

Finally, while an Anglo-Saxon burial was previously excavated to the west of the present site, no features or material of this date was revealed during this investigation.

8 Acknowledgements

CAT thanks Kevin Swayne for commissioning and funding the work. The project was managed by C Lister, fieldwork was carried out by B Holloway with R Mathieson, M Perou and A Smith. Figures are by C Lister, B Holloway and S Carter. The project was monitored for ECCPS by Katie Lee-Smith.

9 References

Note: all CAT reports, except for DBAs, are available online in PDF format at http://cat.essex.ac.uk

Brown, N & Glazebrook, J	2000	Research and Archaeology: A Framework for the Eastern Counties 2. Research agenda and strategy. East Anglian Archaeology Occasional Paper 8 (EAA 8)
CAT	2019	Health & Safety Policy
ClfA	2014a	Standard and Guidance for archaeological evaluation
ClfA	2014b	Standard and guidance for the collection, documentation, conservation and research of archaeological materials
ECCPS	2020	Archaeological brief for trial trenching and excavation on land at Chesterford House, High Street, Great Chesterford, by Katie Lee- Smith
Gurney, D	2003	<i>Standards for field archaeology in the East of England</i> . East Anglian Archaeology Occasional Papers 14 (EAA 14)
Historic England	2015	Management of Research Projects in the Historic Environment (MoRPHE)
Medlycott, M	2011	Research and archaeology revisited: A revised framework for the East of England. East Anglian Archaeology Occasional Papers 24 (EAA 24)
Medlycott, M	2011	The Roman Town of Great Chesterford. East Anglian Archaeology 137
Moan, P	2014	A Romanised section of the Icknield Way at land south of Stanley Road, Great Chesterford, Essex. Oxford Archaeology East Report No. 1638
MHCLG	2019	<i>National Planning Policy Framework.</i> Ministry of Housing, Communities and Local Government.

10 Abbreviations and glossary

Anglo-Saxon period from c 500 – 1066

Bronze Age CAT ClfA context ECC	period from <i>c</i> 2500 – 700 BC Colchester Archaeological Trust Chartered Institute for Archaeologists specific location of finds on an archaeological site Essex County Council
ECCHEA ECCPS	Essex County Council Historic Environment Advisor Essex County Council Place Services
EHER	Essex Historic Environment Record
feature (F)	an identifiable thing like a pit, a wall, a drain: can contain 'contexts'
Iron Age	period from 700 BC to Roman invasion of AD 43
layer (L)	distinct or distinguishable deposit (layer) of material
medieval	period from AD 1066 to c 1500
Mesolithic	period from <i>c</i> 10,000 – 4000BC
modern	period from <i>c</i> AD 1800 to the present
natural	geological deposit undisturbed by human activity
Neolithic	period from <i>c</i> 4000 – 2500 BC
NGR	National Grid Reference
OASIS	Online AccesS to the Index of Archaeological InvestigationS, <u>http://oasis.ac.uk/pages/wiki/Main_</u>
Palaeolithic	period <i>c</i> 800,000 BC to <i>c</i> 10,000BC
peg-tile	rectangular thin tile with peg-hole(s) used mainly for roofing, first appeared c AD1200 and continued in use to present day, but commonly post-medieval to modern
post-medieval	from <i>c</i> AD 1500 to <i>c</i> 1800
Roman	the period from AD 43 to <i>c</i> AD 410
section	(abbreviation sx or Sx) vertical slice through feature/s or layer/s
wsi	written scheme of investigation

11 Contents of archive

Finds: none retained Paper record

Paper record One A4 document wallet containing: The report (CAT Report 1539) ECC evaluation brief, CAT written scheme of investigation Original site record (trench sheets, sections) Site digital photos and log Inked sections **Digital record** The report (CAT Report 1539) ECC evaluation brief, CAT written scheme of investigation Site digital photographs, thumbnails and log Graphic files Survey data

12 Archive deposition

The paper and digital archive is currently held by the Colchester Archaeological Trust at Roman Circus House, Roman Circus Walk, Colchester, Essex CO2 7GZ, but will be permanently deposited with Saffron Walden Museum under accession code SAFWM: 2020.36

© Colchester Archaeological Trust 2020

Distribution list:

Kevin Swayne ECC Place Services Historic Environment Advisor Essex Historic Environment Record, Essex County Council



Colchester Archaeological Trust Roman Circus House, Roman Circus Walk, Colchester, Essex, CO2 7GZ

tel.: 01206 501785 email: <u>eh2@catuk.org</u>

Checked by: Philip Crummy Date: 01.05.2020

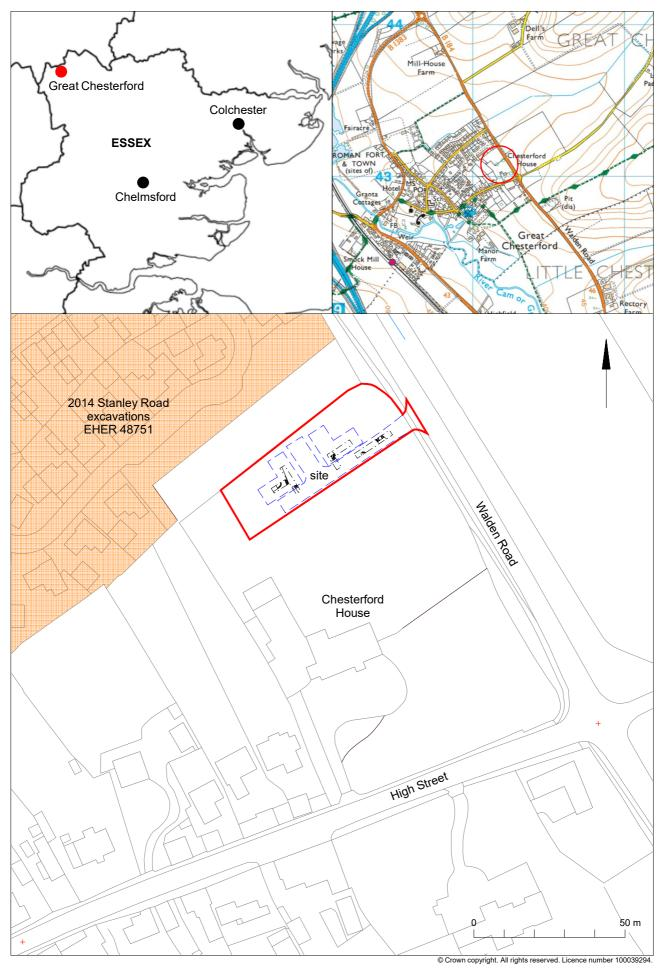


Fig 1 Site location, (proposed development shown blue)

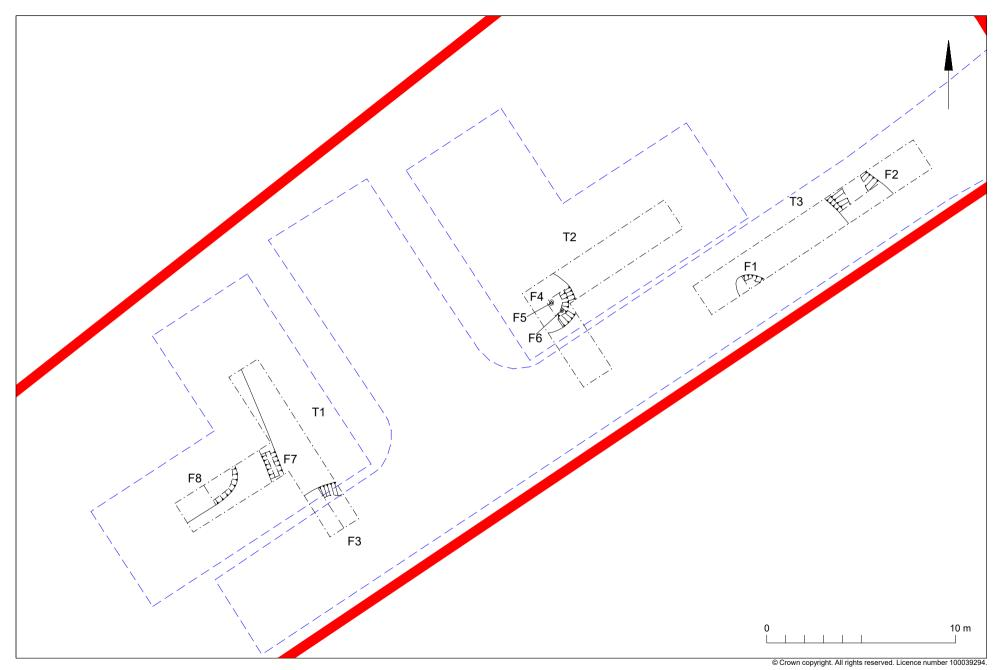
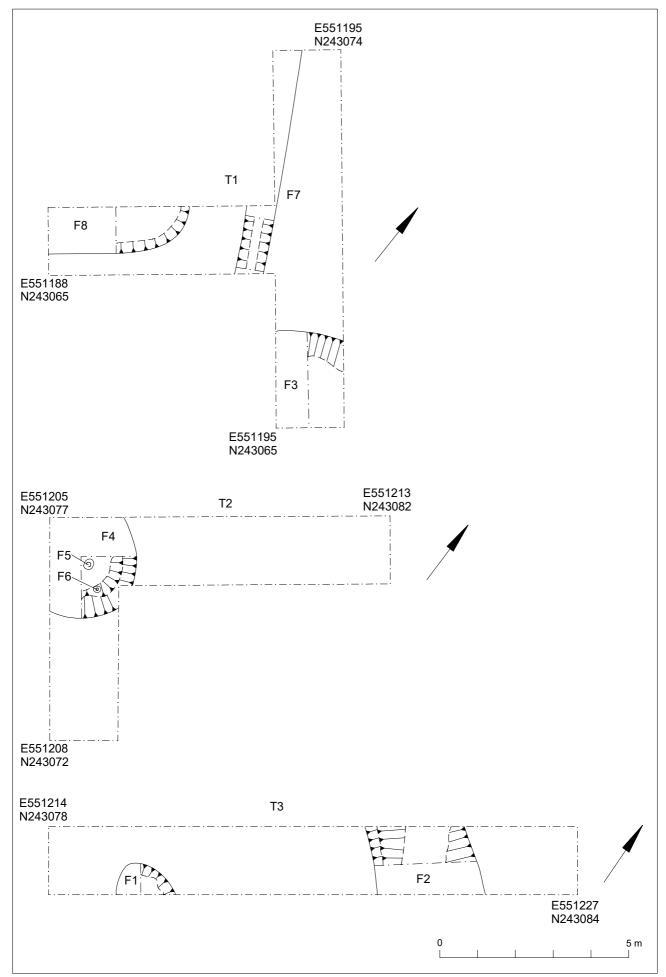


Fig 2 Evaluation results (development dashed blue).



© Crown copyright. All rights reserved. Licence number 100039294.

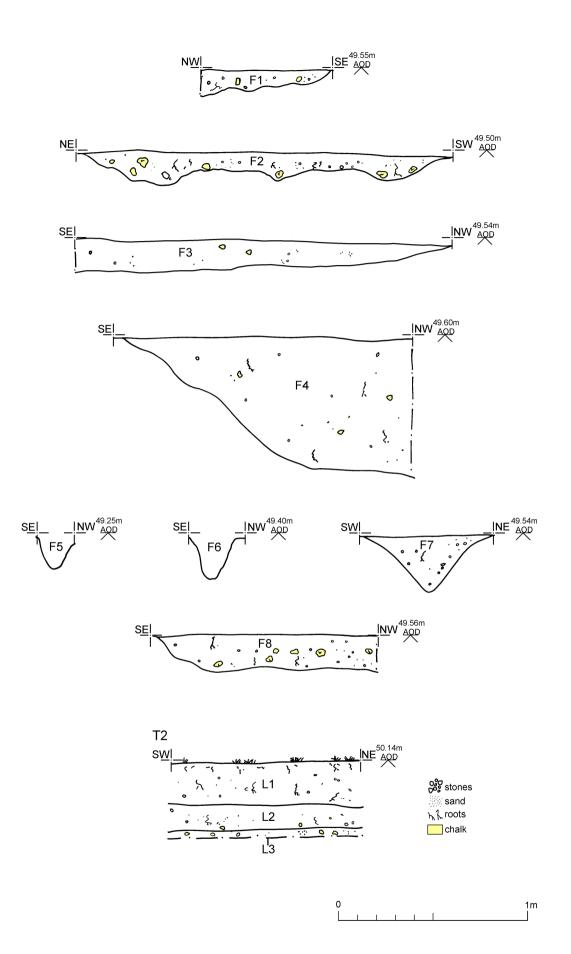


Fig 4 Feature and representative sections.

OASIS DATA COLLECTION FORM: England

List of Projects | Manage Projects | Search Projects | New project | Change your details | HER coverage | Change country | Log out

Printable version

OASIS ID: colchest3-386844

Project details

Project name	Archaeological evaluation on land at Chesterford House, High Street, Great Chesterford, Essex, CB10 1PL
Short description of the project	An archaeological evaluation (three trial-trenches) was carried out on land at Chesterford House, High Street, Great Chesterford, Essex, in advance of the construction of two dwellings. The site lies outside of the Roman and medieval settlement of Great Chesterford, a town of nationally-significant archaeological importance. Previous excavations to the immediate northwest revealed remains of Roman extramural settlement and an Anglo-Saxon burial. A single Roman ditch and a medieval or post-medieval pit cut by two postholes were recorded during this evaluation. The former feature formed part of the extramural area of the Roman town, while the latter features are probably the product of agricultural activity in the area prior to the construction of Chesterford House by the 19th century.
Project dates	Start: 23-03-2020 End: 23-03-2020
Previous/future work	K No / Not known
Any associated project reference codes	2020/02m - Contracting Unit No.
Any associated project reference codes	UTT/18/2969/FUL - Planning Application No.
Any associated project reference codes	CHGC20 - HER event no.
Type of project	Field evaluation
Site status	None
Current Land use	Other 5 - Garden
Monument type	DITCH Roman
Monument type	PIT Uncertain
Monument type	PIT Medieval
Monument type	PIT Post Medieval
Monument type	POSTHOLE Uncertain
Monument type	TREETHROW Uncertain
Significant Finds	POTTERY Roman
Significant Finds	PEG-TILE Medieval
Significant Finds	PEG-TILE Post Medieval
Methods & techniques	"Sample Trenches"
Development type	Urban residential (e.g. flats, houses, etc.)
Prompt	Planning condition
Position in the planning process	After full determination (eg. As a condition)
Project location	

Country	England
Site location	ESSEX UTTLESFORD GREAT CHESTERFORD land at Chesterford House, High Street
Postcode	CB10 1PL
Study area	0.14 Hectares
Site coordinates	TL 51164 43105 52.065216166328 0.205487107453 52 03 54 N 000 12 19 E Point

Height OD / Depth Min: 49.22m Max: 49.78m

Project creators

Name of Organisation	Colchester Archaeological Trust
Project brief originator	HEM Team Officer, ECC
Project design originator	Laura Pooley
Project director/manager	Chris Lister
Project supervisor	Mark Baister
Type of sponsor/funding body	Landowner

Project archives

Physical Archive Exists?	No
Digital Archive recipient	Saffron Walden Museum
Digital Archive ID	CHGC20
Digital Media available	"Images vector", "Survey", "Text"
Paper Archive recipient	Saffron Walden Museum
Paper Archive ID	CHGC20
Paper Media available	"Context sheet","Photograph","Report","Section"

Project bibliography 1

bibliography i	
Publication type	Grey literature (unpublished document/manuscript)
Title	Archaeological evaluation on land at Chesterford House, High Street, Great Chesterford, Essex, CB10 1PL: March 2020
Author(s)/Editor(s)	Hicks, E.
Other bibliographic details	CAT Report 1539
Date	2020
Issuer or publisher	Colchester Archaeological Trust
Place of issue or publication	Colchester
Description	A4 loose-leaf brass-stapled
URL	http://cat.essex.ac.uk
Entered by	Dr Elliott Hicks (eh2@catuk.org)
Entered on	4 May 2020



Please e-mail Historic England for OASIS help and advice © ADS 1996-2012 Created by Jo Gilham and Jen Mitcham, email Last modified Wednesday 9 May 2012 Cite only: http://www.oasis.ac.uk/form/print.cfm?id=393375 for this page

Cookies Privacy Policy