Archaeological monitoring at Lotus Way and Tamarisk Way, Jaywick, Essex, CO15 2HZ

April 2018



by Dr Elliott Hicks figures by Chris Lister, Ben Holloway and Sarah Carter

fieldwork by Ben Holloway

commissioned by Barry Eldridge, Tendring District Council

NGR: TM 14718 12918 (centre) Planning reference: 17/01030 & 17/01032 CAT project ref.: 18/04d Colchester Museum accession code: COLEM: 2017.151 ECC code: CSLW17 OASIS reference: colchest3-367950



Colchester Archaeological Trust Roman Circus House Roman Circus Walk, Colchester, Essex CO2 7GZ

tel.: 01206 501785 email: <u>eh2@catuk.org</u>

CAT Report 1476 September 2019

Contents

1
1
1
2
2
2
2
3
3
3
3
4

Figures

after p4

OASIS Summary

List of maps, photographs and figures

Cover: site shot

Photograph 1 Sea wall sx oblique view - looking southwest 2

- Site location
- Fig 1 Fig 2 Fig 3 Removal of seawall grading/levelling results
- Representative section

1 Summary

Archaeological monitoring was carried out at Lotus Way and Tamarisk Way, Jaywick, Essex during the removal of part of the historic sea wall prior to the construction of ten new dwellings and the installation of an electricity substation. The removal of the sea wall yielded no evidence with which to date the feature, and nor did its removal expose any other features.

2 Introduction (Fig 1)

This report presents the results of archaeological monitoring at Lotus Way and Tamarisk Way, Jaywick, which was carried out during 24th-25th April 2018. The work was commissioned by Barry Eldridge of Tendring District Council prior to the removal of part of the sea wall and the construction of ten new dwellings and the installation of an electricity substation at the site, and was undertaken by Colchester Archaeological Trust (CAT).

In response to consultation, Essex County Council Historic Environment Advisor (ECCHEA) Teresa O'Connor advised that in order to establish the archaeological implications of this application, the applicant should be required to commission a scheme of archaeological investigation in accordance with the *National Planning Policy Framework* (DCLG 2012).

All archaeological work was carried out in accordance with the *Brief for archaeological monitoring* detailing the required archaeological work, written by Teresa O'Connor (ECCPS 2018), and a Written Scheme of Investigation (WSI) prepared by CAT in response to the brief and agreed with ECCHEA (CAT 2018).

In addition to the brief and WSI, all fieldwork and reporting was done in accordance with English Heritage's *Management of Research Projects in the Historic Environment* (*MoRPHE*) (English Heritage 2006), and with *Standards for field archaeology in the East of England* (EAA **14** and **24**). This report mirrors standards and practices contained in the Institute for Archaeologists' *Standard and guidance for archaeological watching briefs* (CIfA 2014a) and *Standard and guidance for the collection, documentation, conservation and research of archaeological materials* (CIfA 2014b).

3 Archaeological background

The following archaeological background draws on the Essex Historic Environment Record (EHER) held at Essex County Council, County Hall, Chelmsford, Essex.

The Historic Environment Record shows that the proposed development lies within a region of very high potential for both Palaeolithic archaeological remains and early prehistoric archaeological remains. Sediments from a former river channel laid down by the ancestral Thames before it was diverted have yielded internationally significant Palaeolithic remains and Pleistocene faunal remains within the area. In addition find-spots from along the foreshore, to the immediate south of the development areas, have yielded Mesolithic and Neolithic remains which suggest early prehistoric settlement and activity within the area. There is the potential for significant Pleistocene sediments to be present below the surface geology which may contain Palaeolithic archaeological remains as well as buried prehistoric land-surfaces which may be impacted by the proposed development. The site investigation report also records that peat deposits have been recorded at the site, these deposits hold significant palaeo-environmental evidence.

The site also contains the historic remains of a former sea wall which is depicted on the 1st edition map OS and so must predate c 1870. This was later re-used as a trackway carrying passengers from the newly erected residential development along the coast back inland to Jaywick. The embankment that survives is historic in origin and

preservation of the feature is recommended. Many of these relic sea walls have their origins in the medieval period.

4 Aims

Archaeological monitoring was undertaken to excavate and record any archaeological deposits which were exposed by the groundworks.

5 **Results** (Figs 2-3)

During 23rd-24th April 2018, a CAT archaeologist observed the removal of a section of the sea wall measuring approximately 635.8m².

Excavations occurred through three layers.¹ A layer of modern topsoil (L5, up to 0.46m thick, medium grey/brown sandy-silty-clay) overlay mixed clay and soil (L6, up to approximately 0.42m thick, medium/dark orange/grey clay) which in turn sealed redeposited natural clay (L7, up to approximately 0.62m thick, medium orange clay). Beneath L7 was natural clay (L4, firm, medium grey/brown/blue clay).

No significant archaeological remains were encountered.



Photograph 1 Sea wall sx oblique view - looking southwest

6 Finds

There were no finds.

7 Conclusion

Monitoring at Lotus Way and Tamarisk Way, Jaywick, revealed little that was new. Further excavation of the historic sea wall revealed an identical stratigraphy to that recorded during the evaluation carried out at the site in 2017 (CAT Report 1217). As in this earlier phase of work, there was no layer of buried topsoil or any underlying features which would permit the dating of the sea wall.

¹Layer numbers are those assigned to contexts recorded during the evaluation conducted by CAT at the site in November 2017 (CAT Report 1217).

8 Acknowledgements

CAT thanks Barry Eldridge of Tendring District Council for commissioning and funding the work. The project was managed by C Lister and carried out by B Holloway. Figures were prepared by BH and S Carter. The project was monitored for Essex County Council by Teresa O'Connor.

9 References

Note: all CAT reports, except for DBAs, are available online in PDF format at http://cat.essex.ac.uk

CAT CAT Report 1217	2017 2017	Health & Safety Policy An archaeological (trial-trenching) and geoarchaeological (test-pitting) evaluation at Lotus Way and Tamarisk Way, Jaywick, Essex, CO15 2HZ, by Elliott Hicks
CIfA	2014a	Standard and Guidance for archaeological evaluation
ClfA	2014b	Standard and guidance for the collection, documentation, conservation and research of archaeological materials
DCLG	2012	National Planning Policy Framework
Gurney, D	2003	Standards for field archaeology in the East of England. East Anglian Archaeology Occasional Papers 14 (EAA 14).
English Heritage	2006	Management of Research Projects in the Historic Environment (MoRPHE)
Medlycott, M	2011	Research and archaeology revisited: A revised framework for the East of England. East Anglian Archaeology Occasional Papers 24 (EAA 24)

10 Abbreviations and glossary

/ (SSI 0 1 atis	she ana greecary
CAT	Colchester Archaeological Trust
CIfA	Chartered Institute for Archaeologists
context	a single unit of excavation, which is often referred to numerically, and can be any feature, layer or find
ECCHEA	Essex County Council Historic Environment Advisor
ECCPS	Essex County Council Place Services
EHER	Essex Historic Environment Record
feature (F)	an identifiable thing like a pit, a wall, a drain: can contain 'contexts'
layer (L)	distinct or distinguishable deposit (layer) of material
medieval	period from AD 1066 to <i>c</i> 1500
Mesolithic	period from <i>c</i> 10,000 – 4000BC
modern	period from <i>c</i> AD 1800 to the present
natural	geological deposit undisturbed by human activity
Neolithic	period from <i>c</i> 4000 – 2500 BC
NGR	National Grid Reference
OASIS	Online AccesS to the Index of Archaeological InvestigationS,
	<u>http://oasis.ac.uk/pages/wiki/Main_</u>
Palaeolithic	period <i>c</i> 800,000 BC to <i>c</i> 10,000BC
prehistoric	pre-Roman
Roman	the period from AD 43 to c AD 410
section	(abbreviation sx or Sx) vertical slice through feature/s or layer/s
wsi	written scheme of investigation

11 Contents of archive

Finds: n/a Paper record One A4 document wallet containing: The report (CAT Report 1476) CAT written scheme of investigation Original site record (layer sheets, sections) Site digital photos and log Inked sections

Digital record

The report (CAT Report 1476) CAT written scheme of investigation Site digital photographs, thumbnails and log Graphic files Survey data

12 Archive deposition

The paper and digital archive is currently held by the Colchester Archaeological Trust at Roman Circus House, Roman Circus Walk, Colchester, Essex, CO2 7GZ, but will be permanently deposited with Colchester Museum under accession code COLEM: 2017.151.

© Colchester Archaeological Trust 2019

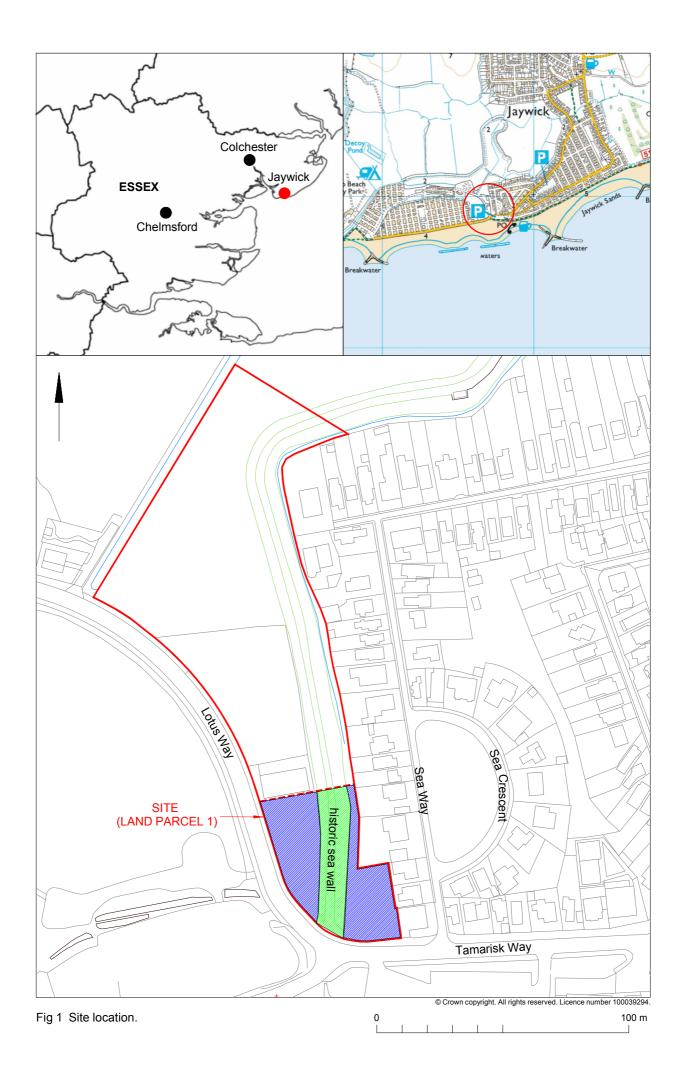
Distribution list Barry Eldridge, Tendring District Council Teresa O'Connor, Essex County Council Place Services Essex Historic Environment Record



Colchester Archaeological Trust Roman Circus House Roman Circus Walk, Colchester, Essex CO2 7GZ

tel.: 01206 501785 *email:* <u>eh2@catuk.org</u>

Checked by: Philip Crummy *Date:* 24.09.2019



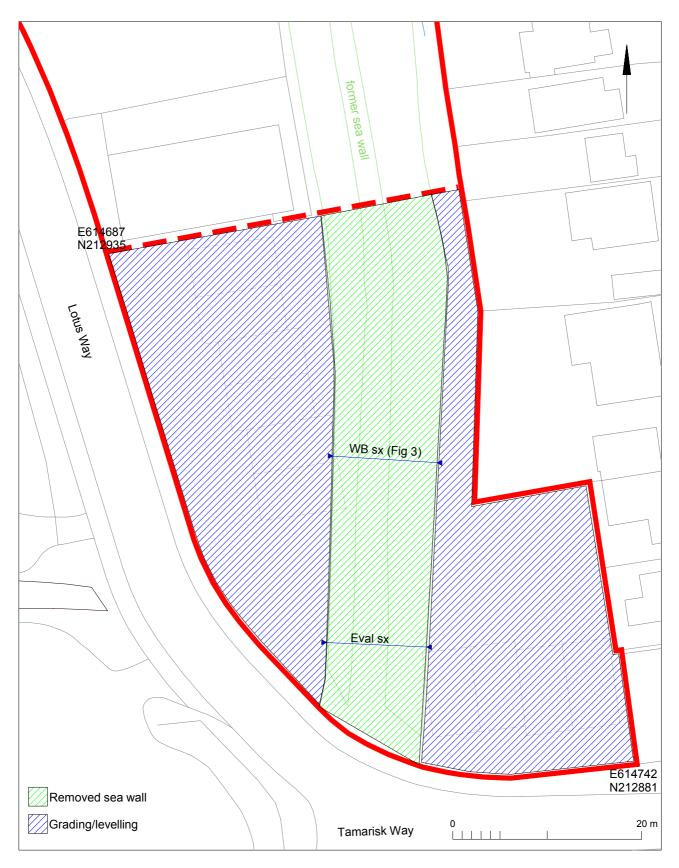
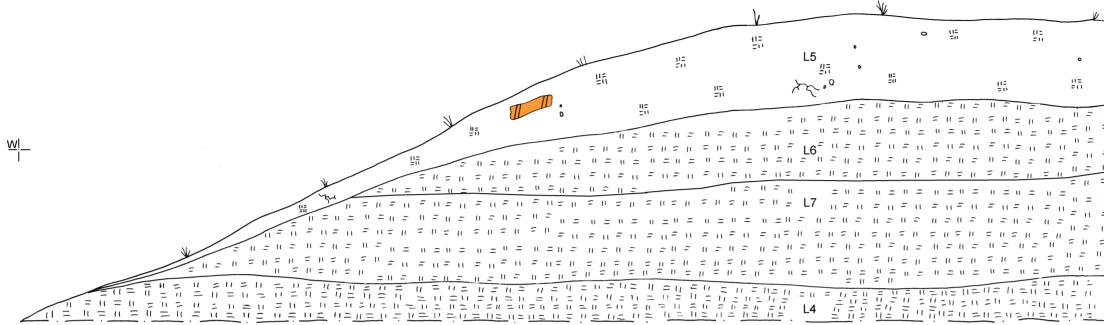
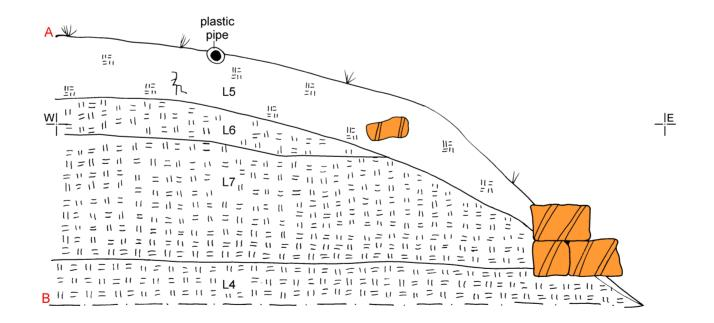


Fig 2 Removal of seawall, grading/levelling results.





	A
	<u> E</u> _
$\begin{array}{c} 1 = 0 \\ - 0 \\ - 0 \\ - 0 \\ - 0 \\ - 0 \\ - 0 \\ - 0 \\ - 0 \\ - 0 \\ - 0 \\ - 0 \\ - 0 \\ - 0 \\ - 0 \\ - 0 \\ - 0 \\ - 0 \\ - 0 \\ - 0 \\ - 0 \\ - 0 \\ - 0 \\ - 0 \\ - 0 \\ - 0 \\ - 0 \\ - 0 \\ - 0 \\ - 0 \\ - 0 \\ - 0 \\ - 0 \\ - 0 \\ - 0 \\ - 0 \\ - 0 \\ - 0 \\ - 0 \\ - 0 \\ - 0 \\ - 0 \\ - 0 \\ - 0 \\ - 0 \\ - 0 \\ - 0 \\ - 0 \\ - 0 \\ - 0 \\ - 0 \\ - 0 \\ - 0 \\ - 0 \\ - 0 \\ - 0 \\ - 0 \\ - 0 \\ - 0 \\ - 0 \\ - 0 \\ - 0 \\ - 0 \\ - 0 \\ - 0 \\ - 0 \\ - 0 \\ - 0 \\ - 0 \\ - 0 \\ - 0 \\ - 0 \\ - 0 \\ - 0 \\ - 0 \\ - 0 \\ - 0 \\ - 0 \\ - 0 \\ - 0 \\ - 0 \\ - 0 \\ - 0 \\ - 0 \\ - 0 \\ - 0 \\ - 0 \\ - 0 \\ - 0 \\ - 0 \\ - 0 \\ - 0 \\ - 0 \\ - 0 \\ - 0 \\ - 0 \\ - 0 \\ - 0 \\ - 0 \\ - 0 \\ - 0 \\ - 0 \\ - 0 \\ - 0 \\ - 0 \\ - 0 \\ - 0 \\ - 0 \\ - 0 \\ - 0 \\ - 0 \\ - 0 \\ - 0 \\ - 0 \\ - 0 \\ - 0 \\ - 0 \\ - 0 \\ - 0 \\ - 0 \\ - 0 \\ - 0 \\ - 0 \\ - 0 \\ - 0 \\ - 0 \\ - 0 \\ - 0 \\ - 0 \\ - 0 \\ - 0 \\ - 0 \\ - 0 \\ - 0 \\ - 0 \\ - 0 \\ - 0 \\ - 0 \\ - 0 \\ - 0 \\ - 0 \\ - 0 \\ - 0 \\ - 0 \\ - 0 \\ - 0 \\ - 0 \\ - 0 \\ - 0 \\ - 0 \\ - 0 \\ - 0 \\ - 0 \\ - 0 \\ - 0 \\ - 0 \\ - 0 \\ - 0 \\ - 0 \\ - 0 \\ - 0 \\ - 0 \\ - 0 \\ - 0 \\ - 0 \\ - 0 \\ - 0 \\ - 0 \\ - 0 \\ - 0 \\ - 0 \\ - 0 \\ - 0 \\ - 0 \\ - 0 \\ - 0 \\ - 0 \\ - 0 \\ - 0 \\ - 0 \\ - 0 \\ - 0 \\ - 0 \\ - 0 \\ - 0 \\ - 0 \\ - 0 \\ - 0 \\ - 0 \\ - 0 \\ - 0 \\ - 0 \\ - 0 \\ - 0 \\ - 0 \\ - 0 \\ - 0 \\ - 0 \\ - 0 \\ - 0 \\ - 0 \\ - 0 \\ - 0 \\ - 0 \\ - 0 \\ - 0 \\ - 0 \\ - 0 \\ - 0 \\ - 0 \\ - 0 \\ - 0 \\ - 0 \\ - 0 \\ - 0 \\ - 0 \\ - 0 \\ - 0 \\ - 0 \\ - 0 \\ - 0 \\ - 0 \\ - 0 \\ - 0 \\ - 0 \\ - 0 \\ - 0 \\ - 0 \\ - 0 \\ - 0 \\ - 0 \\ - 0 \\ - 0 \\ - 0 \\ - 0 \\ - 0 \\ - 0 \\ - 0 \\ - 0 \\ - 0 \\ - 0 \\ - 0 \\ - 0 \\ - 0 \\ - 0 \\ - 0 \\ - 0 \\ - 0 \\ - 0 \\ - 0 \\ - 0 \\ - 0 \\ - 0 \\ - 0 \\ - 0 \\ - 0 \\ - 0 \\ - 0 \\ - 0 \\ - 0 \\ - 0 \\ - 0 \\ - 0 \\ - 0 \\ - 0 \\ - 0 \\ - 0 \\ - 0 \\ - 0 \\ - 0 \\ - 0 \\ - 0 \\ - 0 \\ - 0 \\ - 0 \\ - 0 \\ - 0 \\ - 0 \\ - 0 \\ - 0 \\ - 0 \\ - 0 \\ - 0 \\ - 0 \\ - 0 \\ - 0 \\ - 0 \\ - 0 \\ - 0 \\ - 0 \\ - 0 \\ - 0 \\ - 0 \\ - 0 \\ - 0 \\ - 0 \\ - 0 \\ - 0 \\ - 0 \\ - 0 \\ - 0 \\ - 0 \\ - 0 \\ - 0 \\ - 0 \\ - 0 \\ - 0 \\ - 0 \\ - 0 \\ - 0 \\ - 0 \\ - 0 \\ - 0 \\ - 0 \\ - 0 \\ - 0 \\ - 0 \\ - 0 \\ - 0 \\ - 0 \\ - 0 \\ - 0 \\ - 0 \\ - 0 \\ - 0 \\ - 0 \\ - 0 \\ - 0 \\ - 0 \\ - 0 \\ - 0 \\ - 0 \\ - 0 \\ - 0 \\ - 0 \\ - 0 \\ - 0 \\ - 0 \\ - 0 \\ - 0$	В

Signal stones O large stones ∐ ☐ clay N 1 roots M modern brick

1m 1

OASIS DATA COLLECTION FORM: England

List of Projects | Manage Projects | Search Projects | New project | Change your details | HER coverage | Change country | Log out

Printable version

OASIS ID: colchest3-367950

Project details

Fioject details	
Project name	Archaeological monitoring at Lotus Way and Tamarisk Way, Jaywick, Essex, CO15 2HZ: April 2018
Short description of the project	Archaeological monitoring was carried out at Lotus Way and Tamarisk Way, Jaywick, Essex during the removal of part of the historic sea wall prior to the construction of ten new dwellings and the installation of an electricity substation. The removal of the sea wall yielded no evidence with which to date the feature, and nor did its removal expose any other features.
Project dates	Start: 24-04-2018 End: 25-04-2019
Previous/future work	Yes / Not known
Any associated project reference codes	18/04d - Contracting Unit No.
Any associated project reference codes	COLEM: 2017.151 - Museum accession ID
Any associated project reference codes	CSLW17 - HER event no.
Any associated project reference codes	colchest3-367950 - OASIS form ID
Type of project	Recording project
Site status	None
Current Land use	Vacant Land 1 - Vacant land previously developed
Project location	
Country	England
Site location	ESSEX TENDRING CLACTON ON SEA Lotus Way and Tamarisk Way, Jaywick, Essex

Site coordinates	TM 14718 12918 51.77311592952 1.11265448836 51 46 23 N 001 06 45 E Point

Project creators

CO15 2HZ

1.14 Hectares

Postcode

Study area

Name of Organisation	Colchester Archaeological Trust
Project brief originator	HEM Team Officer, ECC
Project design originator	Elliott Hicks
Project director/manager	Chris Lister
Project supervisor	Ben Holloway
Type of sponsor/funding body	Landowner

Project archives

•	
Physical Archive Exists?	No
Digital Archive recipient	Colchester Museum
Digital Archive ID	COLEM: 2017.151
Digital Media available	"Images raster / digital photography","Text"
Paper Archive recipient	Colchester Museum
Paper Archive ID	COLEM: 2017.151
Paper Media available	"Context sheet","Drawing","Photograph","Report"

Project bibliography 1

Publication type	Grey literature (unpublished document/manuscript)
Title	Archaeological monitoring at Lotus Way and Tamarisk Way, Jaywick, Essex, CO15 2HZ: April 2018
Author(s)/Editor(s)	Hicks, E.
Other bibliographic details	CAT Report 1476
Date	2019
Issuer or publisher	Colchester Archaeological Trust
Place of issue or publication	Colchester
Description	A4 loose-leaf ring-bound
URL	http://cat.essex.ac.uk
Entered by	Dr Elliott Hicks (eh2@catuk.org)
Entered on	25 September 2019



Please e-mail Historic England for OASIS help and advice © ADS 1996-2012 Created by Jo Gilham and Jen Mitcham, email Last modified Wednesday 9 May 2012 Cite only: http://www.oasis.ac.uk/form/print.cfm?id=367954 for this page

Cookies Privacy Policy