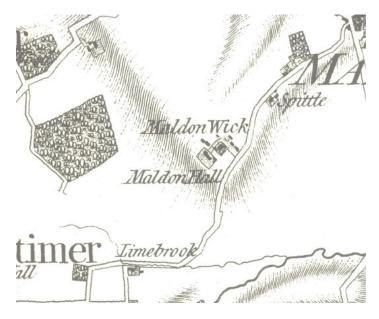
Archaeological evaluation at Maldon Hall Farm, Spital Road, Maldon, Essex, CM9 6SQ

March 2019



by Dr Elliott Hicks

with contributions by Dr Matthew Loughton, Laura Pooley and Adam Wightman figures by Chris Lister, Ben Holloway and Emma Holloway

fieldwork by Ben Holloway with Bronagh Quinn

commissioned by E&M Design

NGR: TL 83964 06288 (centre)
Planning ref.: MAL/17/00320
CAT project code: 19/03d
ECC code: MD64

Colchester Museum accession code: COLEM 2019.20

OASIS ref.: colchest3-345233



Colchester Archaeological Trust

Roman Circus House, Roman Circus Walk, Colchester, Essex, CO2 7GZ

tel.: 01206 501785 email: eh2@catuk.org

CAT Report 1397 March 2019

Contents

1	Summary	1
2	Introduction	1
3	Archaeological background	1
4	Aim	2
5	Results	2
6	Finds	3
7	Discussion	4
8	Acknowledgements	4
9	References	4
10	Abbreviations and glossary	5
11	Contents of archive	5
12	Archive deposition	6
App	pendix 1 Context list	7
Fig	ures	after p7
ΩΔ	SIS summary sheet	

OASIS summary sheet

List of photographs, tables and figures

Cover: extract from Chapman and André's map of Essex, 1777

	T1 trench shot, looking west northwest T2b trench shot, looking north northeast	2
Table 1	Approximate dates for the features	4
Fig 1 Fig 2 Fig 3	Site location Evaluation results Feature and representative sections	

1 Summary

An archaeological evaluation of two trial-trenches was carried out at Maldon Hall Farm, Spital Road, Maldon, Essex in advance of the construction of three new dwellings. Despite being located next to a medieval manorial site and although previous archaeological work at Maldon Farm has revealed significant archaeological remains dating to the 1st century AD, this investigation instead revealed relatively limited archaeological remains. These dated to the 19th century and consisted of a ditch, a posthole and a culvert.

2 Introduction (Fig 1)

This is the archive report for an archaeological evaluation by trial-trenching at Maldon Hall Farm, Spital Road, Maldon, Essex, which was carried out during 19th-20th March 2019. The work was commissioned by E&M Design in advance of the construction of three dwellings and was undertaken by Colchester Archaeological Trust (CAT).

In response to consultation with Essex County Council Place Services (ECCPS), Historic Environment Advisor Maria Medlycott advised that in order to establish the archaeological implications of this application, the applicant should be required to commission a scheme of archaeological investigation in accordance with the *National Planning Policy Framework* (MHCLG 2018).

All archaeological work was carried out in accordance with a *Brief for archaeological trial trenching*, detailing the required archaeological work, written by Maria Medlycott (ECCPS 2019), and a written scheme of investigation (WSI) prepared by CAT in response to the brief and agreed with ECCPS (CAT 2019).

In addition to the brief and WSI, all fieldwork and reporting was done in accordance with Historic England's *Management of Research Projects in the Historic Environment (MoRPHE)*, and with *Standards for field archaeology in the East of England* (EAA **14** and **24**). This report mirrors standards and practices contained in the Institute for Archaeologists' *Standard and guidance for archaeological field evaluation* (CIfA 2014a), *Standard and guidance for the collection, documentation, conservation and research of archaeological materials* (CIfA 2014b).

3 Archaeological background

The following archaeological background draws on the Essex Historic Environment Record (EHER) held at Essex County Council, County Hall, Chelmsford, Essex and the archaeological brief (ECCPS 2019).

The site lies within the historic farmyard associated with the medieval and post-medieval manorial complex of Maldon Hall, which occupies a medieval moated site (EHER 7778, 7779). The adjoining barn and granary in the former farmyard are both listed (EHER 38491 and 38494). Within the grounds of Maldon Hall Farm, there is record of a possible Roman villa (EHER 7777) and a reputed Roman road approximately 250m southwest of the site (EHER 7940).

In the 1980s an archaeological excavation carried out at Maldon Hall Farm recorded a small enclosed cemetery, dated to the second half of the 1st century AD (EHER 14778). Three of the nine pits excavated contained cremation burials, and a selection of pedestal urns and bowls was recovered (Lavender, 1991). Metal finds included a silver brooch, an iron disc and fragments of copper alloy (EHER 14779).

Approximately 80m to the south of the site lies a listed timber-framed building, Maldon Wyckes (EHER 38493). Approximately 200m to the south-west of the site, a gold stater of the Bellovaci dated to the Late Iron Age was found (EHER 7780).

4 Aim

The aims of the archaeological evaluation were a) to record the extent of any surviving archaeological deposits, and b) to assess the archaeological potential of the site to allow the ECCHEA to determine if further investigation is required.

5 Results (Figs 2-3)

Two archaeological trial-trenches were machine excavated under the supervision of a CAT archaeologist. One trench, T1, 12m long by 1.8m wide. The other, T2, was 29m long by 1.8m wide. T2 was dug in two sections.

Five layers were encountered. A modern concrete barn floor (L1, c 0.06-0.21m thick) was present across the site. Within the area of Trench 2 (T2), L1 sealed a further possible concrete floor (L2, c 0.03-0.05m thick) beneath which was a layer of crush (L3). L3, in turn, sealed natural (L4). In the area of T1, L1 sealed a layer of remnant topsoil (L5, c 0.09-0.12m thick), which overlay L4.

Trench 1 (T1):

Post-medieval (19th century) ditch F3 lay on a NNW-SSE alignment and was 0.89m wide and 0.15m deep.



Photograph 1 T1 trench shot, looking west northwest

Trench 2 (T2):

Post-medieval (19th century) culvert F1 was excavated. It was composed of unbonded unfrogged bricks laid in a single course and was positioned adjacent to an area of grey/blue clay which may have been an old pond.

Posthole F2 was 0.3m wide and 0.21m deep. No dating evidence was recovered from the feature but fragments of the wooden post were still present within it, implying that it was fairly recent in date.



Photograph 2 T2b trench shot, looking north northeast

6 Finds

6.1 Ceramic finds

by Dr Matthew Loughton

The evaluation uncovered four sherds of post-medieval pottery and ceramic building material with a weight of 4015g. This material came from the features F1 and F3.

F1 (2): One complete unfrogged brick (2805g) with dimensions of 216 x 105 x 64 mm, slightly-creased faces, sanded sides, and orange coloured. The dimensions of this brick broadly correspond to 'red bricks' of the 18th to early 19th centuries (210-230 x 110 x 65 mm) in Ryan's Essex brick typology (1996, 95). This brick is remarkably similar to the one recently recovered from the Maldon Central Flood Scheme (F1, 2) (CAT report 1389).

F3 (1): One sherd of peg-tile with a weight of 108g dating from the mid 13th/14th century until the 16th century (McComish 2015, 33). However, as the upper and lower surfaces, and also some of the sides, are covered with mortar this suggests that the sherd was reused as a 'brick' in some form of construction. One unfrogged brick fragment (1,085g) with dimensions of ? x 105 x 67, sanded surfaces, orange coloured with darker reduced (overfired) surfaces in places. This brick is similar to the example from F1 (2). One base sherd, with a weight of 17 gr., of Staffordshire-type white earthenware (fabric F48D) dating to the 19th-20th centuries (Cotter 2000, 253-254).

Summary

Table 1 provides a brief dating summary for the features with datable ceramic finds.

Feature/Layer	Post-Roman pottery	СВМ	Overall date approx.
F1	-	Post-medieval brick	19th century
F3	Fabric 48D	PT	19th century
		Post-Medieval Brick	

Table 1 Approximate dates for the features

6.2 Iron horseshoe and other finds

by Laura Pooley

A large and complete 19th-to 20th-century iron horseshoe was recovered from L3 (3). The horseshoe is a 'toe-clip rim shoe' (Sparkes 1976) and is unfullered with no calkins, 175mm long, 190mm wide, *c* 12mm thick, 715g.

A single piece of clinker (7g) was recovered from F3 (1).

6.3 Animal bone

by Adam Wightman

A single fragment (6g) of mandible (hinge) from a juvenile medium mammal (sheep or pig) was recovered from F3 (1).

7 Conclusion

While previous archaeological investigations at Maldon Hall Farm have uncovered substantial archaeological remains dating to around the 1st century AD, and despite its proximity to the moated medieval manorial site of Maldon Hall, during this evaluation excavations revealed only a ditch and a culvert, both dating to the 19th century, and an undatable posthole. OS mapping conducted during the latter part of that century indicates that the area in which all of these features were located was a enclosed area of land to the rear of the farm buildings, either a yard or garden. Both the culvert and the single posthole were positioned adjacent to an area of discoloured ground which may be a backfilled pond, while the ditch appears to have been used for drainage purposes.

8 Acknowledgements

CAT thanks E&M Design for commissioning and funding the work. The project was managed by C Lister, fieldwork was carried out by B Holloway with B Quinn. Figures are by C Lister, B Holloway and E Holloway. The project was monitored for ECCPS by Maria Medlycott.

9 References

Note: all CAT reports, except for DBAs, are available online in PDF format at http://cat.essex.ac.uk

Brown and Glazenbrook	2000	Research and Archaeology: A Framework for the Eastern Counties 2 – Research Agenda and Strategy. East Anglian Archaeology Occasional Paper 8
CAR 7	2000	Colchester Archaeological Report 7: Post-Roman pottery from excavations in Colchester, 1971-85, by J Cotter
CAT	2018	Health & Safety Policy
CAT	2019	Written Scheme of Investigation (WSI) for an archaeological evaluation at Steel Barn, Maldon Hall Farm, Spital Road, Maldon, Essex. CM9 6SQ
CIfA	2014a	Standard and Guidance for archaeological evaluation

CIfA 2014b ECCPS 2019		Standard and guidance for the collection, documentation, conservation and research of archaeological materials Brief for Archaeological Trial Trenching and Excavation at Steel		
		Barn, Maldon Hall Farm, Spital Road, Maldon, by M Medlycott		
English Heritage	2006	Recording historic buildings, a descriptive specification		
Gurney, D	2003	Standards for Field Archaeology in the East of England. East Anglian Archaeology Occasional Paper 14.		
Historic England	2016	Management of Research Projects in the Historic Environment (MoRPHE)		
Lavender, NJ	1991	'A Late Iron Age Burial Enclosure at Maldon Hall Farm, Essex: Excavations 1989', <i>Proceedings of the Prehistoric Society</i> 57 , 203-9.		
McComish, JM	2015	A Guide to Ceramic Building Materials: An Insight Report		
Medlycott, M	2011a	Research and Archaeology Revisited: A Revised Framework for the East of England. East Anglian Archaeology Occasional Paper 24.		
MHCLG RCHME	2018 1996	National Planning Policy Framework Recording historic buildings, a descriptive specification		
Ryan, P	1996	Brick in Essex from the Roman Conquest to the Reformation		
Sparkes, I G	1976	Old Horseshoes. Shire Album 19, Shire Publications Ltd.		

10 Abbreviations and glossary

CAT	Colchester Archaeological Trust
CBM	ceramic building material, ie brick/tile
CIfA	Chartered Institute for Archaeologists

clinker the stony residue from burnt coal or from a furnace context specific location of finds on an archaeological site ECCHEA Essex County Council Historic Environment Advisor

ECCPS Essex County Council Place Services
EHER Essex Historic Environment Record

feature (F) an identifiable thing like a pit, a wall, a drain: can contain 'contexts'

Iron Age period from 700 BC to Roman invasion of AD 43 layer (L) distinct or distinguishable deposit (layer) of material

medieval period from AD 1066 to c 1500 modern period from c AD 1800 to the present

natural geological deposit undisturbed by human activity

NGR National Grid Reference

OASIS Online AccesS to the Index of Archaeological InvestigationS,

http://oasis.ac.uk/pages/wiki/Main

peg-tile rectangular thin tile with peg-hole(s) used mainly for roofing, first appeared c

AD1200 and continued in use to present day, but commonly post-medieval

to modern

post-medieval from c AD 1500 to c 1800

Roman the period from AD 43 to *c* AD 410

section (abbreviation sx or Sx) vertical slice through feature/s or layer/s

WSI Written Scheme of Investigation

11 Contents of archive

Finds: none retained

Paper record

One A4 document wallet containing: The report (CAT Report 1397)

ECC evaluation brief, CAT written scheme of investigation

Original site record (feature and layer sheets, finds record, sections)

Site digital photos and log Inked section drawings

Digital record

The report (CAT Report 1397)

ECC evaluation brief, CAT written scheme of investigation Graphics
Site digital photos and log
Survey data

12 Archive deposition

The paper and digital archive is currently held by the Colchester Archaeological Trust at Roman Circus House, Roman Circus Walk, Colchester, Essex CO2 7GZ, but will be permanently deposited with Colchester Museum under accession code COLEM 2019.20.

© Colchester Archaeological Trust 2019

Distribution list:

E&M Design Maria Medlycott, ECC Place Services Historic Environment Advisor Essex Historic Environment Record, Essex County Council



Colchester Archaeological Trust

Roman Circus House, Roman Circus Walk, Colchester, Essex, CO2 7GZ

tel.: 01206 501785 email: <u>eh2@catuk.org</u>

Checked by: Philip Crummy

Date: 10.04.2019

Appendix 1 Context list

Context Number	Trench Number	Finds Number	Feature / layer type	Description	Date
L1	All	-	Concrete floor	-	Modern
L2	T2	-	?Concrete floor	-	Modern
L3	T2	3	Crush	Mix of CBM, stone and ?tarmac	Modern
L4	All	-	Natural	Firm, moist yellow/grey clay	Post-glacial
L5	T1		Remnant topsoil	Firm, moist medium grey silty-clay	Undatable
F1	T2	2	Culvert	Constructed from a single course of unfrogged bricks	Post-medieval (19th-century)
F2	T2	-	Posthole	Firm, moist medium/dark grey/blue clay	Undatable
F3	T1	1	Ditch	Firm, moist dark grey/brown silty-clay with charcoal flecks	Post-medieval (19th-century)

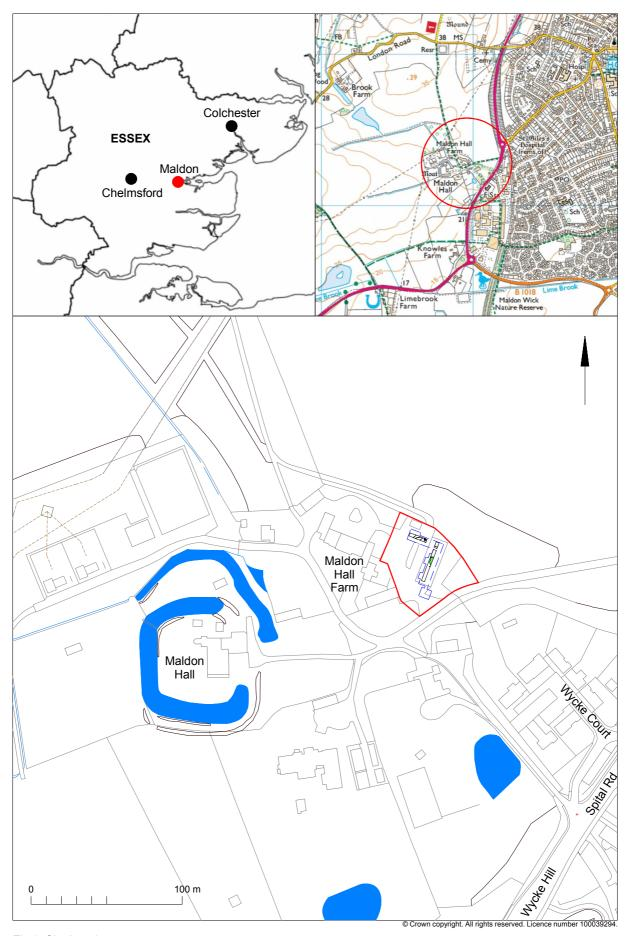


Fig 1 Site location.

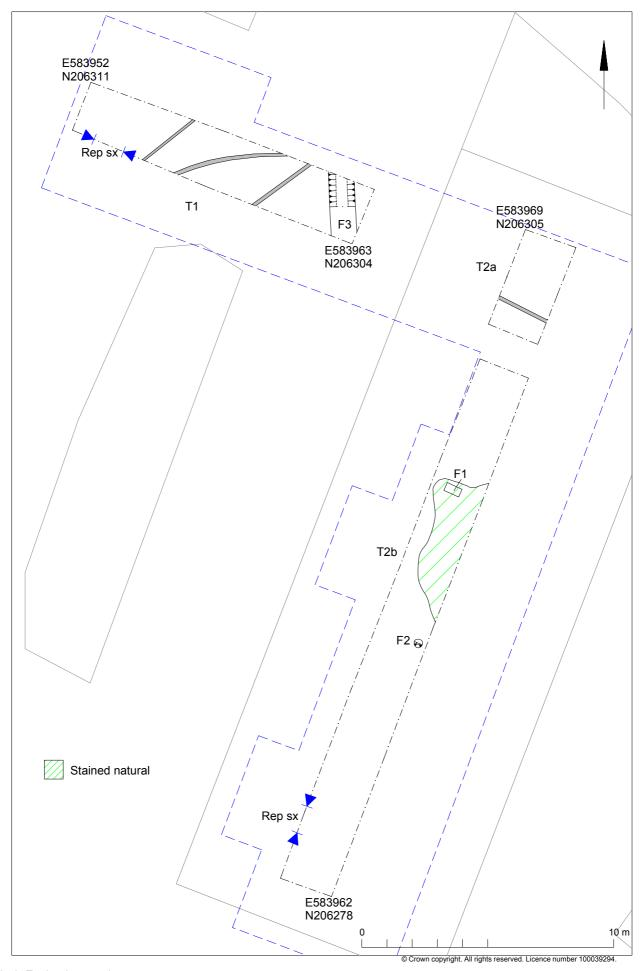


Fig 2 Evaluation results.

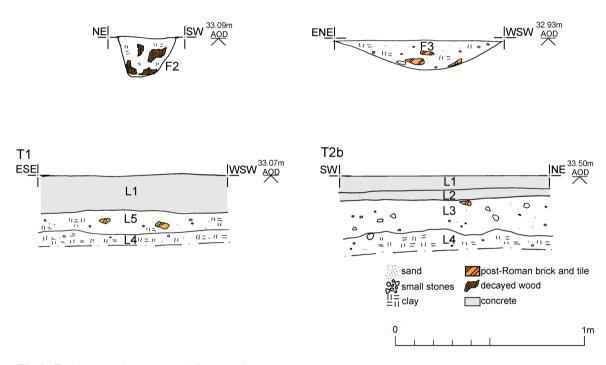


Fig 3 Feature and representative sections.

OASIS DATA COLLECTION FORM: England

List of Projects | Manage Projects | Search Projects | New project | Change your details | HER coverage | Change country | Log out

Printable version

OASIS ID: colchest3-345233

Project details

Archaeological Evalutation at Maldon Hall Farm, Spital Road, Maldon, Essex, Project name

CM9 6SQ: March 2019

Short description of the project

An archaeological evaluation of two trial-trenches was carried out at Maldon Hall Farm, Spital Road, Maldon, Essex in advance of the construction of three new dwellings. Despite being located next to a medieval manorial site and although previous archaeological work at Maldon Farm has revealed significant archaeological remains dating to the 1st century AD, this

investigation instead revealed relatively limited archaeological remains. These dated to the 19th century and consisted of a ditch, a posthole and a culvert.

Project dates Start: 19-03-2019 End: 20-03-2019

Previous/future

work

No / Not known

Any associated project reference

codes

Any associated project reference

codes

19/03d - Contracting Unit No.

MD64 - HER event no.

Any associated project reference

codes

COLEM: 2019.20 - Museum accession ID

Any associated project reference codes

colchest3-345233 - OASIS form ID

Type of project Field evaluation

Site status None

Current Land use Other 3 - Built over **DITCH Post Medieval** Monument type **CULVERT Post Medieval** Monument type POSTHOLE Uncertain Monument type Significant Finds **BRICK Post Medieval** Significant Finds PEG-TILE Medieval

Significant Finds PEG-TILE Post Medieval Significant Finds POTTERY Post Medieval

Significant Finds POTTERY Modern

Project location

Country England

Site location ESSEX MALDON MALDON Maldon Hall Farm, Spital Road, Maldon, Essex

Postcode CM6 9SQ Study area 0.24 Hectares

Site coordinates TL 83964 06288 51.724569245594 0.663885255905 51 43 28 N 000 39 49 E

Point

Height OD / Depth Min: 32.76m Max: 33.22m

Project creators

Name of Col Organisation

Colchester Archaeological Trust

Project brief originator

HEM Team Officer, ECC

Project design

Sarah Carter

originator

Project

Chris Lister

director/manager

Project supervisor Ben Holloway

Type of

Developer

sponsor/funding

body

Project archives

Physical Archive

Exists?

No

Digital Archive

recipient

Colchester Museum

Digital Archive ID C

COLEM: 2019.20

Digital Media available

"Images raster / digital photography", "Survey", "Text"

Paper Archive recipient

Colchester Museum

Paper Archive ID

COLEM: 2019.20

'

GOLEIVI. 2019.2

Paper Media available

"Context sheet","Drawing","Photograph","Report"

Project bibliography 1

Grey literature (unpublished document/manuscript)

Publication type

Title Archaeological evaluaton at Maldon Hall Farm, Spital Road, Maldon, Essex,

CM9 6SQ: March 2019

Author(s)/Editor(s) Hicks, E.

CAT Report 1397

Other bibliographic details

Date 2019

Issuer or publisher Colchester Archaeological Trust

Place of issue or

Colchester

publication

Description A4 loose-leaf ring-bound URL http://cat.essex.ac.uk

Entered by Dr Elliott Hicks (eh2@catuk.org)

Entered on 11 April 2019

OASIS:

Please e-mail Historic England for OASIS help and advice © ADS 1996-2012 Created by Jo Gilham and Jen Mitcham, email Last modified Wednesday 9 May 2012 Cite only: http://www.oasis.ac.uk/form/print.cfm?id=348685 for this page

Cookies Privacy Policy