# Archaeological monitoring at 55 Audley Road, Colchester, Essex, CO3 3TZ

#### **March 2018**



#### by Dr Elliott Hicks

figures by Ben Holloway and Emma Holloway fieldwork by Alec Wade

# Commissioned by Ian Johnson (Duncan, Clark & Beckett Architects) on behalf of Mr and Mrs Holt

NGR: TL 98175 24174 (centre) Planning reference: 171548 CAT project ref.: 17/09f

Colchester Museum accession code: COLEM 2017.125

CHER ref: ECC4078

OASIS reference: colchest3-295510



#### **Colchester Archaeological Trust**

Roman Circus House Roman Circus Walk, Colchester, Essex CO2 7GZ

tel.: 01206 501785 email: lp@catuk.org

CAT Report 1260 April 2018

#### **Contents**

| 1  | Summary                    | 1 |
|----|----------------------------|---|
| 2  | Introduction               | 1 |
| 3  | Archaeological background  | 1 |
| 4  | Aims                       | 2 |
| 5  | Results                    | 2 |
| 6  | Finds                      | 3 |
| 7  | Discussion                 | 3 |
| 8  | Acknowledgements           | 3 |
| 9  | References                 | 3 |
| 10 | Abbreviations and glossary | 4 |
| 11 | Contents of archive        | 4 |
| 12 | Archive deposition         | 4 |

Figures after p5

Appendix 1 CAT WSI Appendix 2 OASIS Summary

#### List of photographs and figures

Cover: general site shot

Photograph 1 Western part of extension – looking south 2

Fig 1 Site location
Fig 2 Results
Fig 3 Representative sections

#### 1 Summary

Archaeological monitoring was carried out at 55 Audley Road during groundworks for alterations and extensions to the existing property. The development site is located within the Late Iron Age oppidum of Camulodunum and close to an area of Roman burials. No significant archaeological features were uncovered.

#### 2 Introduction (Fig 1)

This report presents the results of archaeological monitoring at 55 Audley Road, Colchester, Essex, which was carried out during 26th – 27th March 2018. The work was commissioned by Ian Johnson of Duncan, Clark & Beckett Architects on behalf of Mr and Mrs Holt, during groundworks for alterations and extensions to the existing property and was undertaken by Colchester Archaeological Trust (CAT).

In response to consultation with Colchester Borough Council Planning Services (CBCPS), Colchester Borough Council Archaeological Advisor Jess Tipper advised that in order to establish the archaeological implications of this application, the applicant should be required to commission a scheme of archaeological investigation in accordance with paragraphs 128, 129 and 132 of the *National Planning Policy Framework* (DCLG 2012).

All archaeological work was carried out in accordance with a *Brief for Continuous Archaeological Recording*, detailing the required archaeological work, written by Jess Tipper (CBCPS 2017), and a written scheme of investigation (WSI) prepared by CAT in response to the brief and agreed with CBCPS (CAT 2017).

In addition to the brief and WSI, all fieldwork and reporting was done in accordance with English Heritage's *Management of Research Projects in the Historic Environment (MoRPHE)* (English Heritage 2006), and with *Standards for field archaeology in the East of England* (EAA **14** and **24**). This report mirrors standards and practices contained in the Institute for Archaeologists' *Standard and guidance for archaeological watching briefs* (CIfA 2014a) and *Standard and guidance for the collection, documentation, conservation and research of archaeological materials* (CIfA 2014b).

#### 3 Archaeological background

The following archaeological background draws on the major published sources for Colchester archaeology (listed below), and also on the Colchester Historic Environment Record (CHER) accessed via Colchester Heritage Explorer.

The development site is located in an area rich in archaeological remains. It lies within the Late Iron Age *oppidum* of Camulodunum, which was defined by a system of defensive dykes. Each dyke consisted of a V-shaped ditch with a simple bank behind, constructed so that the inner face of the ditch continued as the outer face of the bank (Crummy 1997, 14). Moat Farm Dyke (MCC2099) is located 440m west (*CAR* **11**, 34), with Heath Farm Dyke (MCC2101) and Prettygate Dyke (MCC1742) also close-by.

It is also situated to the south of known Roman cemeteries that cluster around the former Roman roads radiating out of Colchester. One of these roads, linking the town to Gosbecks, is projected to run through the gardens between Audley Road and Maldon Road (130m east of the site). It is likely that Roman burials or buildings will be aligned to the orientation of this road. Finds recovered in the immediate vicinity include Roman coins from the rear gardens of 12 and 22 Audley Road (MCC1273 and MCC1302).

A substantial Roman temple complex (Temple 6) was also partly excavated in 1947 (MCC8407). It is located c 250m N/NNE of the site, in the playing fields of the Colchester Royal Grammar School (Hull 1958). Two votive plaques and a figurine of a

stag found during excavations show that the temple was erected to Silvanus, god of war and hunting (Crummy 1997, 107).

No significant archaeological features or horizons were identified during recent archaeological investigations at 20 Irvine Road (CAT Report 867), 40 Irvine Road (CAT Report 860), 10 Audley Road (CAT Report 813) or during a small evaluation on the Colchester Royal Grammar School playing fields (off Athelstan Road) (CAT Report 180).

An anti-tank ditch and defence line dating to World War II is also located approximately 335m south-west (MCC8706).

#### 4 Aims

Archaeological monitoring was undertaken at 55 Audley Road due to the potential presence of archaeological deposits associated with the Late Iron Age *oppidum* of Camulodunum and structures or burials situated along the route of the Gosbecks-Colchester Roman road, which is projected to run through gardens between Audley Road and Maldon Road.

#### 5 Results (Figs 2-3)

A CAT archaeologist supervised the excavation of approximately 19.2m of foundation trenching, measuring 0.6m wide by 1m deep, to the rear of the house, and a soakaway measuring 1.2m by 1.2m and 1.4m in depth.

The foundation trench was excavated through three layers. Modern topsoil (L1, c 0.3-0.36m thick, soft, moist dark grey/brown silty-clay with rare CBM fleck inclusions). Beneath this lay subsoil (L2, c 0.34-0.49m thick, soft, moist/wet, medium grey/brown sandy-silty-clay with very rare CBM piece inclusions) which sealed natural (L3, hard, dry/moist medium orange/brown sands and gravel, encountered at a depth of c 0.68-0.78m below current ground level).

No significant archaeological features were identified.



**Photograph 1** Western part of extension – looking south

The soakaway was excavated through L1 and L2 onto L3 (encountered at a depth of 1.02-1.05m).

No significant archaeological features were identified.

#### 6 Finds

by Stephen Benfield

The finds consist of a single piece of orange coloured Roman brick/tile (thickness 30 mm, 136 g) and a pottery sherd from a modern flowerpot (8 g) dated to the 19th-early 20th century (*CAR* **7**, Fabric 51B). Both were recovered from L2.

#### 7 Discussion

Archaeological monitoring was undertaken at this site due to the location of the site within the Late Iron Age *oppidum* of Camulodunum, its proximity to the Colchester-Gosbecks Roman Road and known areas of Roman burials. Despite being located within a site of considerable archaeological interest, however, there were no significant archaeological remains.

#### 8 Acknowledgements

CAT thanks Ian Johnson of Duncan, Clark & Beckett Architects and Mr and Mrs Holt for commissioning and funding the work. The project was managed by C Lister and carried out by A Wade. Figures were prepared by B Holloway and E Holloway. The project was monitored for the CBCPS by Jess Tipper.

#### 9 References

| Note: all CAT reports, except for DBAs, are available online in PDF format at |       |                                                                       |  |  |  |  |  |
|-------------------------------------------------------------------------------|-------|-----------------------------------------------------------------------|--|--|--|--|--|
| http://cat.essex.ac.uk                                                        |       |                                                                       |  |  |  |  |  |
| Brown, D                                                                      | 2007  | Archaeological Archives: A guide to best practice in creation,        |  |  |  |  |  |
|                                                                               |       | compilation, transfer and curation                                    |  |  |  |  |  |
| CAR <b>7</b>                                                                  | 2000  | Colchester Archaeological Report 7: Post-Roman pottery from           |  |  |  |  |  |
|                                                                               |       | excavations in Colchester, 1971-85 by John Cotter                     |  |  |  |  |  |
| CAR 9                                                                         | 1993  | Colchester Archaeological Report 9: Excavations of Roman and later    |  |  |  |  |  |
|                                                                               |       | cemeteries, churches and monastic sites in Colchester, 1971-85 by N   |  |  |  |  |  |
|                                                                               |       | Crummy, P Crummy & C Crossan                                          |  |  |  |  |  |
| CAR <b>11</b>                                                                 | 1995  | Colchester Archaeological Report <b>11</b> : Camunlodunum 2 by C F C  |  |  |  |  |  |
|                                                                               |       | Hawkes and P Crummy                                                   |  |  |  |  |  |
| CAT                                                                           | 2014  | Health & Safety Policy                                                |  |  |  |  |  |
| CAT Report 180                                                                | 2002  | An archaeological evaluation on Colchester Royal Grammar School       |  |  |  |  |  |
|                                                                               |       | playing fields (off Athelstan Road, Colchester, Essex: February 2002  |  |  |  |  |  |
| CAT Report 813                                                                | 2015  | An archaeological watching brief at 10 Audley Road, Colchester,       |  |  |  |  |  |
|                                                                               |       | Essex: February 2015                                                  |  |  |  |  |  |
| CAT Report 860                                                                | 2015  | Archaeological monitoring and recording: 40 Irvine Road, Colchester,  |  |  |  |  |  |
|                                                                               |       | Essex, August 2015                                                    |  |  |  |  |  |
| CAT Report 867                                                                | 2015  | Archaeological monitoring and recording: 20 Irvine Road, Colchester,  |  |  |  |  |  |
|                                                                               |       | Essex, CO3 0TR, July 2015                                             |  |  |  |  |  |
| CBCPS                                                                         | 2017  | Brief for continuous archaeological monitoring and recording at 55    |  |  |  |  |  |
|                                                                               |       | Audley Road, Colchester, CO3 3TZ, by J Tipper                         |  |  |  |  |  |
| CIfA                                                                          | 2014a | Standard and Guidance for an archaeological watching brief            |  |  |  |  |  |
| CIfA                                                                          | 2014b | Standard and guidance for the collection, documentation,              |  |  |  |  |  |
|                                                                               | 4007  | conservation and research of archaeological materials                 |  |  |  |  |  |
| Crummy, P                                                                     | 1997  | City of Victory. The Story of Colchester – Britain's first Roman town |  |  |  |  |  |
| DCLG                                                                          | 2012  | National Planning Policy Framework                                    |  |  |  |  |  |
| English Heritage                                                              | 2006  | Management of Research Projects in the Historic Environment (MoRPHE)  |  |  |  |  |  |
| Gurney, D                                                                     | 2003  | Standards for field archaeology in the East of England. East Anglian  |  |  |  |  |  |
|                                                                               |       | Archaeology Occasional Papers 14 (EAA 14).                            |  |  |  |  |  |
|                                                                               |       | 5,, , , , , , , , , , , , , , , ,                                     |  |  |  |  |  |

Medlycott, M 2011 Research and archaeology revisited: A revised framework for the East

of England. East Anglian Archaeology Occasional Papers 24 (EAA 24)

#### 10 Abbreviations and glossary

CAT Colchester Archaeological Trust

CBCPS Colchester Borough Council Planning Services
CHER Colchester Historic Environment Record
ClfA Chartered Institute for Archaeologists

context specific location of finds on an archaeological site

feature (F) an identifiable thing like a pit, a wall, a drain: can contain 'contexts'

Iron Age period from 700 BC to Roman invasion of AD 43 layer (L) distinct or distinguishable deposit (layer) of material

modern period from c AD 1800 to the present

natural geological deposit undisturbed by human activity

NGR National Grid Reference

OASIS Online AccesS to the Index of Archaeological InvestigationS,

http://oasis.ac.uk/pages/wiki/Main

Roman the period from AD 43 to c AD 410

Section (abbreviation sc or Sx) vertical slice through feature/s or layer/s

wsi written scheme of investigation

#### 11 Contents of archive

Finds: n/a

Paper and digital record

One A4 document wallet containing: The report (CAT Report 1260)

CBCPS evaluation brief, CAT written scheme of investigation Original site record (feature and layer sheets, finds record, plans)

Site digital photos and log, architectural plans, attendance register, risk assessment

#### 12 Archive deposition

The paper and digital archive is currently held by the Colchester Archaeological Trust at Roman Circus House, Roman Circus Walk, Colchester, Essex, CO2 7GZ, but will be permanently deposited with Colchester Museum under accession code: COLEM 2017.125.

© Colchester Archaeological Trust 2018

#### **Distribution list**

Ian Johnson (Duncan, Clark & Beckett Architects) Mr and Mrs Holt Jess Tipper, Colchester Borough Council Planning Services **Essex Historic Environment Record** 



#### **Colchester Archaeological Trust**

Roman Circus House Roman Circus Walk, Colchester, Essex CO2 7GZ

tel.: 01206 501785 lp@catuk.org email:

Checked by: Howard Brooks Date: 25.04.2018

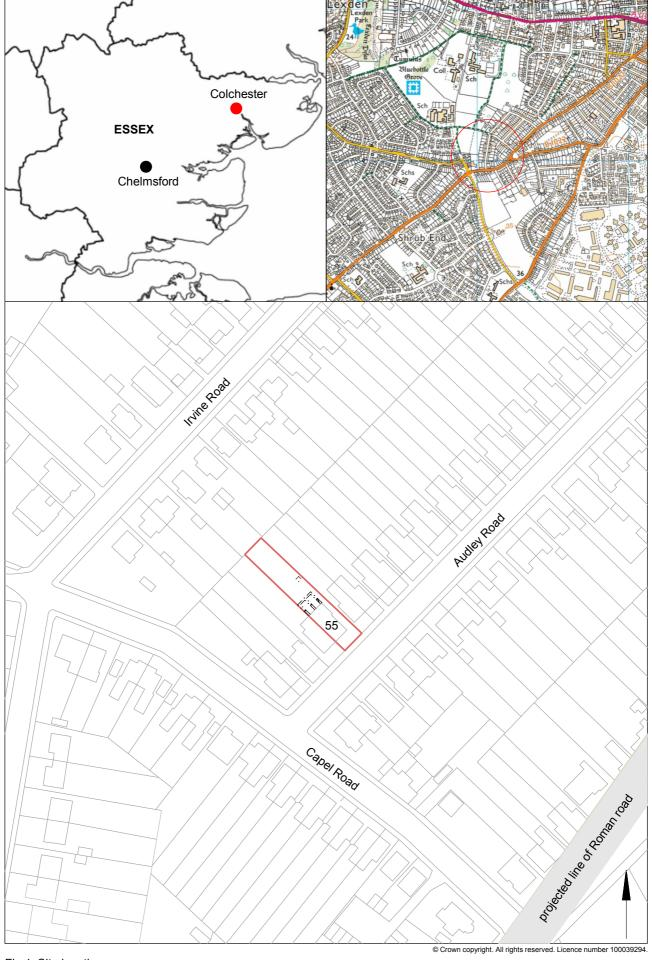


Fig 1 Site location.

0 50 m

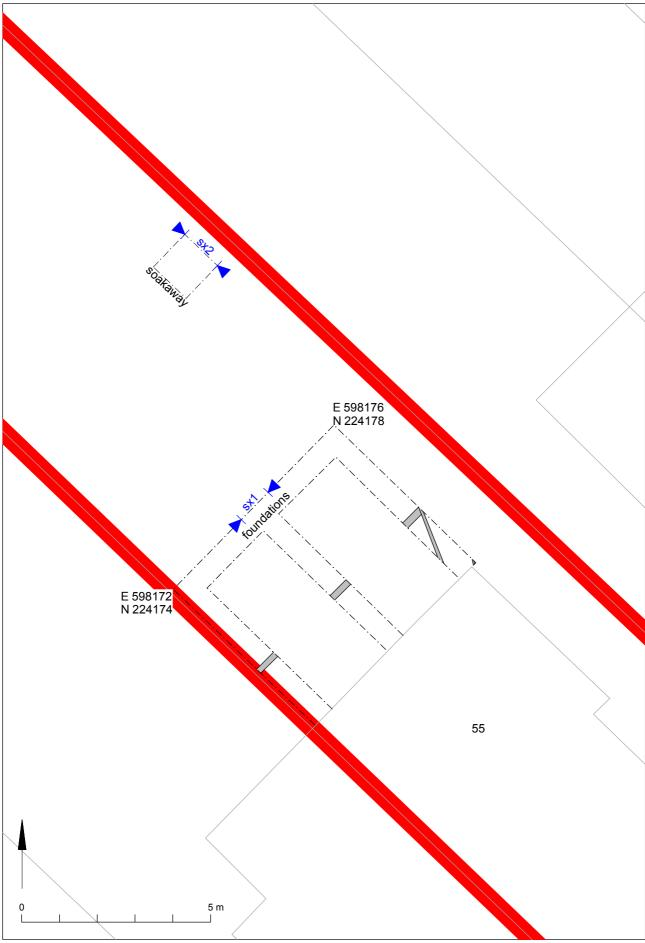


Fig 2 Results

© Crown copyright. All rights reserved. Licence number 100039294.

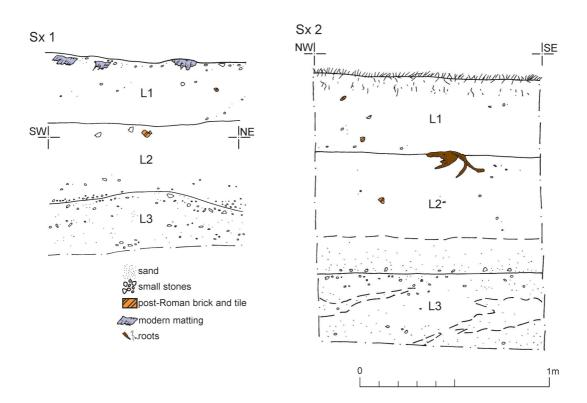


Fig 3 Representative sections.

### Essex Historic Environment Record/ Essex Archaeology and History

#### **Summary sheet**

| Address: 55 Audley Road, Colchester, Essex, CO3 3TZ                                                                                                                                                                                                                                                                                        |                                                                                     |  |  |  |
|--------------------------------------------------------------------------------------------------------------------------------------------------------------------------------------------------------------------------------------------------------------------------------------------------------------------------------------------|-------------------------------------------------------------------------------------|--|--|--|
| Parish: Colchester                                                                                                                                                                                                                                                                                                                         | District: Colchester                                                                |  |  |  |
| NGR: TL 98175 24174 (centre)                                                                                                                                                                                                                                                                                                               | Site code: CAT project ref.: 17/09f CHER ref: ECC4078 OASIS ref: colchest3-295510   |  |  |  |
| Type of work: Monitoring                                                                                                                                                                                                                                                                                                                   | Site director/group: Colchester Archaeological Trust                                |  |  |  |
| Date of work:<br>26th-27th March 2018                                                                                                                                                                                                                                                                                                      | Size of area investigated:<br>0.03 ha                                               |  |  |  |
| Location of curating museum: Colchester museum accession code COLEM: 2017.125                                                                                                                                                                                                                                                              | Funding source:<br>Owner                                                            |  |  |  |
| Further seasons anticipated? Not known                                                                                                                                                                                                                                                                                                     | Related CHER/SMR number:<br>EHER 11626, 11627, 11639, 13128, 16486;<br>UAD 924, 932 |  |  |  |
| Final report: CAT Report 1260                                                                                                                                                                                                                                                                                                              |                                                                                     |  |  |  |
| Periods represented: -                                                                                                                                                                                                                                                                                                                     |                                                                                     |  |  |  |
| Summary of fieldwork results: Archaeological monitoring was carried out at 55 Audley Road in advance of alterations and extensions to the existing property. The development site is located within the Late Iron Age oppidum of Camulodunum and close to an area of Roman burials. No significant archaeological features were uncovered. |                                                                                     |  |  |  |
| Previous summaries/reports: None                                                                                                                                                                                                                                                                                                           |                                                                                     |  |  |  |
| CBC monitor: Jess Tipper                                                                                                                                                                                                                                                                                                                   |                                                                                     |  |  |  |
| Keywords: -                                                                                                                                                                                                                                                                                                                                | Significance: -                                                                     |  |  |  |
| Author of summary: Dr Elliott Hicks                                                                                                                                                                                                                                                                                                        | Date of summary:<br>April 2018                                                      |  |  |  |

# Written Scheme of Investigation (WSI) for continuous archaeological recording at 55 Audley Road, Colchester, Essex, CO3 3TZ

**NGR:** TL 98175 24174 (centre)

Planning references: 171548

Commissioned by: Ian Johnson (Duncan, Clark & Beckett Architects)

On behalf of: Mr and Mrs Holt

**Curating museum:** Colchester

Museum accession code: tbc

CHER number: tbc

CAT project code: 17/09f

OASIS project number: colchest3-295510

Site manager: Chris Lister

**CBC monitor:** Jess Tipper

This WSI written: 12.9.2017



COLCHESTER ARCHAEOLOGICAL TRUST, Roman Circus House, Roman Circus Walk, Colchester, Essex, CO2 7GZ

tel: 01206 501785 email: <u>lp@catuk.org</u>

#### Site location and description

The proposed development site lies approximately 2km southwest of Colchester Town Centre at 55 Audley Road, Colchester, close to the junction with Capel Road (Fig 1). Site centre is NGR TL 98175 24174.

#### **Proposed work**

The development comprises alterations and extensions to the existing property.

#### Archaeological background

The following archaeological background draws on the major published sources for Colchester archaeology (listed below), and also on the Colchester Historic Environment Record (CHER, formerly the UAD (Urban Archaeological Database)) and the Essex Historic Environment Record (EHER).

The development site is located in an area rich in archaeological remains. It lies within the Late Iron Age *oppidum* of Camulodunum, which was defined by a system of defensive dykes. Each dyke consisted of a V-shaped ditch with a simple bank behind, constructed so that the inner face of the ditch continued as the outer face of the bank (Crummy 1997, 14). Moat Farm Dyke (EHER 11627) is located 440m west (*CAR* 11, 34), with Heath Farm Dyke (EHER 11626) and Prettygate Dyke (EHER 11639) also close-by.

It is also situated to the south of known Roman cemeteries that cluster around the former Roman roads radiating out of Colchester. One of these roads, linking the town to Gosbecks, is projected to run through the gardens between Audley Road and Maldon Road (130m east of the site). It is likely that Roman burials or buildings will be aligned to the orientation of this road. Finds recovered in the immediate vicinity include Roman coins from the rear gardens of 12 and 22 Audley Road (UAD 924 & 932).

A substantial Roman temple complex (Temple 6) was also partly excavated in 1947 (EHER 13128). It is located c 250m N/NNE of the site, in the playing fields of the Colchester Royal Grammar School (Hull 1958). Two votive plaques and a figurine of a stag found during excavations show that the temple was erected to Silvanus, god of war and hunting (Crummy 1997, 107).

No significant archaeological features or horizons were identified during recent archaeological investigations at 20 Irvine Road (CAT Report 867), 40 Irvine Road (CAT Report 860), 10 Audley Road (CAT Report 813) or during a small evaluation on the Colchester Royal Grammar School playing fields (off Athelstan Road) (CAT Report 180).

An anti-tank ditch and defence line dating to World War II is also located approximately 335m southwest (EHER 16486).

#### Planning background

A planning application was made to Colchester Borough Council in June 2017 (application No.171548) proposing alterations and extension to the existing property.

As the site lies within an area highlighted by the EHER / CHER as having a high potential for archaeological deposits, an archaeological condition was recommended by the Colchester Borough Council Archaeological Advisor (CBCAA). The recommended archaeological condition is based on the guidance given in the *National Planning Policy Framework* (DCLG 2012).

#### Requirement for work

The required archaeological work is for continuous archaeological monitoring and recording of all groundworks. Details are given in a Project Brief written by CBCAA (CBC 2017).

Specifically:

The monitoring and recording is being undertaken to identify and record any surviving archaeological deposits that may exist on site.

If unexpected remains are encountered the CBCAA will be informed immediately and the CBCAA will decide if amendments to the brief are required to ensure adequate provision for archaeological recording.

#### General methodology

All work carried out by CAT will be in accordance with:

- professional standards of the Chartered Institute for Archaeologists, including its Code of Conduct (CIfA 2014a, b)
- Standards and Frameworks published by East Anglian Archaeology (Gurney 2003, Medlycott 2011)
- relevant Health & Safety guidelines and requirements (CAT 2014)
- the Project Brief issued by the CBCAA (CBC 2017).

Professional CAT field archaeologists will undertake all specified archaeological work, for which they will be suitably experienced and qualified.

Notification of the supervisor/project manager's name and the start date for the project will be provided to CBCAA one week before start of work.

Unless it is the responsibility of other site contractors, CAT will study mains service locations and avoid damage to these.

At the start of work (immediately before fieldwork commences) an OASIS online record http://ads.ahds.ac.uk/project/oasis/ will be initiated and key fields completed on Details, Location and Creators forms. At the end of the project all parts of the OASIS online form will be completed for submission to EHER. This will include an uploaded .PDF version of the entire report.

A project or site code will be sought from the curating museum. This code will be used to identify the project archive when it is deposited at the curating museum.

#### **Staffing**

The number of field staff for this project is estimated as follows: One CAT officer for the duration of the groundworks.

#### Monitoring methodology

There will be sufficient on-site attendance by CAT staff to maintain a watch on all contractors' ground works to record, excavate or sample (as necessary) any archaeological features or deposits.

All topsoil removal and ground reduction will be done with a toothless bucket.

If archaeological features or deposits are uncovered, time will be allowed for these to be planned and recorded.

If any features or deposits uncovered are to be destroyed by the proposed development, time will be allowed for these features to be excavated by hand. This includes a 50% sample of discrete features (pits, etc), 10% of linear features (ditches, etc) and 100% of all complex features and burials (see Human Remains policy below).

Fast hand-excavation techniques involving (for instance) picks, forks and mattocks will not be used on complex stratigraphy.

A metal detector will be used to examine spoil heaps, and the finds recovered.

Individual records of excavated contexts, layers, features or deposits will be entered on proforma record sheets. Registers will be compiled of finds, small finds and soil samples.

#### Site surveying

Normal scale for archaeological site plans and sections is 1:20 and 1:10 respectively, unless circumstances indicate that other scales would be more appropriate.

The site grid will be tied into the National Grid. Corners of excavation areas and trenches will be located by NGR coordinates.

#### **Environmental sampling policy**

CAT has an arrangement with Val Fryer/Lisa Gray whereby any potentially rich environmental layers or features will be appropriately sampled as a matter of course, but only if they are datable. Any processing and reporting will be done by VF/LG. If any complex or outstanding deposits are encountered, VF/LG will be asked onto site to advise. EH Regional Adviser is available for further advice.

#### **Human remains**

CAT follows the policy of leaving human remains *in situ* unless there is a clear indication that the remains are in danger of being compromised as a result of their exposure. If circumstances indicated it were prudent or necessary to remove remains from the site during the monitoring, the following criteria would be applied; if it is clear from their position, context, depth, or other factors that the remains are ancient, then normal procedure is to apply to the Department of Justice for a licence to remove them. In that case, conditions laid down by the license will be followed. If it seems that the remains are not ancient, then the coroner, the client, and CBCAA will be informed, and any advice and/or instruction from the coroner will be followed.

#### Photographic record

Will include both general and feature-specific photographs, the latter with scale and north arrow. A photo register giving context number, details, and direction of shot will be prepared on site, and included in site archive.

#### **Finds**

All significant finds will be retained.

All finds, where appropriate, will be washed and marked with site code and context number.

Stephen Benfield (CAT) normally writes our finds reports. Some categories of finds are automatically referred to other CAT specialists:

<u>small finds, metalwork, coins,</u> etc: Laura Pooley <u>animal bones</u> (small groups): Adam Wightman flints: Adam Wightman

or to outside specialists:

animal bones (large groups) and human remains: Julie Curl (Sylvanus)

environmental processing and reporting: Val Fryer / Lisa Gray

conservation of finds: staff at Colchester Museum / Laura Ratcliffe (LR Conservation)

Other specialists whose opinion can be sought on large or complex groups include:

Roman brick/tile: Ernest Black

Roman glass: Hilary Cool Prehistoric pottery: Paul Sealey

Other: EH Regional Adviser in Archaeological Science (East of England).

All finds of potential treasure will be removed to a safe place, and the coroner informed immediately, in accordance with the rules of the Treasure Act 1996. The definition of treasure is given in pages 3-5 of the Code of Practice of the above act. This refers primarily to gold or silver objects.

Requirements for conservation and storage of finds will be agreed with the appropriate museum prior to the start of work, and confirmed to CBCAA.

#### Results

Notification will be given to CBCAA when the fieldwork has been completed.

An appropriate archive will be prepared to minimum acceptable standards outlined in *Management of Research Projects in the Historic Environment* (English Heritage 2006).

The report will be submitted within 6 months of the end of fieldwork, with a copy supplied to CBCAA as a PDF.

The report will contain:

- Location plan of the groundworks in relation to the proposed development. At least two corners of the site will be given 10 figure grid references.
- Section/s drawings showing depth of deposits from present ground level with Ordnance Datum, vertical and horizontal scale.
- Archaeological methodology and detailed results including a suitable conclusion and discussion and results referring to Regional Research Frameworks (Medlycott 2011).
- · All specialist reports or assessments
- A concise non-technical summary of the project results.

An EHER summary sheet will also be completed within four weeks and supplied to CBCAA.

Results will be published, to at least a summary level (i.e. round-up in *Essex Archaeology & History*) in the year following the archaeological field work. An allowance will be made in the project costs for the report to be published in an adequately peer reviewed journal or monograph series

#### **Archive deposition**

It is a policy of Colchester Borough Council that the integrity of the site archive be maintained (i.e. all finds and records should be properly curated by a single organisation), with the archive available for public consultation. To achieve this desired aim it is assumed that the full archive will be deposited in Colchester Museums *unless otherwise agreed in advance*. (A full *copy* of the archive shall in any case be deposited).

By accepting this WSI, the client agrees to deposit the archive, including all artefacts, at Colchester & Ipswich Museum.

The requirements for archive storage will be agreed with the curating museum.

If the finds are to remain with the landowner, a full copy of the archive will be housed with the curating museum.

The archive will be deposited with Colchester & Ipswich Museum within 3 months of the completion of the final publication report, with a summary of the contents of the archive supplied to CBCAA.

#### **Monitoring**

References

CBCAA will be responsible for monitoring progress and standards throughout the project, and will be kept regularly informed during fieldwork, post-excavation and publication stages.

Notification of the start of work will be given to CBCAA one week in advance of its commencement.

Any variations in this WSI will be agreed with CBCAA prior to them being carried out.

CBCAA will be notified when the fieldwork is complete.

The involvement of CBCAA shall be acknowledged in any report or publication generated by this project.

| 11010101100         | 3     |                                                                                                                                                                     |
|---------------------|-------|---------------------------------------------------------------------------------------------------------------------------------------------------------------------|
| Brown, D            | 2007  | Archaeological Archives: A guide to best practice in creation, compilation, transfer and curation                                                                   |
| CAR 9               | 1993  | Colchester Archaeological Report 9: Excavations of Roman and later cemeteries, churches and monastic sites in Colchester, 1971-85 by N Crummy, P Crummy & C Crossan |
| CAR 11              | 1995  | Colchester Archaeological Report 11: Camunlodunum 2 by C F C Hawkes and P Crummy                                                                                    |
| CAT                 | 2014  | Health & Safety Policy                                                                                                                                              |
| CAT Report<br>180   | 2002  | An archaeological evaluation on Colchester Royal Grammar School playing fields (off Athelstan Road, Colchester, Essex: February 2002                                |
| CAT Report<br>813   | 2015  | An archaeological watching brief at 10 Audley Road, Colchester, Essex: February 2015                                                                                |
| CAT Report<br>860   | 2015  | Archaeological monitoring and recording: 40 Irvine Road, Colchester, Essex, August 2015                                                                             |
| CAT Report<br>867   | 2015  | Archaeological monitoring and recording: 20 Irvine Road, Colchester,<br>Essex, CO3 0TR, July 2015                                                                   |
| CBCPS               | 2017  | Brief for continuous archaeological monitoring and recording at 55 Audley Road, Colchester, CO3 3TZ, by J Tipper                                                    |
| CIfA                | 2014a | Standard and Guidance for an archaeological watching brief                                                                                                          |
| CIfA                | 2014b | Standard and guidance for the collection, documentation, conservation and research of archaeological materials                                                      |
| Crummy, P           | 1997  | City of Victory. The Story of Colchester – Britain's first Roman town                                                                                               |
| DCLG                | 2012  | National Planning Policy Framework                                                                                                                                  |
| English<br>Heritage | 2006  | Management of Research Projects in the Historic Environment (MoRPHE)                                                                                                |

Archaeology Occasional Papers 14 (EAA 14).

Standards for field archaeology in the East of England. East Anglian

Research and archaeology revisited: A revised framework for the East of England. East Anglian Archaeology Occasional Papers 24 (EAA **24**)

#### L Pooley

Gurney, D

Medlycott, M



Colchester Archaeological Trust Roman Circus House Roman Circus Walk Colchester Essex CO2 2GZ

2003

2011

tel: 01206 501785 email: lp@catuk.org

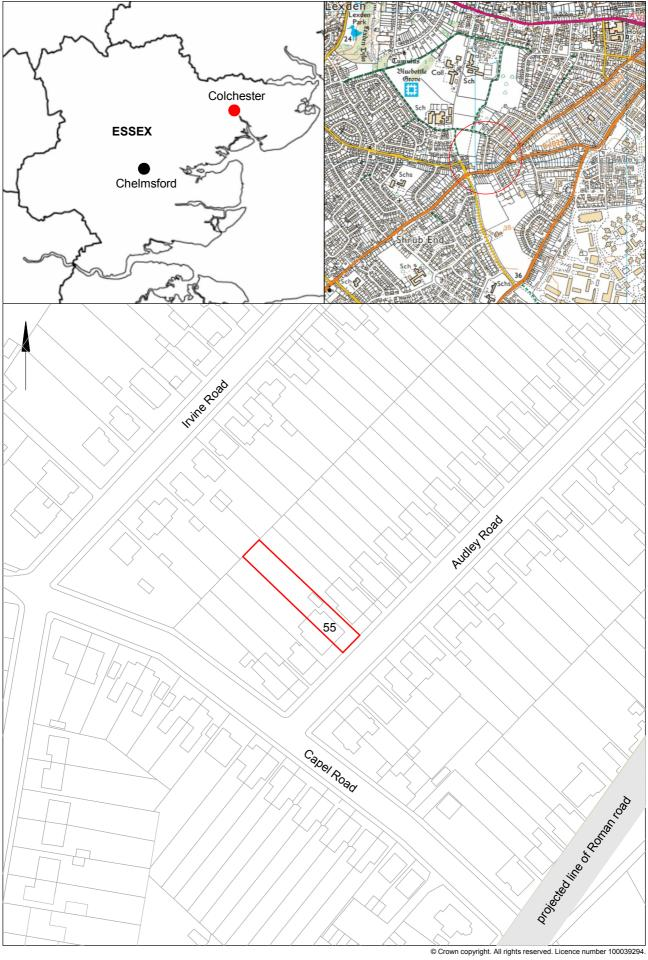


Fig 1 Site location.

0 50 m

## OASIS DATA COLLECTION FORM: **England**

List of Projects | Manage Projects | Search Projects | New project | Change your details | HER coverage | Change country | Log out

#### Printable version

OASIS ID: colchest3-295510

#### **Project details**

Project name Archaeological monitoring and recording at 55 Audley Road, Colchester,

Essex, CO3 3TZ

Short description of

the project

Archaeological monitoring was carried out at 55 Audley Road during groundworks for alterations and extensions to the existing property. The

development site is located within the Late Iron Age oppidum of Camulodunum and close to an area of Roman burials. No significant

archaeological features were uncovered.

Start: 26-03-2018 End: 27-03-2018 Project dates

Previous/future work No / Not known

Any associated

project reference

codes

17/09f - Contracting Unit No.

Any associated project reference

codes

ECC4078 - HER event no.

Any associated project reference

codes

COLEM 2017.125 - Museum accession ID

Any associated project reference

codes

171548 - Planning Application No.

Type of project

Recording project

None

Site status

Residential 1 - General Residential Current Land use

Investigation type

""Watching Brief""

Prompt

Planning condition

**Project location** 

Country England

Site location ESSEX COLCHESTER COLCHESTER 55 Audley Road

Postcode CO3 3TZ

1 of 3 26/04/18 09:09 Study area 0.03 Hectares

Site coordinates TL 98175 24174 51.880334016288 0.879622485395 51 52 49 N 000 52

46 E Point

**Project creators** 

Name of Organisation Colchester Archaeological Trust

Project brief originator

CBC Archaeological Officer

Project design originator

Laura Pooley

Project

director/manager

Chris Lister

Project supervisor

Nigel Rayner

Type of sponsor/funding

body

Owner

**Project archives** 

**Physical Archive** 

Exists?

No

Digital Archive recipient

Colchester Museum

Digital Archive ID

COLEM 2017.125

Digital Media available

"Images raster / digital photography"

Paper Archive

recipient

Colchester Museum

Paper Archive ID

COLEM 2017.125

Paper Media available

"Context sheet","Drawing","Miscellaneous

Material", "Photograph", "Report"

**Project** bibliography 1

Grey literature (unpublished document/manuscript)

Publication type

Title Archaeological monitoring at 55 Audley Road, Colchester, Essex, CO3

3TZ: March 2018

CAT Report 1260

Author(s)/Editor(s) Hicks, E.

Other bibliographic

details

Date 2018

Issuer or publisher Colchester Archaeological Trust

Place of issue or

publication

Colchester

A4 loose-leaf ringbound Description URL http://cat.essex.ac.uk/

2 of 3 26/04/18 09:09 Entered by Elliott Hicks (lp@catuk.org)

Entered on 26 April 2018

## **OASIS:**

Please e-mail Historic England for OASIS help and advice © ADS 1996-2012 Created by Jo Gilham and Jen Mitcham, email Last modified Wednesday 9 May 2012 Cite only: http://www.oasis.ac.uk/form/print.cfm?id=315480 for this page

3 of 3 26/04/18 09:09