Archaeological evaluation on land west of Gubbions Hall Farm, Banters Lane, Great Leighs, Essex, CM3 1NT

July 2017



by Dr Elliott Hickswith contributions by Stephen Benfield figures by S Carter and B Holloway

fieldwork by B Holloway with H Furness

Commissioned by Adrian Burton, Barn Development Ltd on behalf of Mr and Mrs Stevens

NGR: TL 7358 1781 (centre)
Planning ref.: CHL 16/01961/FUL
ECC code: GLGH17
CAT project ref.: 17/06g

Chelmsford Museum accession code: CHMRE: 2017.067

OASIS ref.: colchest3-287387



Colchester Archaeological Trust

Roman Circus House, Roman Circus Walk, Colchester, Essex, CO2 7GZ

tel.: 01206 501785 email: lp@catuk.org

CAT Report 1130

July 2017

Contents

1	Summary	1
2	Introduction	1
3	Archaeological background	1
4	Results	2
5	Finds	3
6	Conclusion	3
7	Acknowledgements	3
8	References	3
9	Abbreviations and glossary	4
10	Contents of archive	4
11	Archive deposition	4
Figures		
CA.	T WSI	

CAT WSI OASIS summary

List of photographs, maps, tables and figures

Cover: general site shot

Photograph 1	T1 trench shot – looking west southwest	2
Photograph 2	T2 trench shot – looking south southeast	3

Fig 1 Site location
Fig 2 Results
Fig 3 Representative sections

1 Summary

An archaeological evaluation by trial-trenching (two trenches) was undertaken on land west of Gubbions Hall Farm, Banters Lane, Great Leighs, Essex in advance of the construction of a detached dwelling and garage. The site is located nearby to Gubbions Hall, a 17th-century Grade II listed house situated a within a Medieval moated enclosure. The evaluation uncovered a modern wall.

2 Introduction (Fig 1)

This is the archive report for an archaeological evaluation by trial-trenching on land west of Gubbions Hall Farm, Banters Lane, Great Leighs, which was carried out on 4th July 2017. The work was commissioned by Adrian Burton of Barn Development on behalf of Mr and Mrs Stevens in advance of the construction of a detached dwelling and garage, and was undertaken by Colchester Archaeological Trust (CAT).

In response to consultation with Essex County Council Place Services (ECCPS), Historic Environment Advisor Alison Bennett advised that in order to establish the archaeological implications of this application, the applicant should be required to commission a scheme of archaeological investigation in accordance with the *National Planning Policy Framework* (DCLG 2012).

All archaeological work was carried out in accordance with a *Brief for archaeological evaluation*, detailing the required archaeological work, written by Alison Bennett (ECCPS 2017), and a written scheme of investigation (WSI) prepared by CAT in response to the brief and agreed with ECCPS (CAT 2017).

In addition to the brief and WSI, all fieldwork and reporting was done in accordance with English Heritage's *Management of Research Projects in the Historic Environment (MoRPHE)* (English Heritage 2006), and with *Standards for field archaeology in the East of England* (EAA **14** and **24**). This report mirrors standards and practices contained in the Institute for Archaeologists' *Standard and guidance for archaeological field evaluation* (CIfA 2014a) and *Standard and guidance for the collection, documentation, conservation and research of archaeological materials* (CIfA 2014b).

3 Archaeological background

The following archaeological background draws on the Colchester Archaeological Trust report archive, the Colchester Historic Environment Record (CHER) and the Essex Historic Environment Record (EHER) accessed via the Heritage Gateway.

The EHER shows that the development site is located 85m to the north of Gubbions Hall, a 17th century timber-framed house within a medieval rectangular moated enclosure. The house is Grade II listed (NHLE no. 1122127) and the moat is a scheduled monument (NHLE no. 1016802).

The Historic England listing for Gubbions Hall states that the hall is: A C17 timber-framed and plastered house surrounded by a moat. 2 storeys and attics. 2 window range, C20 casements with lattice leaded lights. The ground storey has 2 modern bay windows and a gabled porch. there is an addition on the west side. Roof tiled, with 2 gabled dormers.

The Historic England listing for the moated enclosure states that:

The moated site includes a rectangular island measuring a maximum of 32m north-south and 45m east-west. This is contained by a water-filled moat or ditch fed by an underground spring. The moat measures up to 18m wide and at least 2m deep, and is revetted on both the inner and outer faces with faced stone,

occasionally repaired in concrete. Modern footbridges provide access to the island.

The local antiquarian, P Morant, writing in 1768, stated that the `manor of Gobions' was named after Sir Thomas Gobyon, who was in possession of the manor from 1332 until 1349.

The moated site at Gubbion's Hall survives well. The island remains largely undisturbed and will retain buried evidence for further structures, as well as other features relating to the development and character of the site throughout the periods of occupation. The buried silts in the base of the ditches will contain both artefacts relating to the period of occupation and environmental evidence for the appearance of the landscape in which the monument was set.

The monument lies in an area where moated sites are comparatively numerous, with further examples situated 3km to the south, at Whitehouse Farm, Great and Little Leighs, and 2km to the east at Dines Hall in Great Notley.

It is likely that evidence of medieval farming activity survives within the vicinity of the Hall and moat.

4 Results (Figs 2-3)

Two trial-trenches were excavated within the development site.

Trench 1 (T1): 13m long by 1.8m wide

T1 was excavated through a layer of clinker (L3, 0.04-0.1m thick, friable dry dark brown/black silty-clay) onto a layer of natural clay (L2, encountered at a depth of 0.04-0.1m). Due to the presence of a slurry pit nearby, the trench was offset slightly.

The trench was cut by a modern wall, aligned SW-NE.



Photograph 1 T1 trench shot – looking west southwest

Trench 2 (T2): 6m long by 1.8m wide

T2 was excavated through accumulated subsoil (L1, 0.04-0.08m thick, friable dry medium to dark grey/brown sandy-silty-clay with very occasional stone and CBM inclusions), which sealed L2 (encountered at a depth of 0.04-0.08m).

A brick was retrieved from L1.



Photograph 2 T2 trench shot – looking south southeast

5 Finds

by Stephen Benfield

One modern unfrogged brick piece (brick end) was retrieved from L1 in T1. It is composed of buff fabric with hard brownish-red ?ferrous inclusions, and measures 110 mm by 50 mm. There is a pale grey concrete based mortar adhering to the brick surface. Part of the maker's stamp, reading 'RBRIDGE' can be discerned on the surface. The brick can be dated to *c* late 19th-early 20th century.

6 Discussion

Evaluation trenching on land to the west of Gubbions Hall Farm uncovered the remains of a modern brick wall.

7 Acknowledgements

CAT thanks Adrian Burton of Barn Development Ltd and Mr and Mrs Stevens for commissioning and funding the work. The project was managed by C Lister, fieldwork was carried out by B Holloway with H Furniss. Figures are by S Carter and B Holloway. The project was monitored for Essex County Council by Alison Bennett.

8 References

Note: all CAT reports, except for DBAs, are available online in PDF format at $\underline{\text{http://cat.essex.ac.uk}}$

Brown, N & Glazebrook, J	2000	Research and Archaeology: A Framework for the Eastern Counties 2. Research agenda and strategy. East Anglian
Glazebrook, o		Archaeology Occasional Papers 8 (EAA 8).
CAT	2014	Health & Safety Policy
CIfA	2014a	Standard and Guidance for archaeological evaluation
CIfA	2014b	Standard and guidance for the collection, documentation,
		conservation and research of archaeological materials
DCLG	2012	National Planning Policy Framework
ECCPS	2017	Brief for archaeological evaluation and excavation at land
		west of Gubbions Hall Farm, Banters Lane, Great Leighs
English Heritage	2006	Management of Research Projects in the Historic
		Environment (MoRPHE)
Gurney, D	2003	Standards for field archaeology in the East of England.

East Anglian Archaeology Occasional Papers 14 (EAA **14**).

Medlycott, M 2011 Research and archaeology revisited: A revised framework

for the East of England. East Anglian Archaeology

Occasional Papers 24 (EAA 24)

9 Abbreviations and glossary

CAT Colchester Archaeological Trust
ClfA Chartered Institute for Archaeologists

context specific location of finds on an archaeological site

ECC Essex County Council

ECCPS Essex County Council Place Services EHER Essex Historic Environment Record

feature (F) an identifiable thing like a pit, a wall, a drain: can contain 'contexts'

layer (L) distinct or distinguishable deposit (layer) of material

medieval period from AD 1066 to c 1500 modern period from c AD 1800 to the present

natural geological deposit undisturbed by human activity

NGR National Grid Reference

OASIS Online AccesS to the Index of Archaeological InvestigationS,

http://oasis.ac.uk/pages/wiki/Main

post-medieval from c AD 1500 to c 1800

section (abbreviation sx or Sx) vertical slice through feature/s or layer/s

wsi written scheme of investigation

10 Contents of archive

Finds: none retained
Paper and digital record

One A4 document wallet containing: The report (CAT Report 1130)

ECC evaluation brief, CAT written scheme of investigation Original site record (feature and layer sheets, finds record, plans)

Site digital photos and log, architectural plans, attendance register, risk assessment

11 Archive deposition

The paper and digital archive is currently held by the Colchester Archaeological Trust at Roman Circus House, Roman Circus Walk, Colchester, Essex CO2 7GZ, but will be permanently deposited with Chelmsford Museum under accession code: CHMRE: 2017.067

© Colchester Archaeological Trust 2017

Distribution list:

Adrian Burton, Barn Development Ltd Mr and Mrs Stevens Alison Bennett, Essex County Council Historic Environment Advisor Essex Historic Environment Record



Colchester Archaeological Trust

Roman Circus House, Roman Circus Walk, Colchester, Essex, CO2 7GZ

tel.: 01206 501785 email: lp@catuk.org

Checked by: Philip Crummy Date: 14.7.2017

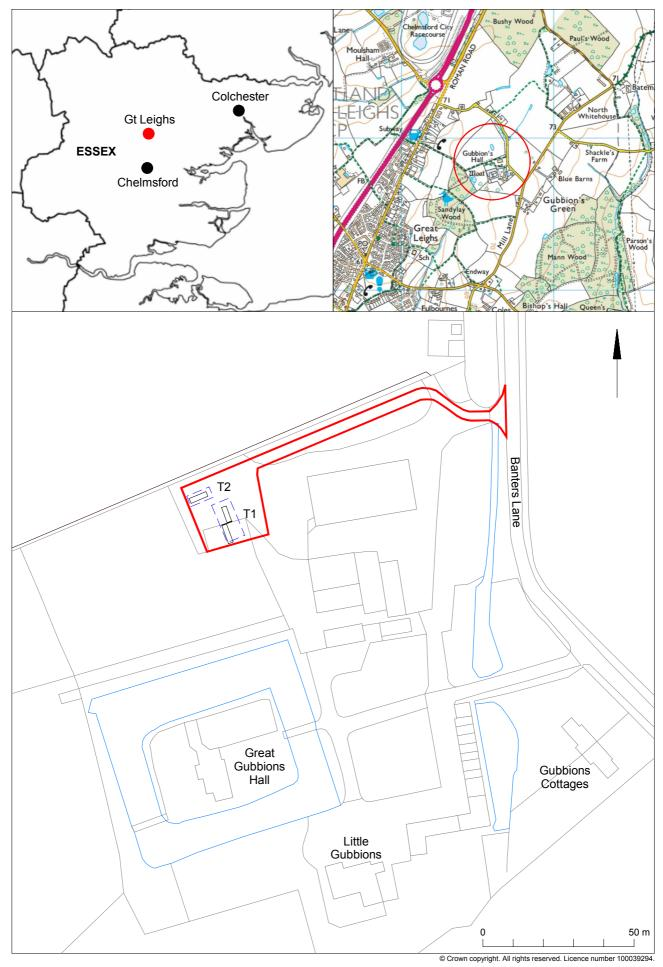


Fig 1 Site location in relation to proposed development (dashed blue)

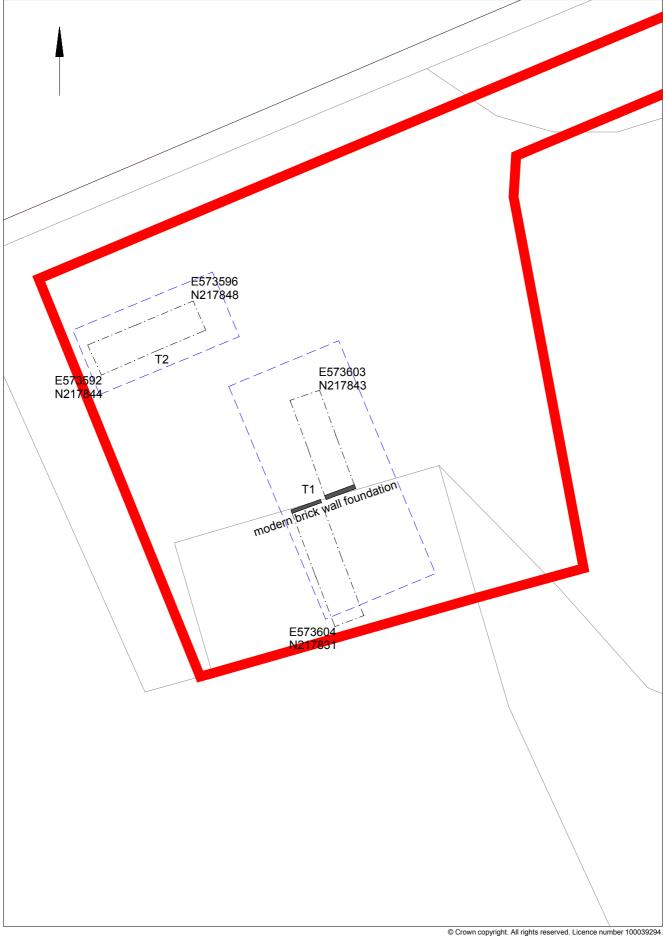


Fig 2 Results

0 10 m

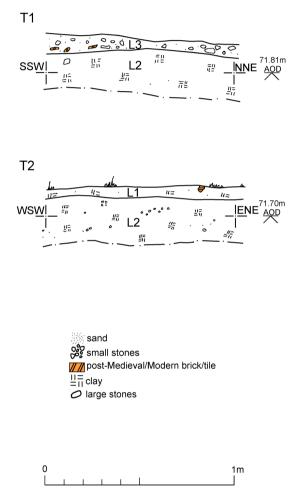


Fig 3 Representative sections

OASIS DATA COLLECTION FORM: England

List of Projects L | Manage Projects | Search Projects | New project | Change your details | HER coverage | Change country | Log out

Printable version

OASIS ID: colchest3-287387

Project details

Project name Archaeological evaluation on land west of Gubbions Hall Farm, Banters Lane, Great Leighs, Essex, CM3 1NT

Short description of the project

An archaeological evaluation by trial-trenching (two trenches) was undertaken on land west of Gubbions Hall Farm, Banters Lane, Great Leighs, Essex in advance of the construction of a detached dwelling and garage. The site is located nearby to Gubbions Hall, a 17th-century Grade II listed house situated a within a Medieval moated enclosure. The evaluation uncovered a modern wall.

Project dates Previous/future

work

No / Not known

Any associated project reference 17/06a - Contracting Unit No

Start: 04-07-2017 End: 04-07-2017

codes

Any associated

CHL 16/01961/FUL - Planning Application No

project reference codes

Any associated

GLGH17 - HER event no

project reference

Any associated project reference CHMRE: 2017.067 - Museum accession ID

codes

Type of project Field evaluation

Current Land use Vacant Land 2 - Vacant land not previously developed

Monument type WALL Modern Significant Finds BRICK Modern Methods & """Sample Trenches""

techniques

Development type Rural residential Planning condition

Position in the

After full determination (eg. As a condition)

planning process

Project location

Country England

ESSEX CHELMSFORD GREAT AND LITTLE LEIGHS land west of Gubbions Hall Farm, Banters Lane Site location

Postcode CM3 1NT 0.09 Hectares

Site coordinates TL 7358 1781 51.831398923607 0.519442523023 51 49 53 N 000 31 09 E Point

Height OD / Depth Min: 71.71m Max: 71.86m

Project creators

Name of Colchester Archaeological Trust

Organisation Project brief

HEM Team Officer, ECC

originator Project design

Laura Pooley

originator

Chris Lister

Project director/manager

Project supervisor Ben Holloway

Type of sponsor/funding

body

Owner

Project archives

Physical Archive No Exists?

Chelmsford Museum

Digital Archive

Digital Archive ID CHMRE 2017.067

Digital Contents "Stratigraphic", "Survey"

Digital Media available

"Images raster / digital photography", "Survey"

Paper Archive

Chelmsford Museum

recipient

Paper Archive ID CHMRE 2017.067 Paper Contents "Stratigraphic","Survey"

Paper Media available

 $"Context\ sheet", "Drawing", "Miscellaneous\ Material", "Photograph", "Report"$

Project bibliography 1

Grey literature (unpublished document/manuscript)

Publication type

Title Archaeological evaluation on land west of Gubbions Hall Farm, Banters Lane, Great Leighs, Essex, CM3 1NT: July 2017

Author(s)/Editor(s) Hicks, E.

Other CAT Report 1130

bibliographic details

Date 2017

Issuer or publisher Colchester Archaeological Trust

Place of issue or Colchester

publication

A-4 loose-leaf ring-bound Description URL http://cat.essex.ac.uk/

Entered by Laura Pooley (Ip@catuk.org)

18 July 2017 Entered on

Please e-mail Historic England for OASIS help and advice

© ADS 1996-2012 Created by Jo Gilham and Jen Mitcham, email Last modified Wednesday 9 May 2012

Cite only: http://www.oasis.ac.uk/form/print.cfm?id=290467 for this page