# Archaeological evaluation on land at Unit 1, Waltham Hall, Bambers Green Road, Takeley, Essex, CM22 6PF

# November 2016



# by Laura Pooley

figures by Ben Holloway and Emma Holloway

fieldwork by Ben Holloway with Jane Roberts and Alec Wade

# on behalf of Tarry Moore, Alun Design

NGR: TL 56624 24179 (centre) Planning ref.: UTT/16/2180/FUL CAT project ref.: 16/10i

ECC code: TAWH16

Saffron Walden Museum accession code SAFWM: 2016.30

OASIS ref.: colchest3-266779



**Colchester Archaeological Trust** 

Roman Circus House, Roman Circus Walk, Colchester, Essex, CO2 7GZ

tel.: 01206 501785 email: lp@catuk.org

CAT Report 1040 November 2016

# **Contents**

1	Summary	1
2	Introduction	1
3	Archaeological background	1
4	Results	1
5	Finds	2
6	Discussion	2
7	Acknowledgements	2
8	References	3
9	Abbreviations and glossary	3
10	Contents of archive	3
11	Archive deposition	3
	·	

Figures after p4

**EHER Summary Sheet** 

# List of photographs, tables, maps and figures

Cover: general site shot

Photograph 1 Trial-trench, looking NNW 2

- Fig 1 Fig 2 Fig 3 Site location
- Results in relation to proposed development (dashed blue) Representative trench sections

## 1 Summary

An archaeological evaluation (two trial-trenches) was carried out on land at Unit 1, Waltham Hall, Bambers Green Road, Takeley, Essex in advance of an extension to the existing unit. Despite being located close to Waltham Hall and in an area of medieval remains, no significant archaeological features or horizons were present.

#### 2 Introduction (Fig 1)

This is the archive report for an archaeological evaluation by trial-trenching on land at Unit 1, Waltham Hall, Bambers Green Road, Takeley, Essex carried out 22nd November 2016. The work was commissioned by Tarry Moore, Alun Design, in advance of the construction of an extension to the existing unit, and was undertaken by Colchester Archaeological Trust (CAT).

In response to consultation with Essex County Council Place Services (ECCPS), Historic Environment Advisor Richard Havis advised that in order to establish the archaeological implications of this application, the applicant should be required to commission a scheme of archaeological investigation in accordance with the *National Planning Policy Framework* (DCLG 2012).

All archaeological work was carried out in accordance with an *Archaeological brief for trial trenching and excavation*, detailing the required archaeological work, written by Richard Havis (ECCPS 2016), and a Written Scheme of Investigation (WSI) prepared by CAT in response to the brief and agreed with ECCPS (CAT 2016).

In addition to the brief and WSI, all fieldwork and reporting was done in accordance with English Heritage's *Management of Research Projects in the Historic Environment (MoRPHE)* (English Heritage 2006), and with *Standards for field archaeology in the East of England* (EAA **14** and **24**). This report mirrors standards and practices contained in the Institute for Archaeologists' *Standard and guidance for archaeological field evaluation* (CIfA 2014a) and *Standard and guidance for the collection, documentation, conservation and research of archaeological materials* (CIfA 2014b).

# 3 Archaeological background

The following archaeological background utilises the Essex Historic Environment Record (EHER) held at Essex County Council, County Hall, Chelmsford.

The EHER shows that the proposed development lies in a highly sensitive area close to the scheduled monument of Waltham Hall (EHER 4561). The scheduled monument comprises the remains of a medieval moated site containing the earlier hall associated with the complex at Waltham Hall. Excavations on the western side of the road as part of the Stansted Airport development have identified medieval remains of a 12th to 13th century date. Further deposits were identified during the Stansted G2 evaluation work around the development site. Any groundwork in this area is likely to destroy important archaeological deposits.

#### 4 Results (Figs 2-3)

The development site has previously been used as a dump for soil imported from the surrounding area. This dumped material was 1.5-2m thick and had been planted with trees, all of which had been removed prior to the evaluation.

Two trial-trenches were laid out in a T-shape within the footprint of the new extension, measuring 45m and 20m long by 1.8m wide. Both were machine excavated under archaeological supervision.

The trenches were excavated through the remnant of dumped material (L1, c 100-250mm thick, sand and silty-clay) onto a modern silty-clay buried topsoil/subsoil (L2, c 200-350mm thick) which sealed natural clay (L3).

No significant archaeological features or horizons were present. Modern disturbance and a drain were identified at the NW end of the trench. This disturbance was caused by the removal of a concrete road built by the US Air Force during WW2 around the perimeter of RAF Stansted Mountfitchet (now London Stansted).



Photograph 1 Trial-trench, looking NNW

#### 5 Finds

There were no archaeological finds.

### 6 Discussion

Despite being located close to Waltham Hall and in an area of medieval remains no significant archaeological features or horizons were present. The occurrence of modern topsoil/subsoil (L2) sealing natural may suggest that the site had been stripped in the recent past, possibly during works associated with the WW2 airfield (now London Stansted).

# 7 Acknowledgements

CAT thanks Tarry Moore, Alun Design for commissioning and funding the work. The project was managed by C Lister, fieldwork was carried out by B Holloway with J Roberts and A Wade. Figures are by BH and E Holloway. The project was monitored for ECCPS by Richard Havis.

## 8 References

Note: all CAT reports, except for DBAs, are available online in PDF format at <a href="http://cat.essex.ac.uk">http://cat.essex.ac.uk</a>

CAT	2014	Health and Safety Policy
CAT	2015	Written Scheme of Investigation (WSI) for archaeological
		evaluation on land at Unit 1, Waltham Hall, Bambers Green
		Road, Takeley, Essex, CM22 6PF
ClfA	2014a	Standard and guidance for archaeological field evaluation
ClfA	2014b	Standard and guidance for the collection, documentation,
		conservation and research of archaeological materials
DCLG	2012	National Planning Policy Framework. Dept of Communities and
		Local Government.
EAA <b>14</b>	2003	Standards for field archaeology in the East of England, East
		Anglian Archaeology, Occasional Papers, 14. Ed. D Gurney
EAA <b>24</b>	2011	Research and archaeology revisited: A revised framework for
		the East of England, East Anglian Archaeology Occasional
		Papers 24, by Maria Medlycott
ECCPS	2015	Archaeological Brief for Trial Trenching and excavation on
		Land at Unit 1, Waltham Hall, Bambers Green Road, Takeley
English	2006	Management of Research Projects in the Historic Environment
Heritage		(English Heritage)

## 9 Abbreviations and glossary

CAT Colchester Archaeological Trust
ClfA Chartered Institute for Archaeologists

context specific location of finds on an archaeological site ECCHEA Essex County Council Historic Environment Advisor

ECCPS Essex County Council Place Services EHER Essex Historic Environment Record

feature (F) an identifiable thing like a pit, a wall, a drain: can contain 'contexts'

layer (L) distinct or distinguishable deposit of soil medieval period from AD 1066 to Henry VIII modern period from c AD 1800 to the present

natural geological deposit undisturbed by human activity

NGR National Grid Reference

OASIS Online AccesS to the Index of Archaeological InvestigationS,

http://oasis.ac.uk/pages/wiki/Main\_

post-medieval from Henry VIII to cAD 1800

residual something out of its original context, eg a Roman coin in a modern pit Section (abbreviation sx or Sx) vertical slice through feature/s or layer/s

WSI Written Scheme of Investigation

#### 10 Contents of archive

Finds: n/a

Paper and digital record

One A4 document wallet containing: The report (CAT Report 1040)

ECC Evaluation Brief, CAT Written Scheme of Investigation

Original site record (Feature and layer sheets, Finds record, plans)

Site digital photos and log, Architectural plans, Attendance register, Risk assessment

#### 11 Archive deposition

The paper and digital archive is currently held by the Colchester Archaeological Trust at Roman Circus House, Roman Circus Walk, Colchester, Essex CO2 7GZ, but will be permanently deposited with Saffron Walden Museum under accession code SAFWM: 2016.30

# © Colchester Archaeological Trust 2016

### **Distribution list:**

Tarry Moore, Alun Design Historic Environment Advisor, Essex County Council Place Services Essex Historic Environment Record, Essex County Council



## **Colchester Archaeological Trust**

Roman Circus House, Roman Circus Walk, Colchester, Essex, CO2 7GZ

tel.: 01206 501785 email: lp@catuk.org

Checked by: Philip Crummy Date: 25/11/2016

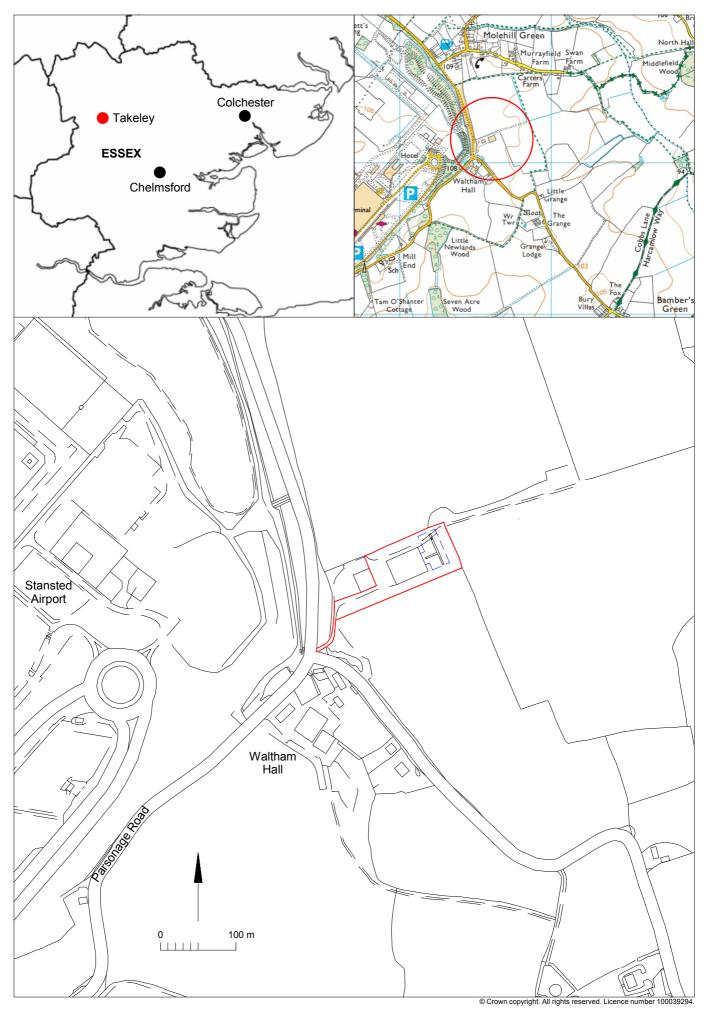


Fig 1 Site location.

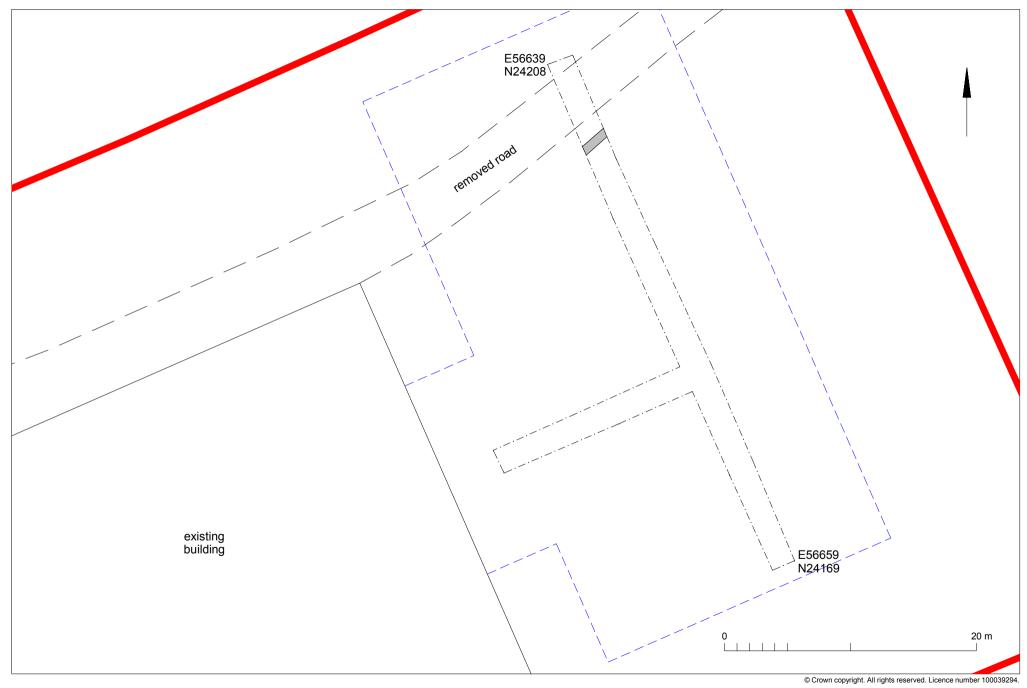


Fig 2 Results in relation to proposed development (dashed blue)

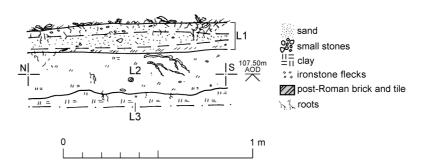


Fig 3 Representative trench section.

# Essex Historic Environment Record/ Essex Archaeology and History

# **Summary sheet**

Address: Land at Unit 1, Waltham Hall, Bambers Green Road, Takeley, Essex, CM22 6PF			
Parish: Takeley	District: Uttlesford		
NGR: TL 56624 24179(centre)	Site code: CAT project code: 16/10i ECC project code: TAWH16 OASIS project ID: colchest3-266779		
Type of work: Evaluation	Site director/group: Colchester Archaeological Trust		
Date of work: 22nd November 2016	Size of area investigated: two trial-trenches totalling 65m linear by 1.8m wide (117m²)		
Location of curating museum: Saffron Walden Museum accession code SAFWM: 2016.30	Funding source: developer		
Further seasons anticipated?	Related EHER number: EHER 4561		
Final report: CAT Report 1040			
Periods represented: modern			
Summary of fieldwork results:  An archaeological evaluation (two trial-trenches) was carried out on land at Unit 1, Waltham Hall, Bambers Green Road, Takeley, Essex in advance of an extension to the existing unit. Despite being located close to Waltham Hall and in an area of medieval remains, no significant archaeological features or horizons were present.			
Previous summaries/reports: -			
Keywords: -	Significance: –		
Author of summary: Laura Pooley	Date of summary: November 2016		