Archaeological evaluation by trial-trenching at Lambourne House, 67 North Road, South Ockendon

May 2016



by Pip Parmenter commissioned by Mark Bredon on behalf of Dream Point Homes Ltd

CAT project ref: 15/09l NGR: TQ 5949 8334 Thurrock Museum accession code: THLH16 OASIS ref: colchest3-226382

Planning Ref: 15/00095/FUL



Colchester Archaeological Trust

Roman Circus House, Roman Circus Walk, Colchester, Essex CO2 7GZ

tel.: 01206 501785

email: archaeologists@catuk.org

CAT Report 948 May 2016

Contents

1	Summary	1
2	Introduction	1
3	Archaeological background	1
4	Results	1
5	Discussion	4
6	Acknowledgements	4
7	References	4
8	Abbreviations and glossary	5
9	Contents of archive	5
10	Archive deposition	5

Figures after p6

Appendix 1: EHER Summary Sheet Appendix 2: OASIS Summary

List of plates, figures and tables

Cover: General site shot

- Plate 1 General shot of Trench 1

- Plate 2 Stratigraphy of Trench 1
 Plate 3 General shot of Trench 3
 Plate 4 Pit/posthole F1 (located in Trench 5)
- Plat3 5 General site shot
- Fig 1 Site location
- Fig 2 Results
 Fig 3 Sections

1 Summary

An archaeological evaluation by trial-trenching was undertaken at Lambourne House, 67 North Road, South Ockendon, prior to the construction of four houses, five bungalows and associated car parking and gardens. No finds or features of any archaeological significance were encountered.

2 Introduction (Fig 1)

This report presents the results of an archaeological evaluation by trial-trenching at Lambourne House, 67 North Road, South Ockendon, Essex (Fig 1), which was carried out during May 2016. The work was commissioned by Mark Breden on behalf of Dream Point Homes Ltd in advance of the construction of four houses, five bungalows and associated car park and garden space on the site, and was undertaken by Colchester Archaeological Trust (CAT).

In response to consultation with Essex County Council Place Services (ECCPS), Historic Environment Advisor Richard Havis advised that in order to establish the archaeological implications of this application, the applicant should be required to commission a scheme of archaeological investigation in accordance with paragraphs 128, 129 and 132 of the *National Planning Policy Framework* (DCLG 2012).

All archaeological work was carried out in accordance with a *Brief for archaeological* evaluation, detailing the required archaeological work, written by Richard Havis (ECCPS 2015), and a written scheme of investigation (WSI) prepared by CAT in response to the brief and agreed with ECCPS (CAT 2015)

In addition to the brief and WSI, all fieldwork and reporting was done in accordance with English Heritage's Management of Research Projects in the Historic Environment (MoRPHE) (English Heritage 2006), and with Standards for field archaeology in the East of England (EAA 14 and 24). This report mirrors standards and practices contained in the Institute for Archaeologists' Standard and guidance for archaeological field evaluation (ClfA 2014a) and Standard and guidance for the collection, documentation, conservation and research of archaeological materials (ClfA 2014b).

3 Archaeological background

The following archaeological background draws on the Essex Historic Environment Record (EHER) held at Essex County Council, County Hall, Chelmsford.

The proposed development site lies immediately adjacent to an area of known archaeological deposits. To the east of the development area aerial photography has revealed a sequence of linear features, including a trackway, along with enclosures and other discrete features immediately to the north-east (EHER 5100). These deposits may well be indicative of prehistoric or later settlement and there is a high potential that they extend into the development area.

4 Results (Figs 2 - 3)

Five trial-trenches were excavated within the development area. No finds or features of any archaeological significance were revealed.

Trench 1 was covered by loose tarmac chippings, orange coarse sand and gravel (L1). These materials were the bedding for a tennis court and directly overlay the natural clays (L4).



Plate 1: General shot of Trench 1



Plate 2: Stratigraphy of Trench 1

Trenches 2, 3, 4 and 5 had a modern topsoil layer which was mixed with construction debris including brick, tile, wood and mortar (L2). In trenches 2 and 3, this topsoil layer

covered the trenches to a depth of c 20cm, whereupon the natural clay horizon was encountered (L4). In trenches 4 and 5 a soft, sandy clay subsoil layer was encountered (L3).



Plate 3: General shot of Trench 3



Plate 4: Pit/posthole F1 (located in Trench 5)

Trench 5 was the only trench within which any features were revealed. A small pit or posthole (F1) was located near the eastern edge of the trench. It was devoid of any finds.



Plate 5: General site shot

5 Discussion

No finds or features of archaeological significance were observed during evaluation by trial-trenching at the site. Four layers were observed, though were not all present in all trial-trenches: trench 1 had a modern tennis court bedding layer (L1) which overlay natural clays. Trenches 2 and 3 had a modern topsoil mixed with construction debris (L2), which overlay natural clays (L4) . Trenches 4 and 5 had the same upper layer of topsoil and construction debris (L2), but here this overlay a sandy clay subsoil (L3) before natural clays (L4) were encountered. It is likely that all layers were the result of site clearance and levelling prior to the construction of the previous house and tennis courts.

6 Acknowledgements

The Trust would like to thank Mark Breden for commissioning the work on behalf of Silver Moon Properties Ltd. The project was managed by B Holloway and carried out N Rayner. Site plans and sections were prepared by C Lister. The project was monitored for the ECCPS by Richard Havis.

7 References

Note: all CAT reports, except for DBAs, are available online in PDF format at http://cat.essex.ac.uk

CAT	2015	Written Scheme of Investigation for archaeological evaluation by trial-trenching at and possible excavation at Lambourne House, 67 North Road, South Ockendon
CIfA	2014a	Standard and guidance for archaeological field evaluation
CIfA	2014b	Standard and quidance for the collection.

		documentation, conservation and research of archaeological materials
DCLG	2012	National Planning Policy Framework. Dept of Communities and Local Government.
EAA 14	2003	Standards for field archaeology in the East of England, East Anglian Archaeology, Occasional Papers, 14 . Ed. D Gurney
EAA 24	2011	Research and archaeology revisited: A revised framework for the East of England, East Anglian Archaeology Occasional Papers 24, by Maria Medlycott
ECCPS	2015	Brief for Archaeological trial trenching and excavation at 67 North Road
English Heritage	2006	Management of Research Projects in the Historic Environment (English Heritage)

8 Abbreviations and glossary

CAT Colchester Archaeological Trust

context specific location of finds on an archaeological site

feature (F) an identifiable thing like a pit, a wall, a drain: can contain 'contexts'

ClfA Chartered Institute for Archaeologists
ECCPS Essex County Council Place Services
layer (L) distinct or distinguishable deposit of soil
medieval period from AD 1066 to Henry VIII
modern period from c AD 1800 to the present

natural geological deposit undisturbed by human activity

NGR National Grid Reference post-medieval from Henry VIII to *c* AD1800

prehistoric pre-Roman

residual something out of its original context, e.g. a Roman coin in a modern pit section (abbreviation sx or Sx) vertical slice through feature/s or layer/s

WSI Written Scheme of Investigation

9 Contents of archive

Paper and digital record

One A4 document wallet containing:
The report (CAT Report 948)
CBCPS Evaluation Brief
CAT Written Scheme of Investigation
Original site record (Feature and layer sheets, Finds record)
Site digital photographic log
Attendance register
Trench record sheet
Finds register

Original Plans Risk assessment

10

Archive deposition

The paper and digital archive is currently held by the Colchester Archaeological Trust at Roman Circus House, Roman Circus Walk, Colchester, Essex CO2 7GZ, but will be permanently deposited with Thurrock Museum under accession code: requested

© Colchester Archaeological Trust 2016

Dream Point Homes Ltd Richard Havis, Essex County Council Place Services EHER



Colchester Archaeological Trust

Roman Circus House Roman Circus Walk, Colchester, Essex CO2 7GZ

tel.: 01206 501785

email: archaeologists@catuk.org

Checked by: Chris Lister Date: May 2016

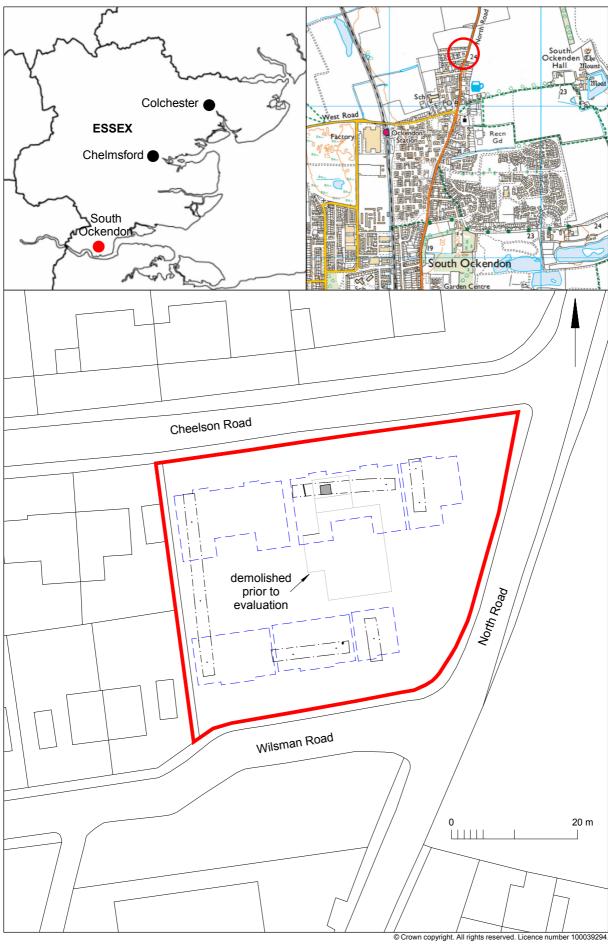


Fig 1 Site location showing trenches in relation to the proposed development (blue dashed line).

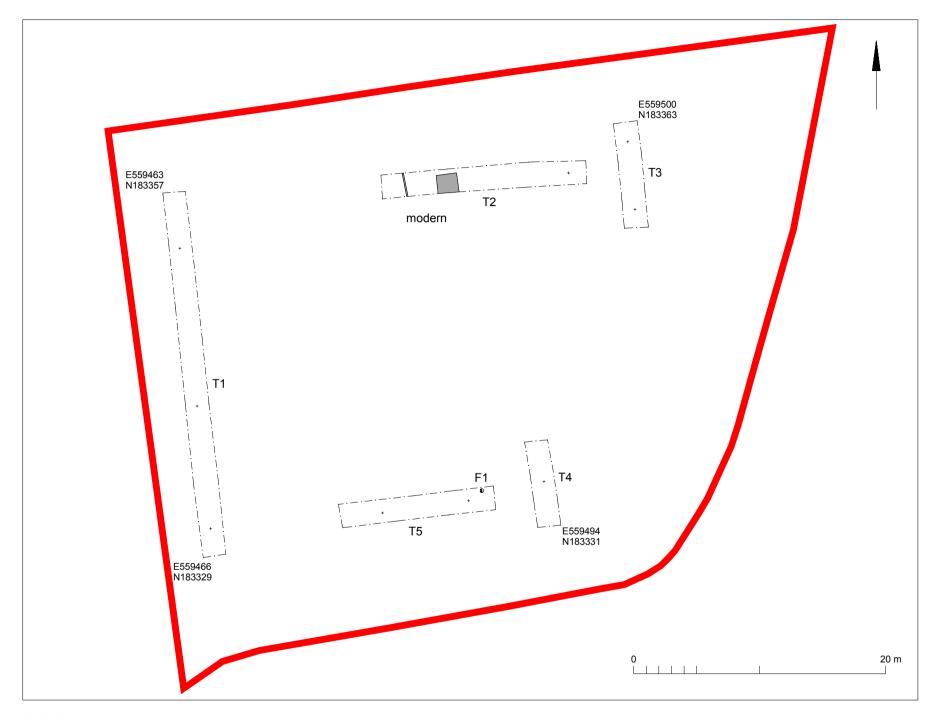


Fig 2 Results.



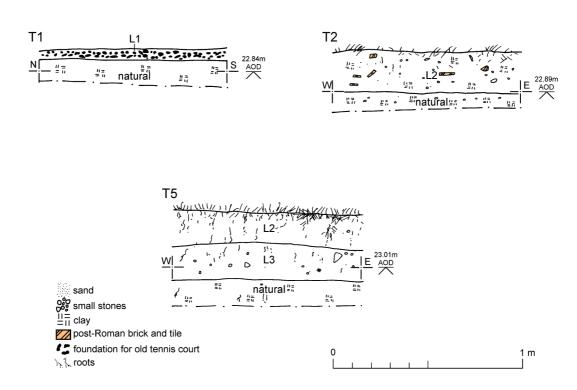


Fig 3 Feature section (F1) and representative trench sections (T1-2 and T5).

Essex Historic Environment Record/ Essex Archaeology and History

Summary sheet

Address: Lambourne House, 67 North Road, South Ockendon				
Parish: Colchester	District: Colchester			
NGR: TQ 5949 8334	Site code: CAT project code: 15/09l OASIS ref: colchest3-226382			
Type of work: Evaluation by trial-trenching	Site director/group: Colchester Archaeological Trust			
Date of work: May 2016	Size of area investigated: 129.6m2			
Location of curating museum: Thurrock Museum accession code: THLH16	Funding source: Developer			
Further seasons anticipated? No	Related EHER/UAD numbers: EHER 5100			
Final report: CAT Report 948				
Periods represented: n/a				
Summary of fieldwork results: An archaeological evaluation by trial-trenching was undertaken at Lambourne House, 67 North Road, South Ockendon, prior to the construction of four houses, five bungalows and associated car parking and gardens. No finds or features of any archaeological significance were encountered.				

Previous summaries/reports:

Keywords: Lambourne House	Significance: -
Author of summary: Pip Parmenter	Date of summary: 20/06/2016

OASIS DATA COLLECTION FORM: England

List of Projects | Manage Projects | Search Projects | New project | Change your details | HER coverage | Change country | Log out

Printable version

OASIS ID: colchest3-226382

Project details

Project name Archaeological evaluation at 67 North Road, South Ockendon, Essex

Short description of the

project

Archaeological evaluation by trial-trenching prior to developement

Project dates Start: 03-05-2016 End: 03-05-2016

Previous/future work No / No

Any associated project

reference codes

15/09I - Contracting Unit No.

Type of project Field evaluation

Site status None

Current Land use Other 5 - Garden

Monument type N/A None
Significant Finds N/A None

Methods & techniques "Sample Trenches"

Development type Urban residential (e.g. flats, houses, etc.)

Prompt Planning condition

Position in the planning

process

After full determination (eg. As a condition)

Project location

Country England

Site location ESSEX THURROCK SOUTH OCKENDON Lambourne House, 67 North

Road, South Ockendon

Postcode RM15 6QA

Study area 2200 Square metres

Site coordinates TQ 5949 8334 51.525904661885 0.299370866741 51 31 33 N 000 17 57

E Point

Project creators

Name of Organisation Colchester Archaeological Trust

Project brief originator HEM Team Officer, ECC

Project design

originator

Chris Lister

Project

Project

Chris Lister

director/manager

Project supervisor Ben Holloway

Type of sponsor/funding Developer

body

Name of

Silver Moon Properties Ltd

sponsor/funding body

Project archives

Physical Archive

Exists?

No

Digital Archive recipient Thurrock Museum

Digital Contents "none"

Digital Media available "Images raster / digital photography", "Text"

Paper Archive recipient Thurrock Museum

Paper Contents "none"

Paper Media available "Context sheet", "Correspondence", "Drawing", "Map", "Notebook -

Excavation', 'Research', 'General Notes', "Report"

Project bibliography 1

Grey literature (unpublished document/manuscript)

Publication type

Title Archaeological evaluation by trial-trenching at Lambourne House, 67

North Road, South Ockendon

Author(s)/Editor(s) Parmenter, P

Other bibliographic

details

CAT Report 948

Date 2016

Issuer or publisher CAT

Place of issue or

publication

CAT

Description Archaeological evaluation by trial-trenching at Lambourne House, 67

North Road, South Ockendon

Entered by Pip Parmenter (pp@catuk.org)

Entered on 10 May 2016