Archaeological evaluation by trial-trenching to the rear of 23 High Street, Ingatestone, Essex, CM4 9DU

November 2015



by Laura Pooley with contributions by Stephen Benfield illustrations by Chris Lister and Emma Holloway

on behalf of Paul Hutley, 23IGSLTD, agent lan Abrams Architect Ltd

Planning reference: 14/00593 CAT project ref.: 15/10d NGR: TQ 6512 9963 (centre) Chelmsford Museum accession code CHMRE: 2015.192 ECC project code: INHS15 OASIS reference: colchest3-227941



Colchester Archaeological Trust Roman Circus House, Roman Circus Walk, Colchester, Essex CO2 7GZ *tel.*: 07436 273 304 *email*: archaeologists@catuk.org

CAT Report 886 November 2015

Contents

1	Summary	1
2	Introduction	1
3	Archaeological background	1
4	Results	1
5	Finds	3
6	Discussion	3
7	Acknowledgements	3
8	References	3
9	Abbreviations and glossary	3
10	Contents of archive	4
11	Archive deposition	4

Figures

after p5

3

List of plates, figures and tables

Cover: general site shot

Plate 1 Wall foundation F1, gravel surface F4 and a modern service	2
Plate 2 Wall foundations F1 and F2, Pit F3 and gravel surface F4	2

Table 1 All finds from the site

Fig 1Site locatFig 2Results inFig 3Sections Site location showing trench position in relation to proposed development

Results in relation to proposed development

1 Summary

The site lies within the medieval settlement of Ingatestone and is close to the medieval Parish Church of St Edmund and St Mary. An archaeological trial-trenching evaluation carried out in advance of the construction of a new house to the rear of 23 High Street, Ingatestone, revealed four post-medieval/modern features consisting of two wall foundations, a gravel surface and a pit. They are likely to be part of an earlier building on the site that fronted onto Stock Lane.

2 Introduction (Fig 1)

This report presents the results of an archaeological trenched evaluation at 23 High Street, Ingatestone, Essex which was carried out on the 6th November 2015. The work was commissioned by Ian Abrams Architect Ltd, the agent for Paul Hutley 23IGSLTD, in advance of the construction of a new dwelling to the rear of the existing building in the car park, and was undertaken by Colchester Archaeological Trust (CAT).

In response to consultation with Historic England and Essex County Council Place Services (ECCPS), Historic Environment Advisor Helen Saunders advised that in order to establish the archaeological implications of this application, the applicant should be required to commission a scheme of archaeological investigation in accordance with the *National Planning Policy Framework* (DCLG 2012).

All archaeological work was carried out in accordance with a *Brief for Archaeological Trial Trenching and Excavation*, detailing the required archaeological work, written by Helen Saunders (ECCPS 2015), and a Written Scheme of Investigation (WSI) prepared by CAT in response to the brief and agreed with ECCPS (CAT 2015).

In addition to the brief and WSI, all fieldwork and reporting was done in accordance with English Heritage's *Management of Research Projects in the Historic Environment* (*MoRPHE*) (English Heritage 2006), and with *Standards for field archaeology in the East of England* (EAA **14** and **24**). This report mirrors standards and practices contained in the Institute for Archaeologists' *Standard and guidance for archaeological field evaluation* (CIfA 2014a) and *Standard and guidance for the collection, documentation, conservation and research of archaeological materials* (CIfA 2014b).

3 Archaeological background

The following archaeological background draws on the Essex Historic Environment Record (EHER) held at Essex County Council, County Hall, Chelmsford.

The EHER shows that the proposed development lies within the medieval settlement of Ingatestone (EHER 5376 and 5377) and is close to the medieval Parish Church of St Edmund and St Mary (EHER 26598). The 1st edition OS mapping shows properties marked in the area of the proposed new dwelling. These properties will therefore predate 1880 and it is therefore likely that the remains of earlier buildings and evidence for activity associated with the medieval settlement at Ingatestone may survive. These deposits may be destroyed or disturbed by the proposed development.

Further information on the development of the historic town of Ingatestone can be found in the Historic Town assessment (Medlycott 1999).

4 **Results** (Fig 2-3)

An L-shaped trial trench was excavated within the footprint of the house, totalling 10m long by 1.8m wide (18m²). Three layers were identified: modern hardstanding/tarmac (L1, 10mm thick) over a modern make-up layer associated with L1 (L2, 32mm thick), which sealed natural silty clay (L3). All of the recorded features were sealed by L2 and cut into L3.

Four post-medieval/modern features were identified. Two were brick and mortar foundations, F1 and F2, probably associated with a building fronting onto Stock Lane. F2 had a pegtile levelling coarse which sat directly on natural (L3). Post-medieval pit F3 was a shallow feature cutting the southern edge of foundation F2, it contained pegtile and fragments of 18th-19th century clay pipe. F4 was a compacted gravel surface seen to the south of building foundations F1 and F2 and probably associated with them. It had been cut through by a modern service.



Plate 1 Wall founation F1, gravel surface F4 and a modern service.



Plate 2 Wall foundations F1 and F2, Pit F3 and gravel surface F4

5 Finds

Pottery sherd

By Stephen Benfield

Small base sherd (9g) of late medieval oxidised ware or early post-medieval glazed red earthenware, late 15th/16th to 17th/early 18th century. Base appears to be slightly sagging.

Other finds

One complete 19th-century brick was found on the site along with another small fragment of brick and six fragments of peg tile. Seven clay-pipe stems with a bore hole of 2.4mm probably date from the 18th-19th century.

Feature Number	Finds Number	Object Type	Qt	Weight (g)	Date	Notes
F1	2	Brick	1	2897	19th century	Complete - 220mm x 100mm x 65mm, with traces of mortar
F3	1	Peg-tile	4	304g	13th-early 20th century	One peg hole, 14mm in diameter
		Clay-pipe stems	6	34g	18th-19th century (2.4mm bore hole)	
		Pot	1	9g	late 15th/16th to 17th/early 18th century	See note above
F4	3	Peg-tile	2	65g	13th-early 20th century	
		Brick	1	213g	19th century?	
		Clay-pipe stem	1	1g	18th-19th century (2.4mm bore hole)	

Table 1All finds from the site

6 Discussion

Four post-medieval/modern features were identified on the site consisting of two building foundations, a gravel surface and a pit. They are all probably part of a building that originally fronted onto Stock Lane. The topographic Ordnance Survey maps going back as far as 1873 show a long building did exist on this site and continued in existence until at least 1959.

7 Acknowledgements

CAT thanks Paul Hutley, 23IGSLTD (client) and Ian Abrams Architect Ltd (agent) for commissioning and funding the work. The project was managed B Holloway and fieldwork was carried out by B Holloway and F Whymark. Site plans were prepared by C Lister. The project was monitored for ECC by Helen Saunders.

8 References

Note: all CAT reports, except for DBAs, are available online in PDF format at http://cat.essex.ac.uk

CAT	2015	Written Scheme of Investigation (WSI) for archaeological trial trenching and excavation at the rear of 23 High Street, Ingatestone, CM4 9DU	
CIfA	2014a	Standard and guidance for archaeological field evaluation	
CIfA	2014b	Standard and guidance for the collection, documentation,	

		conservation and research of archaeological materials
DCLG	2012	National Planning Policy Framework. Dept of Communities and
		Local Government.
EAA 14	2003	Standards for field archaeology in the East of England, East
		Anglian Archaeology, Occasional Papers, 14. Ed. D Gurney
EAA 24	2011	Research and archaeology revisited: A revised framework for the
		East of England, East Anglian Archaeology Occasional Papers
		24, by Maria Medlycott
ECCPS	2015	Brief for Archaeological trial trenching and excavation at the rear
20010	2010	of 23 High Street, Ingatestone
		0 / 0
English	2006	Management of Research Projects in the Historic Environment
Heritage		(English Heritage)
Medlevcott, M	1999	Historic Town Assessment: Ingatestone English Heritage
weakeyeett, w	1000	ristorie rown nasessment. Ingatestorie English hentage

9 Abbreviations and glossary

CAT Colche	ster Archaeological Trust
ClfA Charter	red Institute for Archaeologists
context specific	c location of finds on an archaeological site
ECCPS Essex	County Council Place Services
EHER Essex	Historic Environment Record
feature (F) an iden	tifiable thing like a pit, a wall, a drain: can contain 'contexts'
layer (L) distinct	or distinguishable deposit of soil
medieval period	from AD 1066 to Henry VIII
modern period	from <i>c</i> AD 1800 to the present
natural geologi	ical deposit undisturbed by human activity
post-medieval from H	enry VIII to <i>c</i> AD 1800
WSI Written	Scheme of Investigation

10 Contents of archive

Finds: one small bag **Paper and digital record** One A4 document wallet containing: The report (CAT Report 886) ECC Evaluation Brief, CAT Written Scheme of Investigation Original site record (Feature and layer sheets, Finds record, plans) Site digital photos and log, Architectural plans, Attendance register, Risk assessment

11 Archive deposition

The paper and digital archive is currently held by the Colchester Archaeological Trust at Roman Circus House, Roman Circus Walk, Colchester, Essex, CO2 7GZ, but will be permanently deposited with Chelmsford Museum under accession code CHMRE: 2015.192.

© Colchester Archaeological Trust 2015

Paul Hutley, 23IGSLTD Nathan Preston, Ian Abrams Architect Ltd Helen Saunders, Essex County Council EHER



Colchester Archaeological Trust Roman Circus House Roman Circus Walk, Colchester, Essex CO2 7GZ

tel.: 07436 273 304 email: <u>archaeologists@catuk.org</u>

Checked by: Howard Brooks Date: 11.11.2015

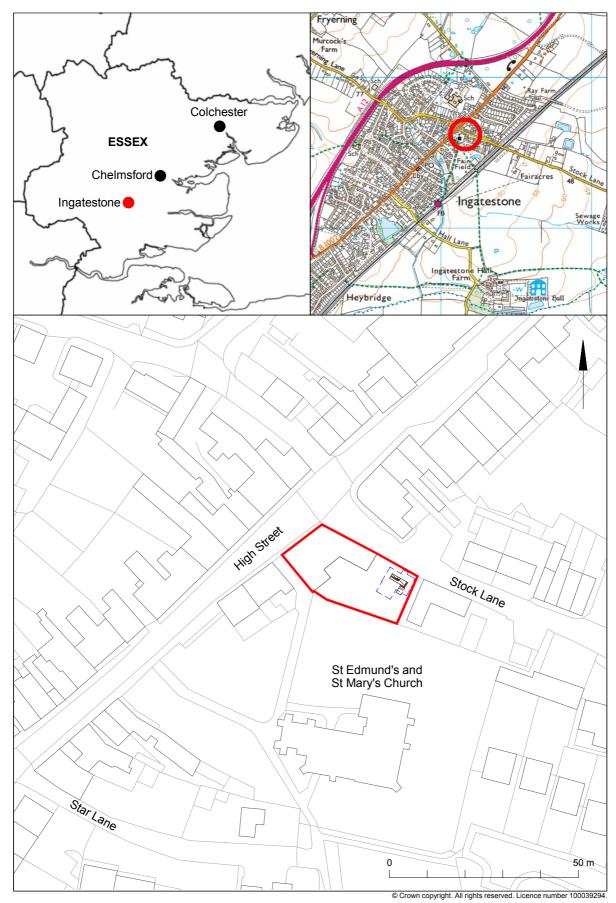


Fig 1 Site location showing trench position in relation to proposed development.

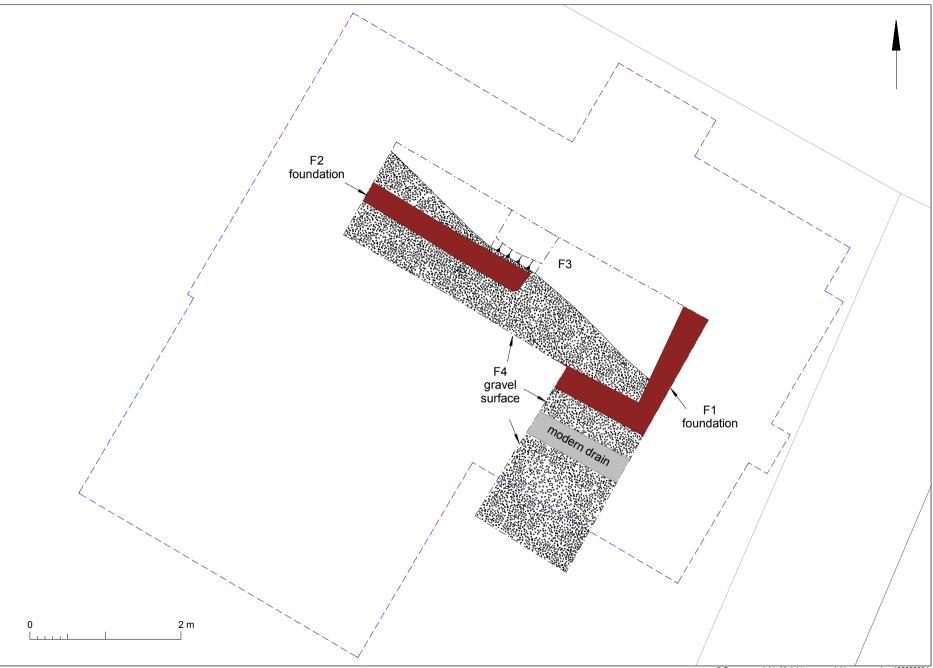


Fig 2 Results in relation to proposed development.

© Crown copyright. All rights reserved. Licence number 100039294.

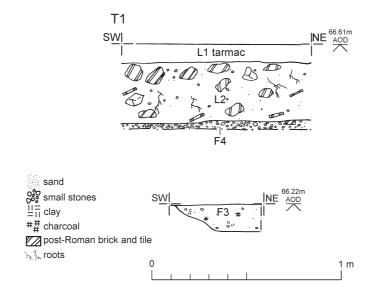


Fig 3 Sections.

Essex Historic Environment Record/ Essex Archaeology and History

Summary sheet

Address: 23 High Street, Ingatestone, Essex,				
CM4 9LD				
Parish: Brentwood	District: Ingatestone and Fryerning			
NGR: TQ 6512 9963 (c)	<i>Site code:</i> CAT project ref.: 15/10d ECC project code: INHS15 OASIS ref: colchest3-227941			
<i>Type of work:</i> Evaluation	<i>Site director/group:</i> Colchester Archaeological Trust			
<i>Date of work:</i> 6th November 2015	<i>Size of area investigated:</i> 1 L-shaped trench totalling 10m by 1.8m (18m2)			
<i>Location of curating museum:</i> Chelmsford museum accession code CHMRE: 2015.192	Funding source: Owner			
Further seasons anticipated? no	Related UAD/SMR number: EHER 5376 and 5377 EHER 26598			
Final report: CAT Report 886				
Periods represented: Post-medieval/Mo	odern			
Summary of fieldwork results: The site lies within the medieval settlement of Ingatestone and is close to the medieval Parish Church of St Edmund and St Mary. An archaeological trial-trenching evaluation carried out in advance of the construction of a new house to the rear of 23 High Street, Ingatestone, revealed four post-medieval/modern features consisting of two wall foundations, a gravel surface and a pit. They are likely to be part of an earlier building on the site that fronted onto Stock Lane.				
Previous summaries/reports: None				
CBC monitor: Helen Saunders				
Keywords: -	Significance: -			
<i>Author of summary:</i> Laura Pooley	Date of summary: November 2015			